PLANPHX SUMMIT

- Thank you all for being here!
- Excited to talk to you about the General Plan and Youth Engagement.
- Please allow staff to complete their presentations and when it comes time for feedback and discussion, we want to provide an opportunity for everyone to share.
- Staff may limit comment to a few minutes per person.



PLANPHX SUMMIT

SCHEDULE OF EVENTS

- Welcome
- General Plan Update presentation + ASU Youth Engagement presentation
- Activity explanation
- Ice breaker Choose a side
- City building card game
- Passive activities Coloring table and Dotmocracy
- Closing reflection with Phoenix youth

SATURDAY DECEMBER 16, 2023

10 am to 12 pm

Burton Barr Central Library Pulliam Auditorium

1221 N. Central Avenue Phoenix, AZ 85004

Spanish translation available

PEAKERS



Tricia Gomes Deputy Director

Planning & Development Department



Acting Special Projects Administrator Planning & Development Department







https://forms.office.com/g/4fx018k0Qv



ASU Youth Engagement Project Alumni

ASU's youth engagement curriculum was designed around Phoenix's five core values to determine what the youth believe Phoenix should prioritize for the next 20 years. We created four activities to gauge what the neighborhoods have, what they are missing, and allowed the youth to build a city through a card game. Through this event, we will provide a brief overview of the activities and allow participants of all ages to play them all before closing with some thoughts from the youth. We hope to inform youth about city planning while also seeing cities through the eyes of the future.

PLANPHX SUMMIT

- Welcome!
- General Plan Update
- ASU Youth Engagement
 - Activities Overviews
 - Choose a Side
 - City Building Card Game
- Closing reflections with Phoenix Youth





Tricia Gomes Deputy Director Planning & Development Department



Joél Carrasco

Acting Special Projects Administrator
Planning & Development Department




Whitney Mayfield
ASU Youth Engagement Project Alumni



Lucas Jensen ASU Youth Engagement Project Alumni

Overview of the General Plan

- General Plan applies to all parts of the city.
- A strategic outline for growth, preservation, and infrastructure that leads to an intentional future.
- Conveys the stories of our community.






What and Why:

A Unified Policy Framework for the City

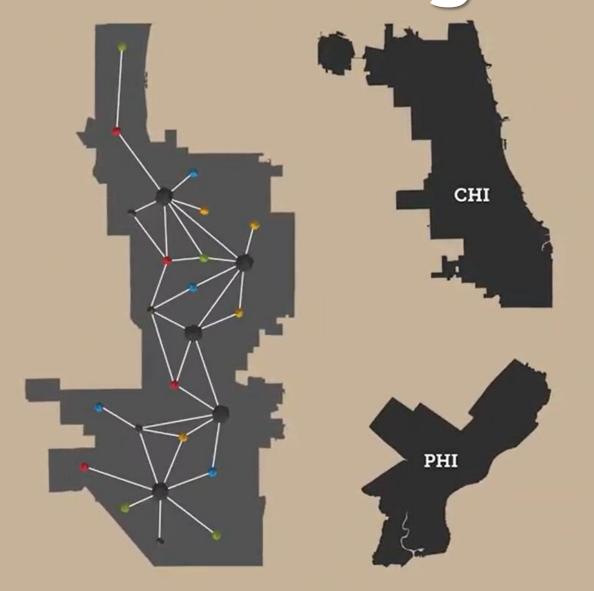
- Sets the conversations for policy directions.
- A living model to be reviewed and maintained.
- Invites all to participate and be involved.
- Measurable results and reporting are essential.



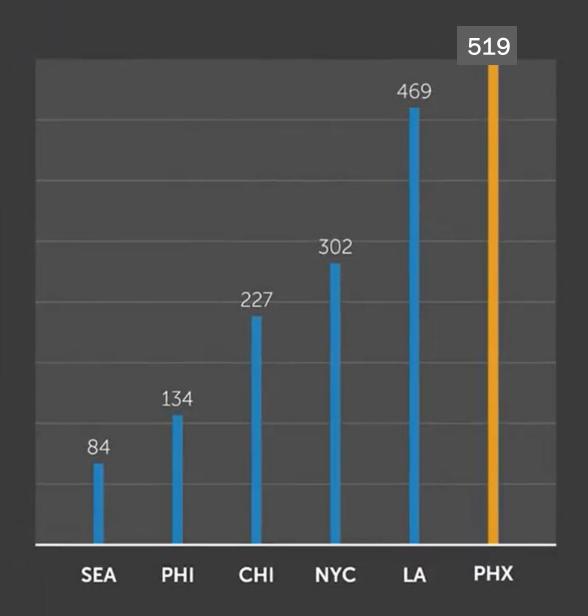






We are a big city

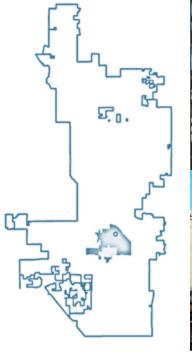


Land Area (mi²)






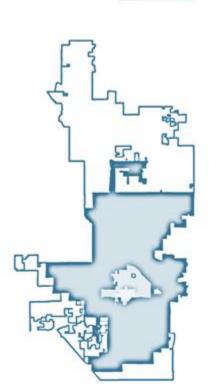












2015 General Plan







 Primary source of land use, growth, and preservation policies for the city

- Vision for a Connected City
- Approved by 76%
 of voters in 2015



Prosperity



Health



Environment

3 Community Benefits



Connect People & Places



Build The Sustainable Desert City



Strengthen Our Local Economy



Celebrate Our Diverse Communities & Neighborhoods



Create an Even More Vibrant Downtown

5 Core Values



Plans



Codes



Operations



Financing



Partnerships



Knowledge



I PlanPHX



7 Strategic tools







2015 General Plan: What we've done together

- Kept the conversation going with our community
- Kept the General Plan relevant as a living/evolving document


Plans: **Transportation 2050**




Plans:



Operations: Reimagine PHX



Partnerships:




Plans::

2050 Sustainability



Plans:

PHX Food Action Plan Historic Preservation Climate Action Plan TOD Policy Plans




Plans:

Housing PHX Plan



Plans:




Knowledge:


Arts/Culture Inventory



Plans: **Road Safety Action Plan**























PART I

PLANNING A GREAT CITY

Connecting our priorities to an evolved framework for growth.

ENGAGEMENT

Youth engagement

is an essential

component of the

city of Phoenix's

During the Spring 2023 semester, graduate students enrolled in the Planning Workshop in the Masters in Urban and Environmental Planning (MUEP) program at ASU's School of Geographical Sciences & Urban Planning Phoenix (AZ) to address a real- the City of Phoenix Planning

world planning project. The class satisfies the SGSUP's requirement that second year MUEP students complete a culminating project where students are immersed in

an integrative academic and professional planning experience with a client. Youth voices are often planning, yet these are the individuals who both live and will inherit these cities. Youth engagement is an essential component of the city of Phoenix's public outreach plan for informing its vision for the future. The City of Phoenix partnered with graduate students from ASU's MUEP program to both engage with and document young residents' preferences for the future of the city. Ten schools were chosen by the City of Phoenix Mayor and City Council to participate in this youth engagement effort. By implementing the workshops in these schools and

carefully analyzing the data,

major concerns and hopes of elementary and junior high students for use in guiding the vision and goals of the updated General Plan. At the conclusion of this work ASU MUEP students provided the City of Phoenix with the summary report and (SGSUP) worked with the city of presented their results to both

> Department and Phoenix City Council Chapter 1 provides a brief introduction to the City of Phoenix, as well: as additional vision for the future, information about ASU's Planning workshop. Also,

presented within this chapter are the primary goals of this project.

overlooked in long-range urban. The following pages present the scope and recommendations from this effort, for more information see Appendix X













Putting It All Together

A common thread through all the activities is that students in Phoenix envision a city with vibrant, healthy and happy neighborhoods that have indoor and outdoor activities for youth. The two highest scoring categories in the Dotmocracy activity were 'more nature' and 'indoor entertainment; reflecting the students' desire for activities that appeal to them near their homes Similarly, during Choose a Side, the students tailed positively about open. space, 'community' and 'things to do, seffecting what they like about their neighborhoods and Phoenix. These analyses indicate that the students like community gathering places. fun events and things to do outside of their hornes, but they also perceive a general lack of these developments in their vicinity.

During the guided creation: of policies and developments in the City

Building Card Game. places to gather the students with friends and stay desize for healthy, happy occupied outside of communities home or school"

was evident. About 40% of students chose healthy b active communities' or Tively downtown' as the guiding policy that they think Phoenix should follow. An additional 4% wrote their own framework policy of a 'fun & entertaining city'. While 'lively downtown' was a popular

PlanPHX 3025

framework chosen in the game, most students do not go Downtown, so it would be more broken," and "JCars gol very accurate to say that students want a 'lively neighborhood'. One student explained that they chose Tively downtown' because when I am done with school, I don't have anything to do and I just need more fun. The highest coded theme for

reasoning behind choosing

a certain framework policy was a positive environment. and residential autisfaction.

Students need safe places to gather with friends and stay occupied outside of home or school, During the Choose a Side activity, the students expressed negative perceptions of Phoenix, with many comments relating to 'safety' concerns such as 'IWanti less

trash on the sidewalk," "No street lights," "Sidewalks are fast, feel unsafe walking around neighborhood." These issues can hinder the potential of activity nodes, if students do not feel safe getting to or being at those locations

2025 General Plan Update

Young people in Phoenix are aware of the quality of life they and their neighbors experience. even if they are not familiar "Students need safe indicating a desire with the urban planning for fun, happiness decisions that affect how they engage with their community. They have a clear idea of the life they want to lead, including having a variety of places to dome or enjoy entertainment creating spaces for people to connect, and ensuring that these activity nodes can be reached safely and conveniently, even by young students without cars.

> The vision of these young residents can be realized

through the goals and objectives of the 2025 General Plan update, particularly within the Core Values of Connect People & Places, Strengthen Our Local Economy, and Celebrate Our Diverse Communities b Neighborhoods. Looking beyond Phoenix, it is widely recognized that the current state of the built environment contributes to the reduced mobility of youth, particularly with growing parental concerns regarding traffic, distance, and strangers (Cox, 2020). These recommendations aim to create more opportunities for youth to access developmental support through the built environment.

RECOMMENDATIONS

Connecting People and Places

1. Identify how the cores. centers and corndors discussed in the Phoenix General Plan 2015 relate to achools, promoting connection where needed and considering schools as a center where appropriate

- 2. Ensure existing parks have adequate funding to maintain a clean and safe environment.
- 5. Consider adopting guidelines for establishing parks designed for wouth. on vacant land within residential areas.
- 4. Evaluate connections between schools and libraries to identify where knowledge access can be increased for students.

Strengthening Our Local Economy

1. Facilitate the integration of local businesses into residential areas, especially those that can function as a hang-out space for local youth and/or encourage continued learning and exploration.

Celebrating Our Diverse Communities & Neighborhoods

- 1. Ensure that connectivity to transportation options. public spaces, and facilities includes facilities and services that can facilitate youth development.
- 2. Identify multiple centers of activity within each village so development and resources can be closer to residents, especially the youth.
- 3. In a car-centric city like Phoenix, those who don't own a personal vehicle or can't drive, such as those under 16, are limited inhow they can participate in their community. The 2025 General Plan update should consider the perspective and desires of the young people in Phoenix and focus on how to get public spaces and attractive development in places the youth can readily access.



Ohin a community if every rities are beard and takes count of every child many their childhood and each their full potential teir eights within their cities and communities' (UNICE).

PlanP91X 2025







Blueprint from our Past

A More Connected Phoenix

Part 1 Planning a Great City > Vision

VISION: A MORE CONNECTED PHOENIX

The Vision of 'A More Connected Phoenis' was derived from all the major themes and participants' ideas from major planning efforts, inflistives, and policies across the city; it is a concept that has been around Phoenis for some time and continues to stay relevant. The vision of 'A More Connected Phoenis' goes well beyond the physical infrastructure of the city. It is an ideal with deep roots in Phoenix's history and one that provides a simple, yet intriguing direction for the city to follow into the future.

A History of Connections: Shaping Our Future!

Ancient Canals When early Euro-American settlers arrived in Phoenix in the late 1860's, they observed the vestiges of a sophisticated intigation system for farming that included about 250 miles of disches leading out of the Salt River. This effective irrigation system was constructed by the Huhugam Indians and was used in the Valley for more than 1,000 years before the arrival of European and American explorers. Despite the obvious disadvantages of attempting to farm in the Sonoran Desert, early settlers could see the potential of the Salt River Valley - the terrain was flat, the soil rich with alluvial deposits, and the climate perfect for an extended growing season. Prominent among the early Euro-American settlers in the Valley was Jack Swilling, an adventurer and entrepreneur who had worked with imigation canals. He saw the genius of the ancient canals

and worked to re-dig them

Valley. The first permanent

canal was dug on the north

bank of the Salt Siver, about

8 miles northeast of present-

day Phoenix in 1558 and was

initially called "Switting's Ditch.

and eventually was named the

"Salt River Valley Carat." Canals

to re-establish farming in the

Valley, many utilizing the preexisting system. At the turn of the tweetieth century. Phoenix was an oasis with jush trees specuting tall along wide canal banks that crisscrossed Phoenix and its suburbs, in fact, Phoenix was once called - 'A city of gardens

Canals Today

Today Phoenix is home to more then 1,811 miles of canals, far more than even Venice, Italy with only 125 miles. Beyond delivering Phoenir's most precious. resource, water, throughout the city, the canals have the potential to be a catalyst for connection. There is no other city in the world with a resource so uniquely tied to its past that provides such possibilities for its Naure, Second. only to our street network, the thousands of miles of canal banks provide a tremendous







Connectivity Infrastructure:

A Blueprint from our Past

M 4,818 miles, Phoenix's

network of streets' ability to parect residents and visitors scross Phoenix and all of its reighborhoods, businesses, parks, and other destinations ereain a defining element of Phoenic's quality of Ers. Like many western cities, the street network was built on a grid. This grid system has arguebly had he prestest influence on how the city has taken shape over time. As Phoenix continues to grow outwards, its growth has extended the grid. This simple and efficient transportation layout allows residents and visitors allike to easily navigate the city. Phoenix's streets have been utilized by many different forms. of transportation throughout the

Early Streets

Streets were originally designated for horse-drawn carriages and pedestrians, but eventually severally major thoroughfares included streetcars. After World War II, the automobile became the most popular means of transportation, and the peographic size of Phoenix prew rapidly. The street network scaled up to a one-mile grid. reflecting the expansive nature of development at the time. In recent years, Phoerax's streets have once again expanded facilities for other modes of Irwesportation besides the automobile such as walking. biking, and high capacity transit to help increase mobility and





access for those v

Early Rall Nets Phoenia's introduct transportation carr named Moses Sher with the streetcar. company had dev Hollywoodland in

Many of Phoenia's historic reighburhoods were built during this time. The primary route ran along Washington Street connecting the original townsite. with the Territorial Capitol. Over time office voutes were added connecting additional

destinations the the State Fair

Grounds, the Phoenix Indian

Exctiske Park)

Streetcars

School, Arizona State Hospital.

run by electricity rather than be

to close the streetcar system

in 1948 after over 60 years of

In 2008, rull service returned to

Like the prior rail system, the

new system connected Phoenix

Dispersia in the form of light rail.

pulled by borner.

and Phoenix Park Inow known as



in 1925 Sherman sold the streetcar system to the City of Phoenia. The City continued to sperate the streetcars but also added buses to accommodate new routes for a growing population and expanding city boundaries. Over time costs increased and automobile use expanded, and in 1947 a fire destroyed several streetcars in 1947, which prompted the City

lorse drawn streetcars in front of the old City Hall





improved accessibility to many of Phoenia's destinations. Since its inception, the light rail has expanded north and south from its original route. Phoenix's 23st. century fight rail has expanded transit services making new connectors, spurring new Phoenix's Transit Future development and growth opportunities. The Capitol Extension, which runs from Central Avenue and Washington Street to the State Capitol, is with other nearby manicipalities. an important extension of the has prompted development, and

system, connecting city and county government offices in the downtown core of Phoena with state government offices. along the Capitol Mall. This route will serve several historic and established residential and commercial areas again just like they were in the past. In the near future, the system will be expanding west to connect with the State Capitol and Desert Sky



Phoenix Mountain

Preserve System Phoenix sew significant growth during the decades following World War II, and the desire to preserve and incorporate the beautiful desert setting was a priority for Phoenicians. As a result, in 1972 the City Council extablished the Physicis Mountain Preserve system; which at the time included North Mountain. Show Butte and Dreamy Draw totaling 7,500 acres.

Today, Phoenia's mountain and desert preserves total more: than 35,000 scres and include: 200 plus miles of trails. Phoenix residents have continually demonstrated a commitment to preserving and expanding the city's open space retwork.

In 2006, 83 percent of voters. renewed the Phoenix Farks and Preserve Initiative for 30 more years. The initiative nets aside one cent of sales by the every 510 of purchases to improve and renovate existing parks, and to expand and improve the city's. desert preserve system.

Given the historical contest

South Mountain Park

and Preserve

that connections have had in shaping what Proenia is today It is a matural fit for the plan's Vision. Building upon systems the city already has to make them more extensive, efficient, arid accessible will help Phoenix onnext residents and visions to the wonderful assets that the city has to offer in greater ways than over Contractions will be the transforming catalyst for Phoenia's future










PRESERVE SHAPE BUILD



PART II

BLUEPRINT FOR A MORE CONNECTED PHOENIX

Achieving the vision of a connected oasis will require Phoenix to employ a strategic approach when planning for growth, infrastructure and land use. By using the five core values this new strategy begins to take shape.



Blueprint from today:

A More Connected Phoenix

VILLAGE CORES

PRIMARY & SECONDARY

The Village Cores have always been the certral focus for each village. The cores should contain a mix of uses including office, retail, public, governmental, and residential. The variety of uses are determined by the unagreness of each village and the character of each village. The cores often curtain the most intense land uses and generally the tallest scale of buildings. The concentration of intensity and scalel create vibrancy that is unique to each village.

Primary Cores

Primary meet are characterized by a development pattern. which maximizes buildable area and minimizes use of land for parking. Buildings are positioned in a way that provided definition to public streets, pedestrian accessways. and public places or urban open spaces. The compact and connected nature of this development pattern. creates a strong emphasis on providing more pedestrian amenities. Cores also serve as the focus for the development of multi-modal transportation. systems to support a larger concentration of employment and housing opportunities.

Secondary Cores

Secondary cores often provide services to areas that are more suburban in character. Development patterns consist of more freestanding buildings with larger setbacks. Pedestrian amenities are encouraged but. are may be more dispersed. Public transportation seems all assidents and their daily needs. The secondary cores also have a mix of land uses, however in some instances a particular land use type may predominate. e.g., retail or office.



EMPLOYMENT

CENTERS/CORRIDORS

Phoenix is a booming and 2021, employmen after industries aroun manufacturing, and m

Outding Invesme

Planning within and ad Phoenix's employmen and comidors is a cettic addressing the Five Co of the General Plan. Or ways we can become a connected city is by mi that existing employee centers and comdors continue to theire. A vipetwork of employme centers and corridors a additional investmen city strongthening the economy and allows re to be closer to simpley opportunities. The close possilizate cap he to that the better positioned th to addressing chalfengs to commute times, con and air quality. Ensure mustained growth of th and comdon will regu a servewed committee collaborate with emple the community on the sone, coming and indeas decisions needed to so of the General Plan our approach to incorpora city's employment our comdoes into the large framewarsk for Cores. and Corridors. This wi some of the necessary analysis and policies to appropriate izventme and around employee and comdors.

Part II. Blumpeton ton a more Commented Phonesis

PHOENIX URBAN VILLAGE MODEL

The purpose of the model was to provide a physical place for Phoenia residents that promotes a strong sense of community, promotes a healthy and viable economy, promotes the efficient provision of high quality solan services, and protects the quality of life in established neighborhoods. This model provided the basis for updating the Phoenix General Plan

Village Model History

The Urban Village Model sa a refinement of the Phoenix Urban Village Concept. This concept was originally identified as the urban form for Phoenix by a citizen committee that worked from 1974 to 1979. This work regulted in the adoption by the City Council of the Phoenix Concept Plan 2000. This Plan defined the Urban Village Concept and was used as the basis for developing. the General Plan adopted by City Council in 1985. The Plan initially established nine villages and the urban form for Phienix

The Plan size established Urban Village Planning Committees, charged with providing advice to the City Council on planning related issues in each village. In 1989 and 1990, the City sponsored the Futures Forum, a series of meetings which provided an opportunity for the community to discuss and articulate a staton for Phoenix's between Some of these discussions forqueed on Phoenia's enigting urban form and the strengths and weaknesses of the Urban. Village Concept. In 1991, as part of an update of the General Plan, the City used the results

of these discussions as a basis to refine the existing Urban. Village Concept into a new unban form model for Phoenia From 1995 through 1994, the City worked with the Village Planning Committees and other citizens to refine and finalize these concepts into a new Urban Village Model still in to identifying a ratio for each place today.

Principles from the Past The Urban Village Model was

based on five principles that been built upon for decades and continue to influence the meet iteration of planning for a more connected Phoenia.

Principle 1. Balancing housing and jobs

The idea of living, working and playing in the same village to a basic tennesple of the Model. This principle focuses on creating a serue of community by providing living. employment, and recreational opportunities in close proximity to village residents. Residents of Phoenix, and the entire metropolitan region, have many choices as to where they will lire, work, and play. Factors include a variety of land uses such as the transportation system, disparities in educational system quality. ongoing changes in provision.

of retailing services, a range of job opportunities available. and a variety of libraryles, are examples of what impacts where people live, work. and play Although it may be difficult to achieve a standard citywide ratio for each village. consideration should be given.

This should be lissed on the foreg term economic development goals of the community, the unique characteristics of each village. and the opportunities for future employment and population growth for each. Thus the appropriate ratio of jobs to population will be determined for each village. This will result in a range of ratios based on the historic development patterns of each individual village.

Principle 2. Concentrating

intensity in village cores The core is considered the central focus for each village from both a physical and social standpoint. To become that focus, the core should that will create a reason for village residents to come to and congregate in the core. Because the core is the central focus for

A PURPOSEFUL AND INTENTIONAL, **URBAN VILLAGE MODEL**











Blueprint from today:

Fig. 11 Management And A service Discovering Physical St.

take shape as a bhasprint like no other.

introduction.

with muserowski, rivers and

A More Connected Phoenix


Part II. Physician for a more Contracted Physics.

LAND USE AND DESIGN

PLANNING PRINCIPLES

The 2015 General Plan Update introduced a series of Land Use and Design Principles which have continued to provide guidance on how development should take shape when addressing unique and site contest specific topics. They continue to be used to evaluate development proposals when reviewing consistency and compliance with Vikage and City-wide Policies. Goals and Values.

Part IV of the General Plan outlines an approach to incorporate the city's employment centers and corridors into the larger planning framework for Cores, Centers, and Corridors. This will provide some of the necessary planning analysis and policies to support revisiting all Land Use and Design Principles together to refine and update in alignment with other actions outlined in Part IV. The following pages being to articulate some of the leading Land Use and Design Principles for consideration and continued dialogue with the community to refine these important components of the General Plan Framework together.



Land Use and Design Implementation

nenmum of 25 percent ade on portions of their es, typically along adjacent. corporated where appropriate, the come variations depending in the type of land use and

The following Top Ten Land Use commonly used from the General and Connect People and Places (provides a critical foundation for s Principles' in alignment with the the General Plan 2025 Update has CORES, CENTERS, AND CO

we coordinate land use and Photonia's Scinorian should action; . Introduction planning or a Inormatrategic was

Actuming the vision of a more connected Phoenix requires a merger of planning policy from the past with more recent locused and strategic approaches of today. When planning for growth,

preservation, and infrastructure; land use and transportation have become more intrinsically related than ever before. By using the five core values, building upon our past and present strengths, and being conscientious of long-term apportunities and challenges, a new strategic framework begins to

weaturn have offered a savague and partiemagies landerages in which . Our Removind Strategy Radepointment and new growth ter build a city. This lateletape to be guided near supportive and the city's transportation infradeuties. So priving near network help to deline Phaenia's public rearrait, parks, made and communities, each with their strops. Phoenix can become easy character, history graf.

extraditury winter weather. Department will be the many parts, neighborhoods, and other their daily Swee, While Phoerica is changing and growing, these done to expend by Discoving and atmosphered. This does not



have been removed.

etern remains and have

en to be both resilient and

pena steveloped during go of the automobits and

coape where uses were

aired places in our city. Much

tian Joning which produced

sated from one another and

15 VILLAGES ONE CITY

CHARACTER PLANS

continue to grow and develop, impresenting this risken and strategy across the TSP square rules of the city trium to done to a way that allows each of the city's diverse communities and beighboth with to recogn that their unique exerts and chaffenges are addressed and their individual character to

Promis's 15 orbin ollages have provided a planning model that has writinged the diversity of the city's resplications and guiled proofs and development for the light possal decades. To convert the 20th Central Plan hamework for growth and development with the village planning model, Village planners. and the ellips placeing committee; developed Village Chalaster Plans, The Chalaster Plans colorings the proper exacts of each ellipse and highlight policies and principles from the General Plan in additions. For Character Plans have the following components

Each Claracter Manustation with a description of the village and highlights a unique on of facts and figures. have the cire of the village of aguse wider, to the number of households.

The Character Plans obsesses the character and assets for the oliopic binough a series of photos and maps. Wage Flaming Committee members rook a looking role in oleratying income that entirelied the offspor's character and that they see as the offspor's source.

Each village has had its fair share of past planning efforts. The Character Plans compine an overview and tinks to the adopted plans and covery cases that have helped the village halls shape.

The Character Flan contines Land Use and Design Perception From the Cannes Han that each Village Remark Committee Stated to be completed with their equiting and depicted Department Department (and the and Dissign Principles will some as important policy quidance when realizating planning related.

The Hilliago Photoing Committees, soring bendles it how the General Plan Statute pricess, and their open pregnature, stantified great where the ollapshus apportunites for proutit and erannements. These areas may some as a financiation for future planning affords.

The Character Than conclusion with a list of goals developed by the ollaps planning committee. The from aligned the pople are with the observed humawork of the Canacial Plan.

Note: Links for each of the Character Plans can be found on the hollowing cage.



arterial obsects. This has led to east of nodes shaped on the an equipment where residents Boar loss Even in Phosonia, a culture robor to geographics by their ed rearder of these places cross-streets rether than by a in tenday such as Boowyelt the Grand Avenue Arts. it, and portions of the The Transit Oriented Development marks file-solution-based to Strategic Policy Frantaiwork a few While the street; or amproved a new paradigm for

when growth in Phoenic This plan defined a series. Place Types' for the A2 station areas along the detowing light rall system.


these Place Types will become the central nodes from which a revely nerverted and rentrigorated community will are:



A UNIFIED POLICY

FRAMEWORK FOR THE ENTIRE CITY!

The PlanPHX Five Core Values and Subsection/Goals provide a purposeful and strategic alignment with a variety of City and community driven Policies, Plans, and Initiatives celebrating the city's committment to continuously improving, evolving, and addressing opportunities and challenges through a holistic and unified policy framework to become a more connected Phoenix! The following page articulates this policy alignment to the Five Core Values, whereas subsequent pages celebrate policy alignment under each respective "Subsection/Goals".





A More Connected Phoenix

INITIATIVES

ANS,

CITY-WIDE

Create a





People & Places



Strengthen Our Local Economy



Celebrate Our Diverse Communities & Neighborhoods



Build The Sustainable Desert City







Key Corndons Master Plan



Zero Waste



Active Transportation.





Phoenix



Electrification Action Plan



Sustainability



Water Resource



Strategies To Address Homelessness



Rio Reimagined



Action Plan/ Vision Zero





2025 Food

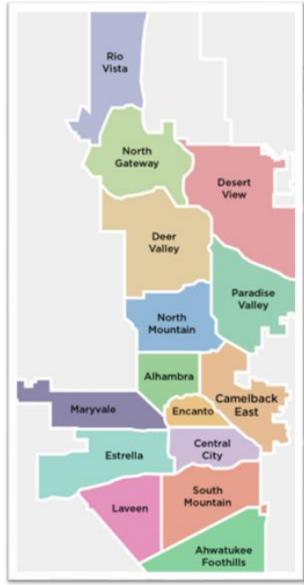




Action Plan *Sample for references only, for all city policy, plans and inititiatives visit phoenix.gov



RANT CORES, CENTERS, CORRIDORS













PLANPHX 2025 FRAMEWORK FOR THE FUTURE



A More Connected Phoenix

VISION:

What we want to be as a city...where we want to go.

1 Vision



Prosperity



Health and Well-Being



Environment

3 COMMUNITY BENEFITS:

The challenges we want to address and the strategic benefits we want to provide.

3 Community Benefits



Create a Network of Vibrant Cores, Centers, and Corridors



Connect People & Places



Strengthen Our Local Economy



Celebrate Our Diverse Communities & Neighborhoods



Build The Sustainable Desert City

5 CORE VALUES:

What we want to focus on to be the city we want to be? How we'll measure success along the way? How we see our city taking shape.

5 Core Values



Plans



Codes



Operations



Financing



Partnerships



Knowledge



I PlanPHX

7 STRATEGIC TOOLS

How we will make it all happen.







Create a Network of Vibrant Cores, Centers, and Corridors

- Downtown as the Core
- Transit Oriented Communities
- Arts, Culture & Entertainment
- Infill Development
- History & Local Businesses
- Evolving Communities
- Dynamic City
- Mix of Housing
- Surrounding Neighborhoods
- Opportunity Sites



Connect People and Places

- Rio Reimagined
- High Capacity Transit
- Active Transportation
- Road Safety
- Complete Streets
- Public Transit
- Parks
- Canals & Trails
- Access & Functional Needs Infrastructure
- Knowledge Infrastructure



Strengthen Our Local Economy

- Tech-Forward City
- Resilient & Integrated
 Communities
- Entrepreneurs & Emerging Enterprises
- Manufacturing & Industrial Development
- Highly Skilled Workforce
- Airports
- · Tourism Infrastructure
- Local & Small Business



Celebrate Our Diverse Communities & Neighborhoods

- Historic and Cultural Resources
- · Certainty & Character
- Safe Neighborhoods Police
- Safe Neighborhoods Fire
- Evolving Neighborhoods
- Welcoming Neighborhoods
- Encourage Housing Options
- Arts & Culture
- Open Space



Build the Sustainable Desert City

- Water Sensitive Planning
- Cool Corridors
- Community Shade
- · Desert Natural Landscapes
- Rivers, Washes, & Waterways
- Redeveloped Brownfields
- Green Building
- Healthy Food System
- · Energy Infrastructure
- Waste Infrastructure







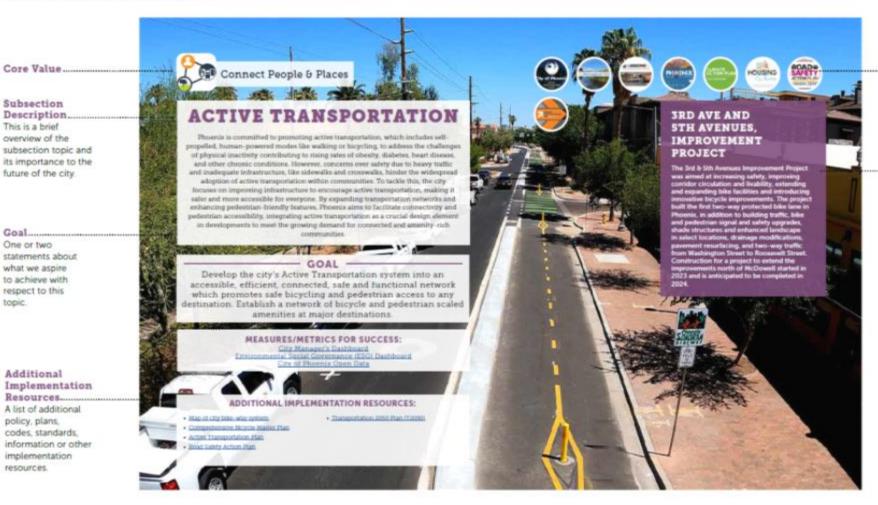






HOW TO USE THIS PLAN

The General Plan was designed to be a document that is easy for the reader to understand and use. Each of the Core Values' subsections is divided into the following six parts highlighted below



Policy Alignment Primary City Policies, Plans, and Initiatives aligned to the Subsection/goal.

Spotlight

The spotlights profile places in the city that are already helping to achieve the goal. They are meant to celebrate the many community assets that Phoenix already has in place and serve as examples that can be followed in other parts of the city.

Core Value.

Subsection

Description.

overview of the

future of the city.

Goal....

topic.

One or two

statements about

what we aspire

to achieve with

respect to this

Additional

Resources...

policy, plans,

A list of additional

codes, standards,

implementation resources.

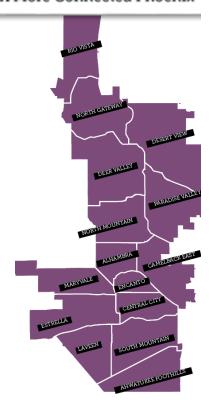
information or other

its importance to the

This is a brief



A More Connected Phoenix





PlanPHX ROAD SHOW GENERAL PLAN 2025 UPDATE SEDIES OF FILE NO. SERIES OF EVENTS

Come see the unveiling of the Draft General Plan 2025 Update!

Saturday October 14 10 a.m. - 12 p.m.

George Washington Carver Museum and Cultural e e e er

415 E. rant Street Phoer 35004



Com Nei loods ue: Histo -- Character

The ro istory, play in being a phoen cele rating and how preservation of our history is intrinsically related to growth of our communities and our city.

Thursday November 30 5:30 p.m. - 7:30 p.m.

Park Central Mall -Goldwater Building 3110 N al Ave Phoer c, AZ STE 14

Network Creat t Cores, of Vi Centers, corridors Transa ented **umities**

The rol Transit Communic play in in inec more c phoeni accomplishments and how transportation and land use are intrinsically related to growth of our communities and our city.

Tuesday December 5 5:30 p.m. - 7 p.m.

Cholla Library

10050 1 16 Pkwv enix. AZ 85051



Network Crea at Cores, Centers, corridors ue:

Transa ented ----ities

The ro Trans Communic play in nne more o phoeni accomplishments and how transportation and land use are intrinsically related to growth of our communities and our city.

Thursday December 7 5:30 p.m. - 7 p.m.

Travis L. Williams Family Service
Center

4732 S entral Ave, Phoeni



People Conn Rio I

The role and Ope plays in being a phoenix accompl and how restoring the Rio Salado, an iconic project of regional significance is intrinsically related

to growth of our

city.

communities and our

Thursday December 14 7:30 a.m. - 9 a.m.

Burton Barr Central Library Pulliam Auditor

1221 N entral Ave, Phoeni 5004



Stren ening I cal Economy core

Tech For City

The role technolo in being a more connect mix, celebrat accompl how advancements in technology are intrinsically related to growth of our communities and our city.

Thursday December 14 5:30 p.m. - 7 p.m.

Desert West Community Center 6501 V nia Ave. Phoerak, AZ 85035



munity Benef sperity, Health o wen-being, and nment

The ro lanning Equity being a more connected phoeni rating accom and how health & well-being, and environment are intrinsically related to growth of our communities and our city.

Saturday December 16 10 a.m. - 12 noon

Burton Barr Central Library - Pulliam Auditoriuum

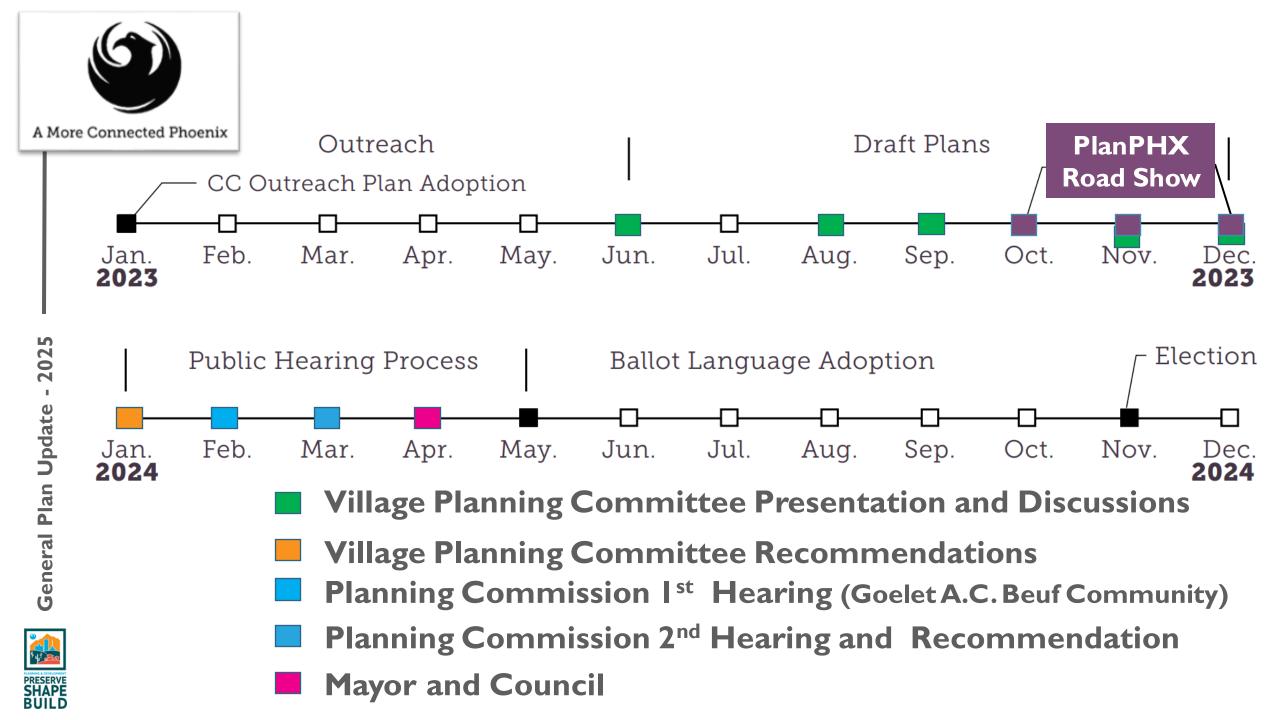
1221 N Central Ave, Phoenix, AZ 85004



Build the Sustainable Desert City Core Value: Youth Town Hall

The role that Youth and our Schools play in being a more connected phoenix, hearing from our youth on their priorities related to growth of our communities and our city.

*All Spanish/Espanol



Thank you! See the Draft General Plan:

phoenix.gov/pdd/generalplan2025


Tricia Gomes, Deputy Director, Planning Division

Email: tricia.gomes@phoenix.gov Phone: 602-262-4870

Joél Carrasco, Acting Special Projects Administrator Planning Division

Email: Joel.carrasco@phoenix.gov Phone: 602-262-6940





ASU Spring Capstone Project 2023



Photo: Inspiration Mountain — Council District 1



Photo: Madrid Neighborhood – Council District 5



Photo: Jack L. Kuban - Council District 7







Project Overview

Who are we?

- Graduate students from the Spring 2023 graduating class at ASU
- Tasked to create a youth engagement curriculum for the City of Phoenix General Plan Update.

What we did?

- Preliminary research on youth engagement.
- Identified best practices to create the engagement curriculum for this project.
- Activities were based on the City of Phoenix five Core Values.

Accomplishments

- Education and engagement with the youth
- Incorporated in PlanPHX General Plan







STRENGTHEN OUR LOCAL ECONOMY







CREATE AN EVEN MORE **VIBRANT DOWNTOWN**





The Activities

The City Building Card Game – An engaging card game that allowed the students to create their own city based on framework policies and developments.

- Through the game, we obtained data on what types of cities the youth want to live in.

Choose a Side – Facilitator led discussion with students with Yes, No and Neutral responses to questions on their communities.

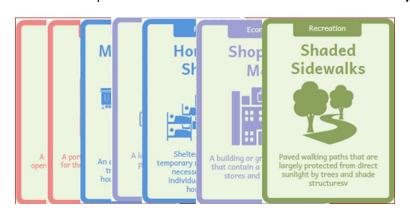
- We took inventory of what the students had, what is missing, and how the students felt about their community

Edit Your Community - Students identified their neighborhoods and responded to questions about them.

- Through their responses, we obtained responses from the students on what improvements they want in their community.

Dotmocracy - Students were instructed to place five stickers on a poster board indicating their priorities.

- The question on the board, 'What do you want to see more of in your community?"





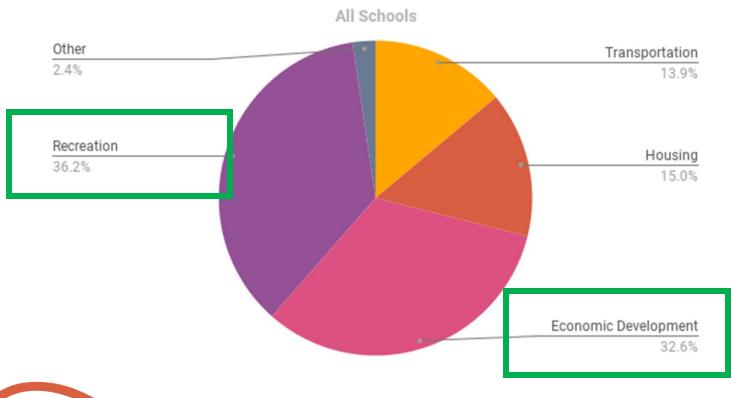
DEVELOPMENT

Results

 Students and youth want things to do and places to visit.

• Increased recreational options that do not require an adult to drive.

Chosen Developments by Type









Ready?



Lets Get Started!



Activity 1: Pick a Side

Today you will participate in an activity where you will be asked various yes or no questions and you will pick a side. The questions will relate to equity in city planning.

What is equity?

Equity can be measured by the resources people have access to such as food, transportation, clean air, income, and justice.

This game is meant to make everyone think about equity in their community.




Photo: Jack L. Kuban Elementary - Council District 7

Warm-up Question

Do you like playing sports?









Do you like the neighborhood you live in?


Do you like the home you live in?



Do you regularly use public transportation?



Are their sidewalks in your neighborhood?



Activity 2: City Building Card Game








Photo: Creighton Academy - Council District 8

Types of Cards:

Framework Policy Cards



There are 9 different policies.

These policies will be used to guide the city you want to build.

Development Cards



There are 40 different developments and 4 types of development cards. These cards explain what your city will look like.

Types of Cards: Development Cards

Housing



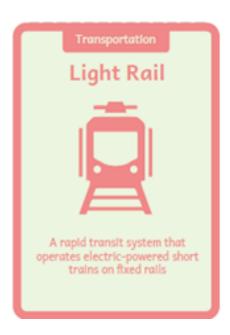
Where the people in your city will stay

Recreation



What the people in your city will do for fun

Transportation




How the people in your city will get around


Economy



Where the people in your city will work and shop

How to Play





Step 1:

Each player draws TWO (2) Framework Policy Cards

Choose one of the two cards you drew and discard the other

How to Play

Step 2:

Each player is dealt **SEVEN (7)**Development Cards

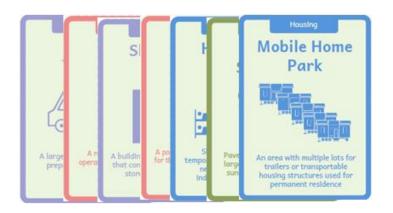
The rest of the deck is placed in the middle of the group

The first card on that deck is turned over to start the discard pile





How to Play







Draw Pile

Discard Pile

Step 3:

Each player may choose to draw from the top of the deck **OR** top of the discard pile

After drawing, the player MUST discard one of their development cards (it can be the same one that was just drawn or one of the cards the player already had)

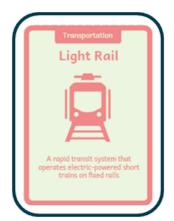
Use your Framework Policy to guide which cards to keep/discard

Game Rules

Players must always have **SEVEN** (7) Development Cards in their hand

Players can only have THREE (3) cards of the same development type in their hand Hint: Make sure you don't have more than three of the same color cards

You can have duplicate cards but no more than three from the same category













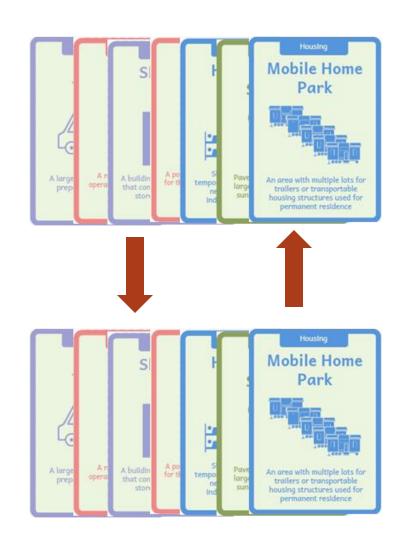


After the Game

Once the game is over, players may trade development cards with other players

This will be your last opportunity to finalize your city and trade for developments you didn't get a chance to draw

Hint: If you ended up with more than THREE (3) of the same color cards you can trade away one of them to another player for a different color card



Wrap-Up/Discussion Questions

1. What was your favorite activity today? Why?





2. Tell me one thing you learned about your community today?

3. What questions do you have for us?

