Welcome to the Virtual Neighborhood Meeting!

North Phoenix 3,500





North Gateway Village

Z-37-20-1 and GPA-NG-1-20-1



Agenda

- Introductions: Alan Stephenson
 - Subject Site: Alan Stephenson
- State Land Department: Mark Edelman,

Carolyn Oberholtzer

- Overview of Requests: Joshua Bednarek
 - Questions & Answers

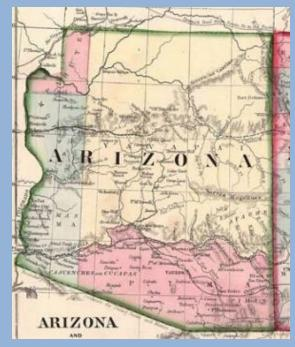
Subject Site: +/-3,500 acres




What is State Trust Land?

State Trust land is:

Land that was granted to Arizona by the federal government in preparation for Arizona's statehood.

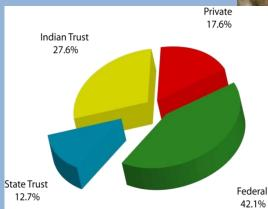




1912-13 Arizona Land Commission Survey Team

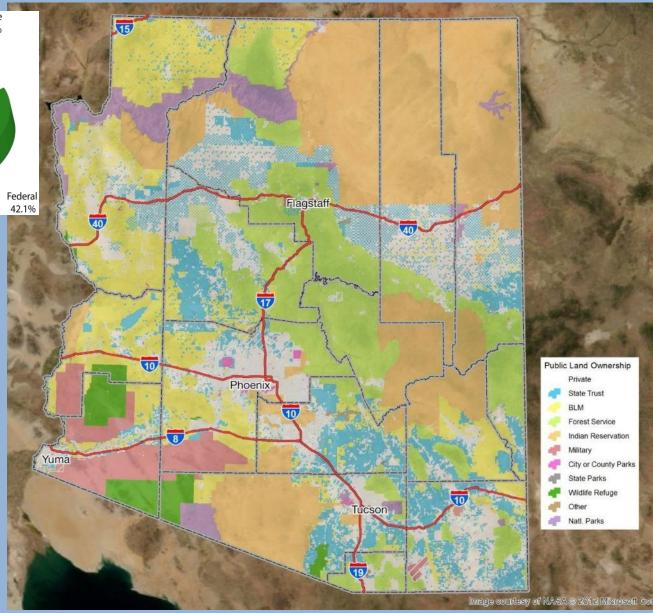


Arizona's State Trust Land



9.2 million acres:

- 12.7% of Arizona
- 1.6 x MaricopaCounty





State Trust land is not public land!

Because these lands are held in trust, they differ greatly from public lands such as BLM or regional parks like Lake Pleasant or White Tank Mountains.

State Trust land is more akin to private land.




Every Acre has a Beneficiary

State Trust land is held in trust and managed by the Arizona State Land Department for the sole purpose of generating revenues for Arizona's K-12 public schools...







...and 12 other institutional beneficiaries.














- Every dollar earned goes into the Trust
 - ASLD is a General Fund agency
 - Limited resources = partnership with private parties and local governments for land planning and entitlements.



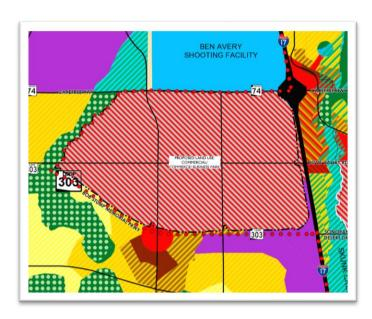
Request: 2 parts

GPA-NG-1-20-1

- Request to amend the General Plan Land Use Map
- Request to remove area from the Infrastructure Phasing Overlay

Z-37-20-1

 Request to rezone the area from S-1 to a Planned Unit Development to permit a mix of employment oriented uses.



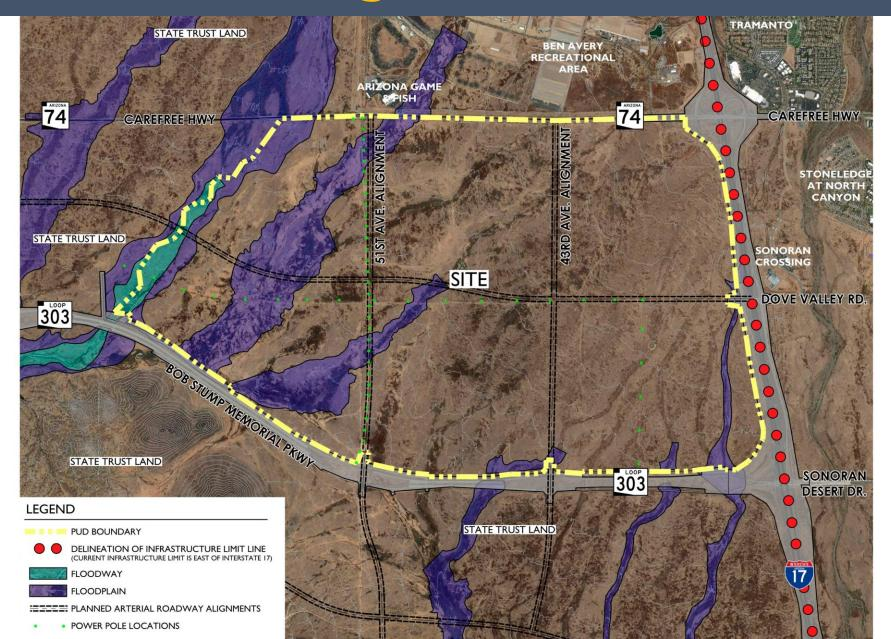


Why?

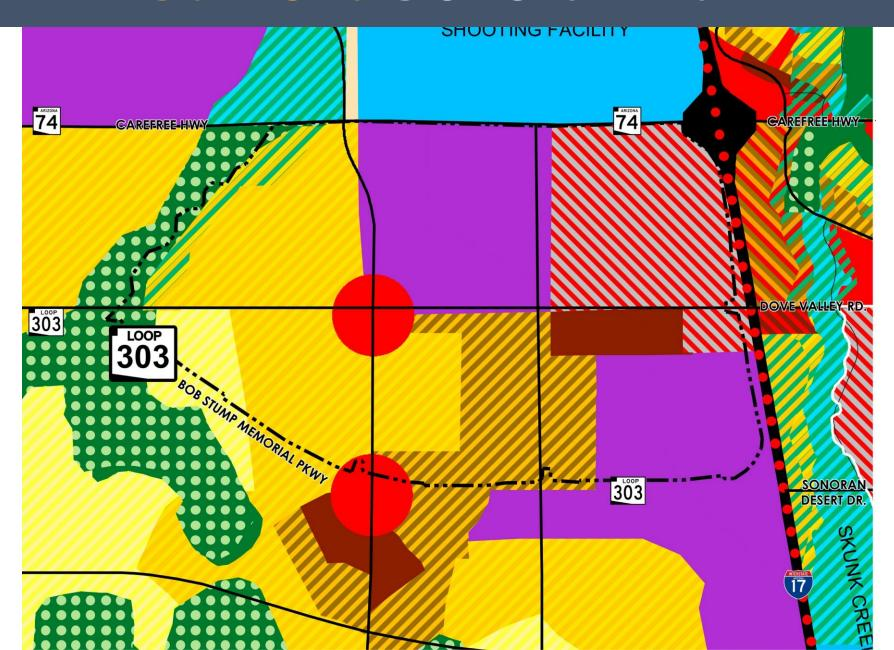
- GPA will reinforce longstanding vision to establish area as an employment hub.
- GPA and rezoning will better position the property for sale by the State Land Department.
- Rezoning will establish land use mix that maximizes property's strategic transportation investments.
- Rezoning sets the property up for future private investment.



Existing Conditions



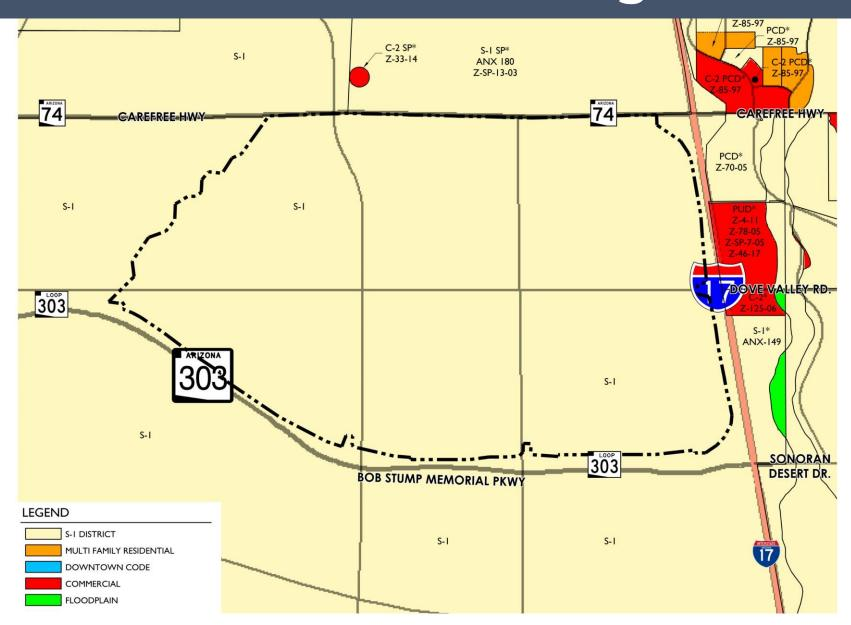
Current General Plan



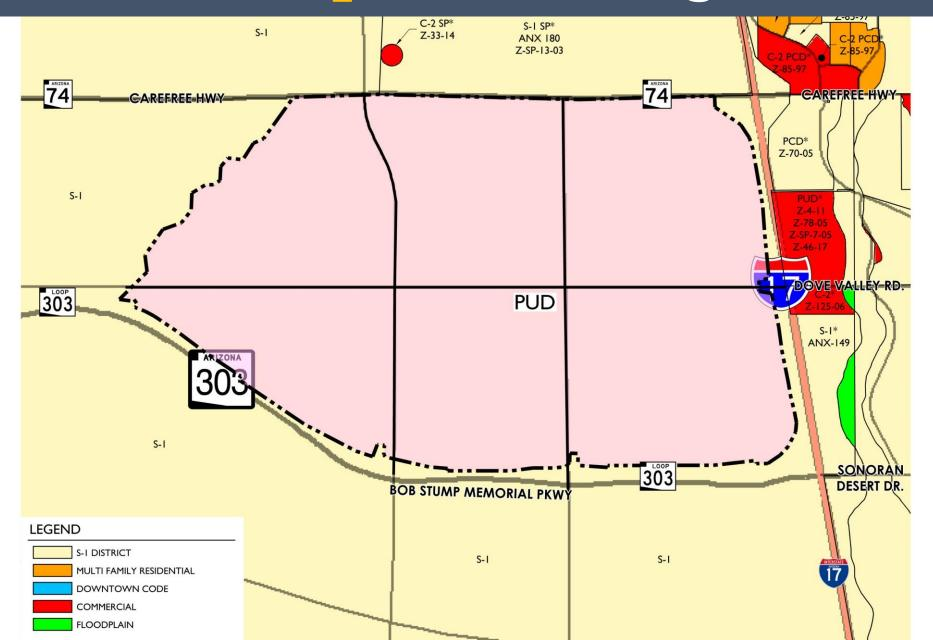
Proposed General Plan



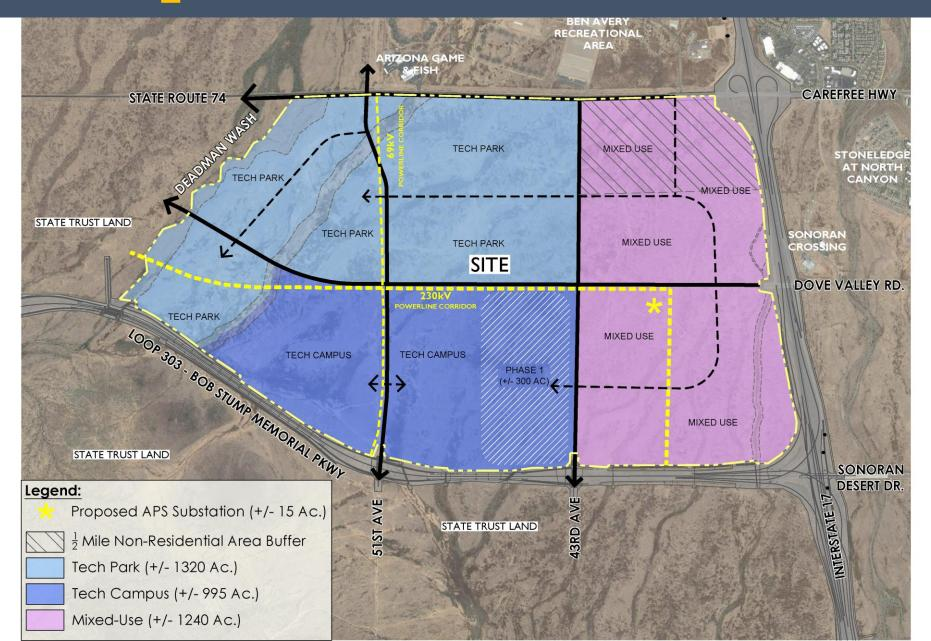
Current Zoning



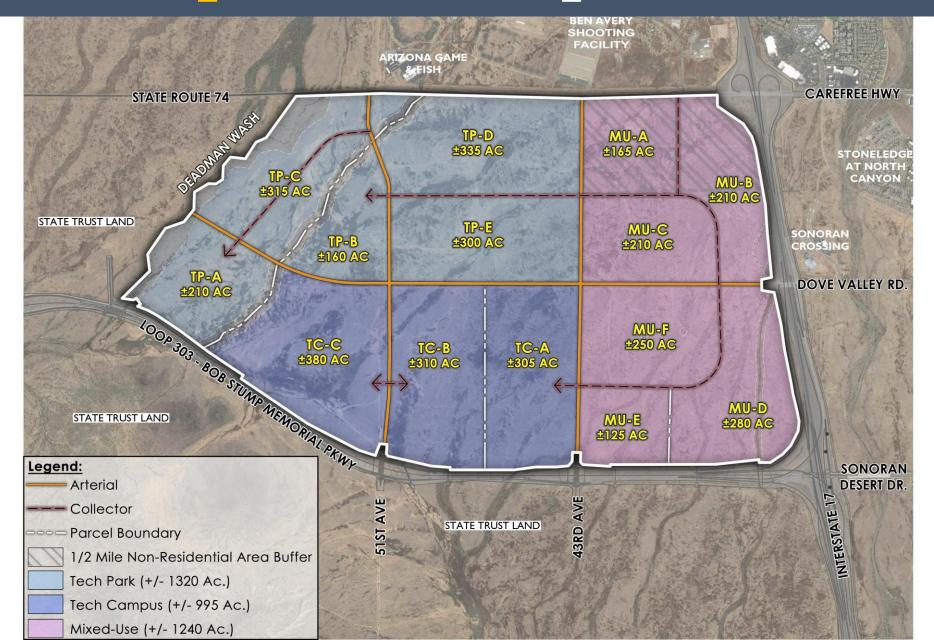
Proposed Zoning



Proposed Land Use Districts



Conceptual Development Areas



Schedule

August 3: Virtual Neighborhood Meeting

August 13: North Gateway VPC – Informational Presentation

September 10: North Gateway VPC - Request for Recommendation

October 1: Planning Commission

October 21: City Council

Thank You

Questions?

Joshua Bednarek

City of Phoenix Planning & Development Dept.

E: joshua.bednarek@phoenix.gov

P: 602-256-3555

Web: https://www.phoenix.gov/pdd/I-17-and-Carefree-

<u>Highway</u>