

Staff Report: Z-1-19-8 March 1, 2019

South Mountain Village Planning March

**Committee Meeting Date** 

March 12, 2019

Planning Commission Hearing Date April 4, 2019

**Request From:** R1-6 (3.57 acres)

**Request To:** CP/GCP (3.57 acres)

Proposed Use Distribution warehouse

**Location** Southwest corner of 32nd Street and Roeser

Road

Owner RABO Agrifinance, LLC

**Applicant/Representative** David E. Richert, Richert & Associates

Staff Recommendation Approval, subject to stipulations

General Plan Conformity						
General Plan Land Use Map Designation		Commerce/ Business Park				
Street Map Classification	32nd Street	Arterial	40-foot west half right- of-way			
	Roeser Road	Minor Collector	33-foot south half right- of-way			

CERTAINTY AND CHARACTER; DESIGN PRINCIPLE: Create new development or redevelopment that is sensitive to the scale and character of the surrounding neighborhoods and incorporates adequate development standards to prevent negative impact(s) on the residential properties.

As stipulated, the proposal is sensitive to the scale and character of the surrounding land uses, particularly the established residential neighborhood to the north. The proposal contains enhanced landscaping features to minimize impacts on the adjacent residences to the north. As stipulated, no vehicular traffic would be allowed to access the site from Roeser Road.

Staff Report: Z-1-19-8 March 1, 2019 Page 2 of 10

CONNECT PEOPLE AND PLACES; OPPORTUNITY SITES; LAND USE PRINCIPLE: Support reasonable levels of increased intensity, respectful of local conditions and surrounding neighborhoods.

The request from R1-6 zoning to CP/GCP zoning would allow for increased intensity that is consistent in scale and character with the zoning and General Plan Land Use designation in the area south of Roeser Road. As stipulated, the development would be mindful of the residential use north of Roeser Road by providing increased landscaping and no access to Roeser Road.

CELEBRATE OUR DIVERSE COMMUNITIES AND NEIGHBORHOODS; CLEAN NEIGHBORHOODS; LAND USE PRINCIPLE: Facilitate the acquisition of vacant, underutilized and blighted parcels for appropriate redevelopment, compatible with the adjacent neighborhood character and adopted area plans.

Approval of the request as stipulated, would support the development of an underutilized, currently vacant parcel. Rezoning to CP/GCP will provide opportunity for growth, development, and employment generating uses within the South Mountain Village.

# **Applicable Plans, Overlays, and Initiatives**

#### **Tree and Shade Master Plan**

The Tree and Shade Master Plan is a roadmap for creating a healthier, more livable and prosperous 21st Century desert city. The goal is to treat the urban forest as infrastructure to ensure that trees are an integral part of the city's planning and development process. See Background Item No. 6.

#### **Complete Street Guidelines**

The City's complete streets policy further advances its goal to create a more sustainable transportation system that is safe and accessible for everyone. Complete streets provide infrastructure that encourages active transportation such as walking, bicycling, transportation choices and increased connectivity. Through this policy, the primary focus of street design will no longer be solely on the speed and efficiency of automobile travel, but on the safety and comfort of all users. See Background Item No. 6.

#### Reimagine Phoenix

Reimagine Phoenix is the city's initiative to increase the city's waste diversion rate to 40 percent by 2020 and to better manage its solid waste resources. See Background Item No. 7.

Staff Report: Z-1-19-8 March 1, 2019 Page 3 of 10

Surrounding Land Uses/Zoning				
	Land Use	Zoning		
On Site	Vacant undeveloped land	R1-6		
North (across Roeser Road)	Single-family and multifamily residences	R-3		
South	Landscape maintenance company	R1-6		
East (across 32nd Street)	City of Phoenix Esteban Park	R1-6		
West	Warehouses	IND.PK.		

Commerce Park / General Commerce Park				
<u>Standards</u>	<u>Requirements</u>	Met or Not Met		
Building Setbacks				
Street (32nd Street)	30 feet	Met (37 feet)		
Street (Roeser Road)	30 feet	Met (102 feet)		
Side (West)	20 feet	Met (52 feet 6 inches)		
Rear (South)	20 feet	Met (138 feet and 4 inches)		
Landscaped Setbacks				
Street (32nd Street)	30 feet	Met (30 feet)		
Street (Roeser Road)	30 feet	Met (20 feet)		
Side (West)	0 feet	Met (0 feet)		
Rear (South)	5 feet	Met (5 feet)		
Lot Coverage	50%	Met (28%)		
Building Height				
32nd Street	18-foot maximum height is permitted within 30 feet of	Not Met * (30 feet) (See Background Item No. 4)		
Roeser Road	the perimeter lot line, then one-foot of additional height	Met		
West	is allowed for every three	Not Met * (30 feet)		
	feet of additional setback, up	(See Background Item No. 4)		
South	to 56 feet.	Met		
Parking	Unspecified Industrial Use: 1 space per 1,000 square feet 32,700 sq. ft. at 1 space/1000 sq. ft. = 32.7 spaces	Met (43 spaces)		
	Office Building Use (less than 50,000 square feet):			

Staff Report: Z-1-19-8

March 1, 2019 Page 4 of 10

1 space per 300 square feet	
floor area	
3,000 sq. ft. at 1 space/300	
sq. ft.= 10 space	
Total: 32.7 + 10= 42.7	
parking spaces	

<sup>\*</sup>Variance may be required.

## Background/Issues/Analysis

#### SUBJECT SITE

 This request is to rezone a 3.57-acre site, located at the southwest corner of 32nd Street and Roeser Road from R1-6 (Single-Family Residence District) to CP/GCP (Commerce Park/General Commerce Park District) to allow a distribution warehouse.

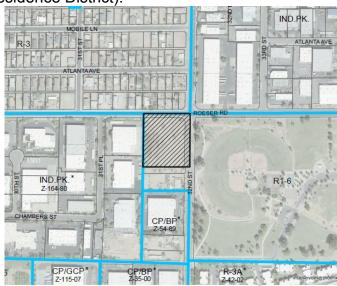
#### SURROUNDING USES AND ZONING

2. North of the subject site, across Roeser Road, are single-family and multifamily residences zoned R-3 (Multifamily Residence District).

South of the subject site is a landscape maintenance company zoned R1-6 (Single-Family Residence District). This land use is not permitted in the R1-6 zoning district. South of the landscape maintenance site are warehouses zoned CP/BP (Commerce Park/Business Park)

West of the subject site are multiple warehouses zoned IND. PK. (Industrial Park District).

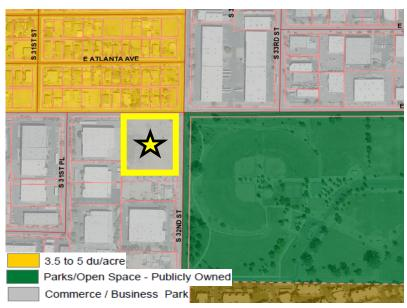
East of the subject site, across 32nd Street, is a City of Phoenix park, Esteban Park, zoned R1-6 (Single-Family Residence District).



Source: City of Phoenix Planning and Development Department

Staff Report: Z-1-19-8 March 1, 2019 Page 5 of 10

3. The subject site has a General Plan Land Use Map designation of Commerce/Business Park which is consistent with the request to rezone to CP/GCP (Commerce Park/ General Commerce Park).

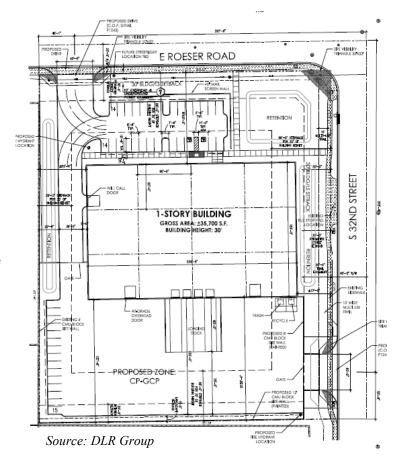


Source: City of Phoenix Planning and Development Department

## 4. Site Plan

The conceptual site plan proposes a single, 35,700square foot warehouse building that is one-story and thirty feet in height. The warehouse main entrance is proposed on Roeser Road where employee and customer parking will be located. Access is also provided on 32nd Street. The loading docks will be located at the south end of the building, facing away from the residential across Roeser Road.

The site plan, as proposed, will need variance approval for building setbacks in order to allow the proposed building height. The CP/GCP section of the zoning ordinance requires building height to be



32ND

a maximum of 18 feet within 30 feet of a perimeter property line. A three-foot additional setback must be provided to allow one additional foot of height, for up to 56 feet. The applicant is proposing a 37-foot building setback along 32nd Street and approximately a 53-foot building setback along the western property line; however, in order to allow a 30-foot tall building as proposed, the building setback must be a minimum of 66 feet from all property lines. Variances would need to be granted for both building setbacks. Please note that other formal actions may be required as well.

## 5. Roeser Road

Two entrances are being proposed, one with access to 32nd Street and the other to Roeser Road. Staff is recommending that no vehicular access be allowed to/from Roeser Road from the subject site and that a vehicular non-access easement be dedicated along the northern property line. Along the south side of Roeser Road, in the one-mile stretch from 32nd Street to 24th Street, no properties have vehicular access to Roeser Road. The only access on Roeser Road is from public streets. The larger area south of Roeser Road is made up of existing commerce park and industrial park developments, many of which have large trucks accessing the sites throughout the day. Limiting access will continue to limit the truck traffic on Roeser Road where existing residential uses are located. This is addressed in Stipulation Nos. 2 and 3.



Source: City of Phoenix Planning and Development Department

# 6. <u>Tree and Shade Master Plan and Complete Streets Guidelines</u>

Per the Tree and Shade Master Plan and Complete Streets Guidelines, staff is recommending that the landscape setbacks along 32nd Street and Roeser Road, include minimum 2-inch caliper shade trees planted a minimum of 20 feet on center, or equivalent groupings, placed adjacent to the sidewalk in order to ensure thermal comfort for pedestrians. Additionally, staff recommends a 300 square foot enhanced landscape feature at the northeast corner of the site. These are addressed in Stipulation Nos. 1 and 4.

Staff Report: Z-1-19-8 March 1, 2019 Page 7 of 10

## 7. Reimagine Phoenix

As part of the Reimagine Phoenix Initiative, the City of Phoenix is committed to increasing the waste diversion rate to 40 percent by 2020 and to better manage its solid waste resources. Section 716 of the Phoenix Zoning Ordinance establishes standards to encourage the provision of recycling containers for multifamily, commercial, industrial, and mixed-use developments meeting certain criteria. The provision of recycling containers was addressed and is depicted on the site plan date stamped January 4, 2019.

#### **COMMUNITY INPUT SUMMARY**

8. From the time the case was filed to the time the staff report was written, no correspondence from the public was received by staff.

#### INTERDEPARTMENTAL COMMENTS

- 9. The Water Services Departments commented that the property has existing water and sewer mains that can potentially serve the development.
- 10. The Floodplain Management division of the Public Works Department has indicated that the parcel is not located in a Special Flood Hazard Area (SFHA), but located in a Shaded Zone X, on panel 2220 L of the Flood Insurance Rate Maps (FIRM) dated February 10, 2017.
- 11. The Street Transportation Department commented on restricting vehicular access from Roeser Road as there are residential uses north of Roeser Road. Additionally, Street Transportation commented that all existing off-site street improvements be updated to address ADA guidelines These are addressed in Stipulation Nos. 2, 3, and 7.
- 12. The Fire Department does not anticipate any problems with this case. However, they noted that the site and/or buildings shall comply with the Phoenix Fire Code.
- 13. The Parks and Recreation Department requests the dedication of a 30-foot wide multi-use trail easement (MUTE) along the west side of 32nd Street and construction of a 10-foot wide multi-use trail (MUT) within the easement as indicated in section 429 of the City of Phoenix MAG Supplement. This is addressed in Stipulation No. 5.

Staff Report: Z-1-19-8 March 1, 2019 Page 8 of 10

- 14. The Aviation Department requires that the property owner record a Notice to Prospective Purchasers of Proximity to Airport in order to disclose the existence, and operational characteristics of City of Phoenix Sky Harbor International Airport (PHX) to future owners or tenants of the property. This is addressed in Stipulation No. 8.
- 15. The site is located in a larger area identified as being archaeologically sensitive. If further review by the City of Phoenix Archaeology Office determines the site and immediate area to be archaeologically sensitive, and if no previous archaeological projects have been conducted within this project area, it is recommended that archaeological Phase I data testing of this area be conducted. Phase II archaeological data recovery excavations may be necessary based upon the results of the testing. A qualified archaeologist must make this determination in consultation with the City of Phoenix Archaeologist. In the event archaeological materials are encountered during construction, all ground disturbing activities must cease within a 33-foot radius of the discovery and the City of Phoenix Archaeology Office must be notified immediately and allowed time to properly assess the materials. This is addressed in Stipulation Nos. 9 through 11.
- 16. The Public Transit Department requires retention of the bus stop pad along southbound 32nd Street and Roeser Road. The bus stop pad shall be compliant with the City of Phoenix Standard Detail P1260 with a minimum depth of 10 feet. The bus stop pad shall be spaced from the intersection of 32nd Street and Roeser according to the City of Phoenix Standard Detail 1258. This is addressed in Stipulation No. 6.

#### OTHER

17. Development and use of the site is subject to all applicable codes and ordinances. Zoning approval does not negate other ordinance requirements. Other formal actions such as, but not limited to, zoning adjustments and abandonments, may be required.

## **Findings**

- 1. The proposal is consistent with the General Plan Land Use Map designation of Commerce/Business Park.
- 2. The proposed commerce park development, as stipulated, is more appropriate and compatible with the surrounding land uses.
- 3. The proposed development is consistent with the scale and character of developments in the surrounding area.

Staff Report: Z-1-19-8 March 1, 2019 Page 9 of 10

## **Stipulations**

- 1. The developer shall provide a 300 square foot enhanced landscape feature at the northeast corner of the site, as approved by the Planning and Development Department.
- 2. No vehicular access shall be allowed to/from Roeser Road, as approved by the Planning and Development Department.
- 3. The developer shall dedicate a one foot Vehicular Non-Access Easement (VNAE) along the north perimeter of the site, as approved by the Planning and Development Department.
- 4. Required trees in the 32nd Street and Roeser Road landscape setbacks shall include minimum 2-inch caliper trees placed 20 feet on center or in equivalent groupings, and shall be placed adjacent to the sidewalk in order to provide thermal comfort for pedestrians, as approved by the Planning and Development Department.
- 5. The developer shall dedicate a 30-foot wide multi-use trail easement (MUTE) along the west side of 32nd Street and construct a minimum 10-foot wide multi-use trail (MUT) within the easement, in accordance with the MAG supplemental detail and as approved by the Parks and Recreation and Planning and Development Departments.
- 6. The developer shall retain the bus stop pad along southbound 32nd Street and Roeser Road. The bus stop pad shall be compliant with the City of Phoenix Standard Detail P1260 with a minimum depth of 10 feet and shall be spaced from the intersection of 32nd Street and Roeser according to the City of Phoenix Standard Detail 1258, as approved by the Planning and Development Department.
- 7. The developer shall construct all streets within and adjacent to the development with paving, curb, gutter, sidewalk, curb ramps, streetlights, median islands, landscaping and other incidentals, as per plans approved by the Planning and Development Department. All improvements shall comply with all ADA accessibility standards.
- 8. The developer shall record a Notice to Prospective Purchasers of Proximity to Airport in order to disclose the existence and operational characteristics of Phoenix Sky Harbor International Airport (PHX) to future owners or tenants of the property.
- 9. If determined necessary by the City of Phoenix Archaeology Office, the applicant shall conduct Phase I data testing and submit an archaeological

Staff Report: Z-1-19-8

March 1, 2019 Page 10 of 10

survey report of the development area for review and approval by the City Archaeologist prior to clearing and grubbing, landscape salvage, and/or grading approval.

- 10. The applicant shall conduct Phase II archaeological data recovery excavations if, upon review of the results from the Phase I data testing, the City Archaeologist, in consultation with a qualified archaeologist, determines such data recovery excavations are necessary.
- 11. In the event archaeological materials are encountered during construction, the developer shall immediately cease all ground-disturbing activities within a 33-foot radius of the discovery, notify the City Archaeologist, and allow time for the Archaeology Office to property assess the materials.

#### Writer

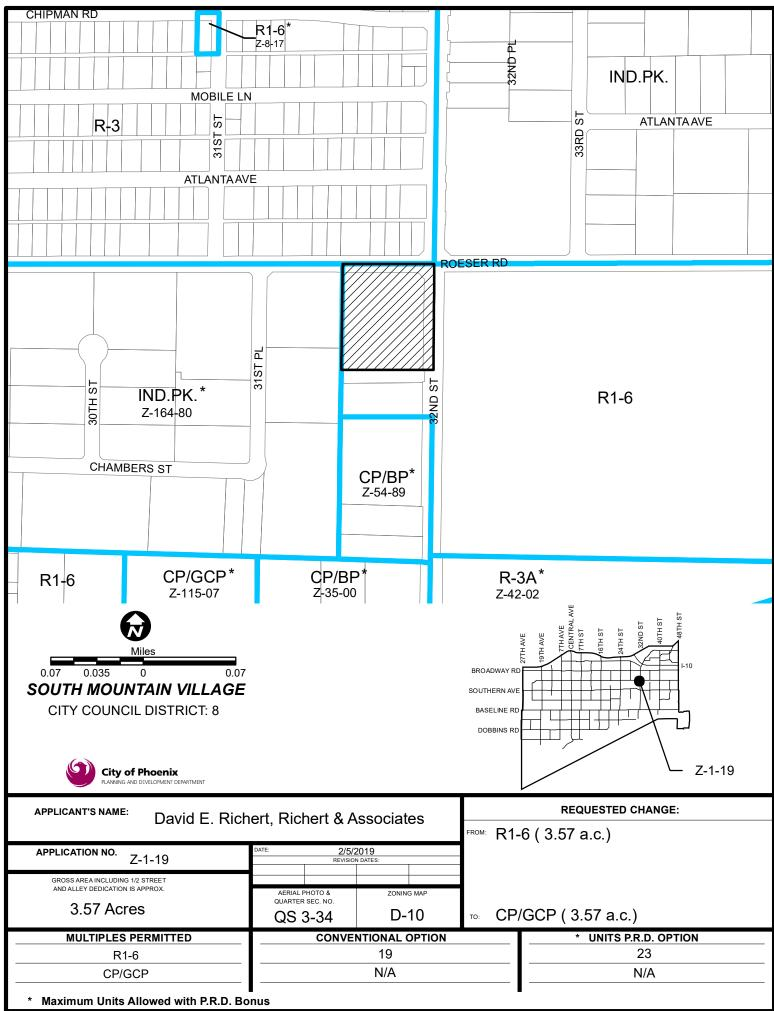
Elyse DiMartino March 1, 2019

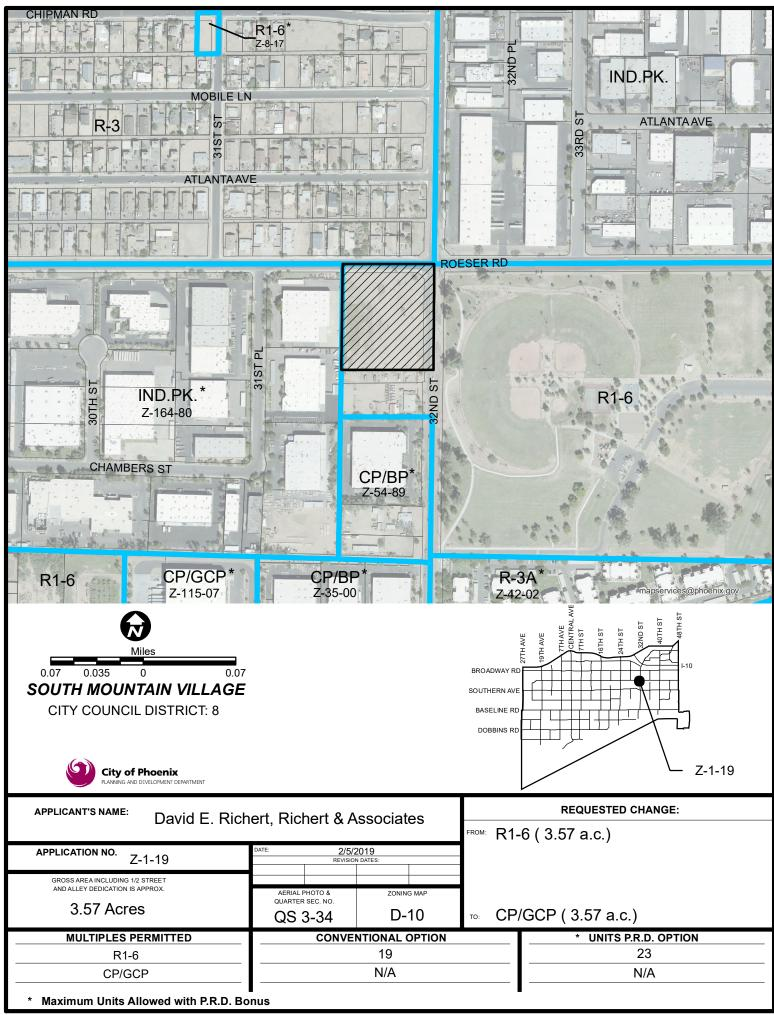
## **Team Leader**

Samantha Keating

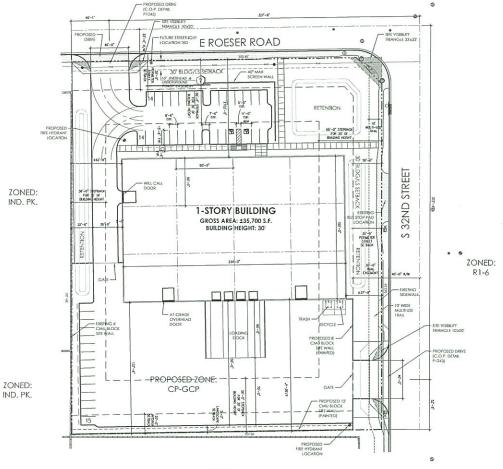
#### **Exhibits**

Sketch Map
Aerial Map
Conceptual Site Plan Date Stamped January 4, 2019
Conceptual Renderings date stamped January 4, 2019





ZONED: R3



ZONED: R1-6

#### CITY OF PHOENIX

JAN 04 2019

Planning & Development Department



PROJECT INFORMATION

3155 ROESER ROAD 3155 ROESER ROAD, PHOENIX, AZ PROJECT NAME: PROJECT ADDRESS

ARCHITECT:

DLR GROUP 6225 N 24TH STREET, SUITE 250 PHOENIX, AZ 85016 PHONE: 602-381-8580 CONTACT: TIM THIELKE

122-62-002-F R1-6 SINGLE-FAMILY RESIDENCE CP-GCP COMMERCE PARK - GENERAL OFFICE/INDUSTRIAL/WAREHOUSE

ALLOWED BUILDING HEIGHT

18" WITHIN 30" OF PERIMETER, 1" INCREASE PER 3" ADDITIONAL SETBACK, MAXIMUM 56" TO 80" WITH USE PERMIT & SITE PLAN

PROPOSED BUILDING HEIGHT: STORIES:

30' [VARIANCE REQUIRED FROM 32ND STREET] 1-STORY

MINIMUM LOT WIDTH: MINIMUM LOT DEPTH: BUILDING SETBACKS:

NA (±327' PROVIDED) NA (±391' PROVIDED)

PERIMETER STREET: INTERIOR (INDUSTRIAL ZONING): PERIMETER STREET: 30' MIN INTERIOR (INDUSTRIAL ZONING): 0' MIN INTERIOR (RESIDENTIAL ZONING): 20' MIN (EAST & NORTH) (WEST) (SOUTH)

LANDSCAPED SETBACK:

PERIMETER STREET: 30° MIN INTERIOR (INDUSTRIAL ZONING): 0° MIN INTERIOR (RESIDENTIAL ZONING): 5° MIN

GROSS SITE AREA: NET SITE AREA:

± 155.826 S.F. (± 3.577 ACRES) ± 127.674 S.F. (± 2.931 ACRES)

PROPOSED BUILDING AREA: LOT COVERAGE: ± 35,700 S.F. [GROSS] ± 28.0% [50% MAXIMUM ALLOWED] [35,700 SF / 127,674 SF = .2796]

PARKING LOT AREA: PARKING LOT LANDSCAPE REQ.: PARKING LOT LANDSCAPE PROV ±10.450 S.F.

5% (±523 S.F.) 9.7% (±1,017 S.F. / 10,450 S.F. = .0973)

PARKING REQUIRED: UNSPECIFIED INDUSTRIAL USE: ADMINISTRATIVE OFFICE TOTAL PARKING REQUIRE

ADA PARKING REQUIRED 26 TO 50 TOTAL SPACES:

43 SPACES

TOTAL PARKING PROVIDED

-Development and use of this site will conform with all applicable codes and ordinances.

-All new or relocated utilities will be placed underground.

-All new or relocated utilities will be placed underground.

-Structures and londscoping within a triangle measured back 10° from the properly line and 20° along the property line on each side of the driveway enfrances will be maintained at a measurem beight of 3°.

-Structures and londscoping within a triangle measuring 33° x 33° along the property lines will be maintained at a measurem height of 3°.

-An association, including all property owner in little development, will be formed and bove responsibility to maintaining all common reason noted as "Thocks" or "Essements", including a common responsibility in maintaining all common reason noted as "Thocks" or "Essements", including a structure of the common reason and reason reason and reason and reason and reason and reason reason and reason reason and reason reason and reason re

the site.

-Owners of property adjacent to public rights-of-way will have the responsibility for maintaining all landscaping located within the rights-of-way, in accordance with approved plans.

-All roufing explayment and satellite daries shall be screened to the height of the fallest equipment.

-All service areas shall be screened to conceal trast containers, locating docks, transformers, backlito preventes and other mechanical or delication.

-All public streets

-Barbed, craze, or concertina wire (or similar) shall not be used on this site where visible from public streets or adjacent residential areas;

-All signage requires separate reviews, approvals, and permits. No signs are approved per this plan.







SUN STATE BUILDERS 1050 W. Washington Street #214 Tempe, AZ 85281 This rendering is a liceased product of Sun State Builders, Lee, and is intended only for its use. This rendering is intended to provide a conceptual schemic only. Depictions, including physical size, measurements and coloring, may differ from the as-built condition or legal requirements

480.894.1286

sunstatebuilders.com

32ND ST & ROESER



**CITY OF PHOENIX** 

JAN 04 2019

Planning & Development Department