

Staff Report Z-19-20-5 July 7, 2020

North Mountain <u>Village Planning</u> <u>Committee</u> Meeting Date:	July 15, 2020
Planning Commission Hearing Date:	August 6, 2020
Request From:	<u>C-2</u> (Intermediate Commercial) (5.59 acres)
Request To:	<u>C-2</u> <u>DNS / WVR</u> (Intermediate Commercial, Density Waiver) (5.59 acres)
Proposed Use:	Multifamily Residential
Location:	Northwest corner of Black Canyon Highway and the Griswold Road alignment
Owner:	Imara Holdings, LLC
Applicant:	Wendy Riddell/Berry Riddell, LLC
Representative:	Wendy Riddell/Berry Riddell, LLC
Staff Recommendation:	Approval, subject to stipulations

General Plan Conformity			
General Plan Land Use Map Designation		Commerci	al
Street Map Classification	Black Canyon Highway frontage road	ADOT frontage road	Approximately 50 foot half street (Frontage Road)

CONNECT PEOPLE AND PLACES CORE VALUE; OPPORTUNITY SITES; LAND USE PRINCIPLE: Promote and encourage compatible development and redevelopment with a mix of housing types in neighborhoods close to employment centers, commercial areas, and where transit or transportation alternatives exist.

The development will create new housing opportunities in the area. By converting a hotel to multifamily residential, the project will add additional residents to an area with access to a nearby school, employment opportunities, commercial services, and a major transportation corridor.

Staff Report: Z-19-20-5 July 7, 2020 Page 2 of 11

CONNECT PEOPLE AND PLACES CORE VALUE; BICYCLES; DESIGN PRINCIPLE: Development should include convenient bicycle parking. The development, as stipulated, will feature bicycle parking and bicycle facilities as a central component of the project to facilitate bicycling as a way of life. Features include secure bicycle parking for residents, artistic or inverted-U racks for guests, and a bicycle repair station as a resident amenity.

BUILD THE SUSTAINABLE DESERT CITY CORE VALUE; TREES AND SHADE; DESIGN PRINCIPLE: Integrate trees and shade into the design of new development and redevelopment projects throughout Phoenix.

The development, as stipulated, will feature enhanced perimeter landscaping. The shade incorporated into the development will reduce the urban heat island effect and increase thermal comfort which will make the area more walkable, bikeable, and sustainable.

Applicable Plans, Overlays, and Initiatives

Maricopa Association of Governments (MAG) North Interstate 17 Employment Corridor: See Background Item No. 7.

27th Avenue "To Do List": See Background Item No. 8.

Black Canyon/Maricopa Freeway Specific Plan: See Background Item No. 9.

Tree and Shade Master Plan: See Background Item No. 10.

Complete Streets Guidelines: See Background Item Nos. 11 and 12.

Reimagine Phoenix: See Background Item No. 13.

Surrounding Land Uses and Zoning			
	Land Use	<u>Zoning</u>	
On Site	Hotel	C-2	
North	Multifamily	R-5	
South	Hotel	C-2	
East	Interstate 17	C-2, PSC, C-O	
West	Multifamily	R-5	

C-2 DNS / WVR (Intermediate Commercial, Density Waiver) Utilizing R-5 (Multifamily Residential) Standards (Planned Residential District Development Option)				
<u>Standards</u>	Requirements	Proposed Site Plan		
Gross Acreage	-	5.59 acres		
Total Number of Units	-	168		
Maximum Density (dwelling units per acre)	45.68; 52.20 with bonus	31 (Met)		
Maximum Lot Coverage	50 percent	29 percent (Met)		
Maximum Building Height (Utilizing R-3)	2 stories or 30 feet for first 150 feet in setback; then 1 foot in 5 foot increase to 48 feet high, 4 story	2 stories, 30 feet (Met)		
Minimum Perimeter Building and Landscape Setback Standards	20 feet adjacent to a	East (I-17 Frontage Road) Building Setback: 50 foot minimum (Met)		
(Public Street Frontage)	public street	East (I-17 Frontage Road) Landscape Setback: 5 foot minimum (Not Met)		
		South landscape setback: 4 foot minimum (Not Met)		
		South building setback: 50 foot minimum		
Minimum Perimeter Building and Landscape Setback Standards	10 foot building setback	West landscape setback: 3 foot minimum (Not Met)		
(Non-Street Perimeter, Like and Unlike Zoning)	5 foot landscape setback	West building setback: 18 foot minimum		
		North landscape setback: 16 foot minimum (Met)		
		North building setback: 17 foot minimum		
Minimum Open Space	Minimum 5 percent	10 percent (Met)		
Minimum Amenities Provided	Minimum 2 amenities	2 amenities (Met)		
Minimum Parking 184 required 188 provided (Met)				

Staff Report: Z-19-20-5 July 7, 2020 Page 4 of 11

Background/Issues/Analysis

SUBJECT SITE

 This request is to rezone 5.59 acres from C-2 (Intermediate Commercial) to C-2 DNS / WVR (Intermediate Commercial, Density Waiver) to allow for the conversion of a hotel to multifamily residential utilizing R-5 (Multifamily Residence District) development standards.

> The subject site is at the northwest corner of Black Canyon Highway and the Griswold Road alignment and is accessed from the southbound only Interstate 17 Frontage Road. The subject site is within 100 feet of Washington Elementary School and approximately one quarter mile from a commercial shopping center.

Figure A: Site Locator Map



Source: Planning and Development Department

SURROUNDING LAND USES AND ZONING

2. The proposed multifamily use and zoning is consistent and compatible with the adjacent land uses of hotel to the south and multifamily to the north and west, zoned C-2 and R-5 respectively.

GENERAL PLAN LAND USE MAP

 The subject site is identified as Commercial on the General Plan Land Use Map and is surrounded by designations of Residential 15+ dwelling units per acre to the west and north and Commercial to the south for the hotel use.

The proposed development preserves Commercial Zoning on the site and is therefore consistent with the General Plan Land Use Map Designation and compatible with the adjacent designations.





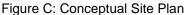
Source: City of Phoenix

Staff Report: Z-19-20-5 July 7, 2020 Page 5 of 11

PROPOSAL

4. Site Plan

This request is to increase the total density permitted on the site to allow the individual hotel units to be converted into multifamily dwellings. The site plan proposes minimal changes to the overall site and existing building footprints. The site plan depicts a pool, sport courts, and a clubhouse building and a substantial amount of open space. The site plan depicts the preservation of mature landscaping along the Interstate 17 Frontage Road.





Source: 3rd Story

5. A density waiver allows for the application of the development standards contained in Sections 616 through 618 of the Phoenix Zoning Ordinance, R-3A to R-5 respectively. A density waiver must, through a stipulation, establish which of these sections will govern the density and development that will apply.

Staff is recommending an additional stipulation for the development to utilize R-5 (Multifamily Residence District) development standards except for a density limit of 33 dwelling units per acre. The purpose of the density cap is to promote compatibility with the adjacent uses. The approval of this request with stipulations would allow an additional 88 units on the site.

- 6. Staff is further recommending a series of stipulations to promote the creation of a neighborhood atmosphere in this commercial conversion by integrating pedestrian connections and an enhanced open space allocation.
 - Stipulation No. 3 requires lighted and shaded pedestrian pathways between all building entrances, amenity areas, and all applicable public sidewalks.
 - Stipulation No. 5 requires that 10 percent of the gross site area, exclusive of required landscape setbacks, be preserved as open space.

Staff Report: Z-19-20-5 July 7, 2020 Page 6 of 11

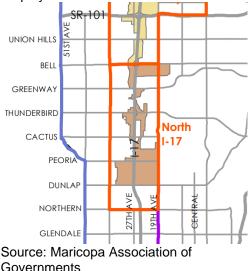
STUDIES AND POLICIES

7. <u>Maricopa Association of Governments</u> (MAG) North Interstate 17 Employment Corridor

The site is also located in close proximity to the designated North Interstate 17 Major Employment Center. The profile highlights the presence of a large and well-educated workforce and a large number of employment opportunities across a diverse range of the economy.

The proposed development supports increased intensity by proposing multifamily residential that is compatible in scale and intensity with the surrounding area and entitlements.





8. 27th Avenue "To Do List"

The "To Do List" was developed by the community with assistance by the Planning and Development Department. The guide applies to the area from 23rd Avenue to 29th Avenue and from Indian School Road to Dunlap Avenue.

The neighborhood led effort is focused on achieving the vision for "an active, safe, and welcoming community with vibrant retail and sustainable housing." The guide articulates goals and strategies focused on pedestrian-friendly design and connectivity, pedestrian safety on roadways, branding, advocacy, and placemaking initiatives.

Ideas relevant to this request arising from the guide include the importance of providing connections between housing and amenities such as schools and shopping centers and the strength of collaboration in creating safe and vibrant community spaces.

Staff is recommending Stipulation No. 2 which requires the applicant to install a pedestrian connection to 27th Avenue. Please refer to Background Item No. 11 for more detail on the stipulation.

Staff Report: Z-19-20-5 July 7, 2020 Page 7 of 11

9. Black Canyon/Maricopa Freeway Specific Plan

The Freeway Mitigation Program, created in the City of Phoenix by the 1988 approval of Proposition 17, authorized general obligation bonds to prepare plans and fund projects to mitigate the blighting effects on neighborhoods from existing and proposed freeway construction. The Black Canyon/ Maricopa Freeway Specific Plan study area is 32 miles long from Pinnacle Peak Road to Pecos Road. The width of the study area is one-quarter mile on each side of the freeway. The site is in Segment 7 with a commercial land use designation of "Hotel, Motel, and Resort"; the proposed Commercial zoning is consistent, but the use type is not consistent with the land use designation contained in the plan.

10. Tree and Shade Master Plan

The Tree and Shade Master Plan encourages treating the urban forest as infrastructure to ensure the trees are an integral part of the City's planning and development process. Staff is recommending a series of stipulations to achieve the goals of the Tree and Shade Master Plan including the following:

- Stipulation No. 3 requires pedestrian thoroughfares be shaded to a minimum 50 percent.
- Stipulation No. 4 requires enhanced planting standards in all required setback areas including larger tree caliper sizes.
- Stipulation No. 5 requires that the stipulated 10 percent open space be shaded to at least 50 percent by trees.

11. Complete Streets Guidelines

In 2014, the City of Phoenix City Council adopted the Complete Streets Guiding Principles. The principles are intended to promote improvements that provide an accessible, safe, connected transportation system to include all modes, such as bicycles, pedestrians, transit, and vehicles. Staff is recommending two stipulations to promote alternative transportation as an option for residents.

Stipulation No. 2 requires the applicant construct a six-foot-wide shared use pathway of concrete rated for vehicular travel from the Interstate 17 Frontage Road to 27th Avenue. The stipulation further requires that the area directly adjacent to the subject site be improved with low level illumination, landscaping consisting of shrubs and ground cover, and be privately maintained.



Source: City of Phoenix

Staff Report: Z-19-20-5 July 7, 2020 Page 8 of 11

- 12. Stipulation No. 6 requires the applicant provide enhanced bicycle parking and a bicycle repair station. The development, as stipulated, will provide an affordable and attainable transportation option for residents.
- Figure F: Example of a Fix-It Station.



Source: Dero

13. <u>Reimagine Phoenix</u>

As part of the Reimagine Phoenix Initiative, the City of Phoenix is committed to increasing the waste diversion rate to 40 percent by 2020 and to better manage its solid waste resources. The provision of recycling containers was not addressed in the applicant's submittals.

COMMUNITY CORRESPONDENCE

14. As of the writing of this report, staff has not received any written correspondence regarding this proposed rezoning application.

INTERDEPARTMENTAL COMMENTS

- 15. The Street Transportation Department provided three stipulations pertaining to site improvements, active transportation enhancements, and pedestrian access to 27th Avenue.
 - Stipulation No. 6 requires the developer to construct a shared use path from the Interstate 17 Frontage Road to 27th Avenue and to enhance the pathway adjacent to the site with lighting and landscaping.
 - Stipulation No. 7 requires the developer construct all street improvements associated with the development and that all improvements comply with ADA Accessibility Standards.
 - Stipulation No. 8 requires prior approval from ADOT regarding the alteration of any driveways.
- 16. The Street Transportation Department's Office of Pedestrian Safety also issued a statement of support encouraging the applicant to explore and, if viable, implement an illuminated pedestrian pathway to 27th Avenue to provide an alternative mode of transportation for residents. They further commented on the importance of pedestrian safety improvements such as lighting, clearly distinguished pedestrian pathways on-site, and the provision of bicycle parking;

Staff Report: Z-19-20-5 July 7, 2020 Page 9 of 11

these elements are addressed in Stipulation Nos. 2, 3, and 6 respectively.

- 17. The Fire Department commented that the site plan must comply with the Phoenix Fire Code and further indicated there are no problems anticipated with the case. Further, the Department commented that they do not know the water supply at this site and noted that additional water supply may be required to meet the required fire flow per the Phoenix Fire Code.
- The Public Works Department, Floodplain Management Division determined the parcel is not in a Special Flood Hazard Area (SFHA), but located in a Shaded Zone X, on panel 1740 L of the Flood Insurance Rate Maps (FIRM) dated October 16, 2013.
- 19. The Water Services Department indicated that no zoning stipulations are required; however, commented that capacity is a dynamic condition that can change over time due to a variety of factors. The requirements and assurances for water and sewer service are determined during the site plan application review. For any given property, water and sewer requirements may vary over time to be less or more restrictive depending on the status of the City's water and sewer infrastructure.

OTHER

- Development and use of the site is subject to all applicable codes and ordinances. Zoning approval does not negate other ordinance requirements. Other formal actions such as, but not limited to, zoning adjustments and abandonments may be required.
- 21. The site has not been identified as being archaeologically sensitive. However, in the event archaeological materials are encountered during construction, all ground disturbing activities must cease within 33-feet of the discovery and the City of Phoenix Archaeology Office must be notified immediately and allowed time to properly assess the materials. This is addressed in Stipulation No. 9.

<u>Findings</u>

- 1. The request is consistent with the General Plan Land Use Map designation of Commercial.
- 2. The development, as stipulated, advances the purpose and intent of several core values from the Phoenix General Plan as well as policy documents such as the Tree and Shade Master Plan and the Complete Street Guidelines.

Staff Report: Z-19-20-5 July 7, 2020 Page 10 of 11

3. The development, as stipulated, is appropriate at this location due to its compatibility with the surrounding land uses.

Stipulations

- 1. The development shall utilize the standards contained in the R-5 (Multifamily Residence District) zoning district development standard with the exception of a having a maximum density of 33 dwelling units per acre, as approved by the Planning and Development Department.
- 2. The developer shall install a modified COP DTL P-1130 6-foot vehicular rated concrete shared use path between the frontage road and 27th Avenue. Path abutting the subject parcel shall be privately maintained with landscape consisting of shrubs and groundcover, lit with low level lighting cast from the subject parcel for the limits of the parcel boundary only. Location of the shared use path is subject to the approval of ADOT, and as approved by the Streets Transportation Department and the Planning and Development Department.
- 3. The developer shall provide a system of on-site pedestrian thoroughfares, described below and as approved by the Planning and Development Department:
 - Pedestrian thoroughfares shall connect the following site elements: all primary building entrances; all required amenity areas; the Interstate 17 Frontage Road at two places, and the pedestrian connection to 27th Avenue.
 - b. The pedestrian thoroughfares shall be shaded to a minimum 50 percent throughout the on-site system.
 - c. The pedestrian thoroughfare shall be illuminated to a minimum one-foot candle with uniform fixture spacing to avoid areas of high glare or darkness.
 - d. Where pedestrian thoroughfares cross drive-aisles, the crossing shall visually contrast with parking and drive aisle surfaces.
- 4. The required landscape setback areas shall be planted with shade trees placed 20 feet on center or in equivalent groupings with 50 percent of the trees being a minimum 3-inch caliper, as approved by the Planning and Development Department.
- 5. A minimum of 10 percent of the gross project shall be retained as open space, exclusive of landscape setbacks, and be shaded to a minimum 50 percent by

Staff Report: Z-19-20-5 July 7, 2020 Page 11 of 11

minimum 2-inch caliper large canopy shade trees, as approved by the Planning and Development Department.

- 6. The developer shall incorporate bicycle infrastructure as described below and as approved by the Planning and Development Department.
 - a. A bicycle repair station ("fix-it station") shall be provided and maintained near in the central amenity area.
 - b. A minimum of 25 bicycle parking spaces shall be provided through Inverted-U and/or artistic racks provided near building entrances. Artistic racks shall adhere to the City of Phoenix Preferred Designs in Appendix K of the Comprehensive Bicycle Master Plan.
- 7. The developer shall construct all streets within and adjacent to the development with paving, curb, gutter, sidewalk, curb ramps, streetlights, median islands, landscaping and other incidentals, as per plans approved by the Planning and Development Department. All improvements shall comply with all ADA accessibility standards.
- 8. Any changes to the existing driveways require the review and approval of ADOT. Provide documentation of ADOT's approval of all modifications prior to Preliminary Site Plan approval.
- 9. In the event archaeological materials are encountered during construction, the developer shall immediately cease all ground-disturbing activities within a 33-foot radius of the discovery, notify the City Archaeologist, and allow time for the Archaeology Office to properly assess the materials.

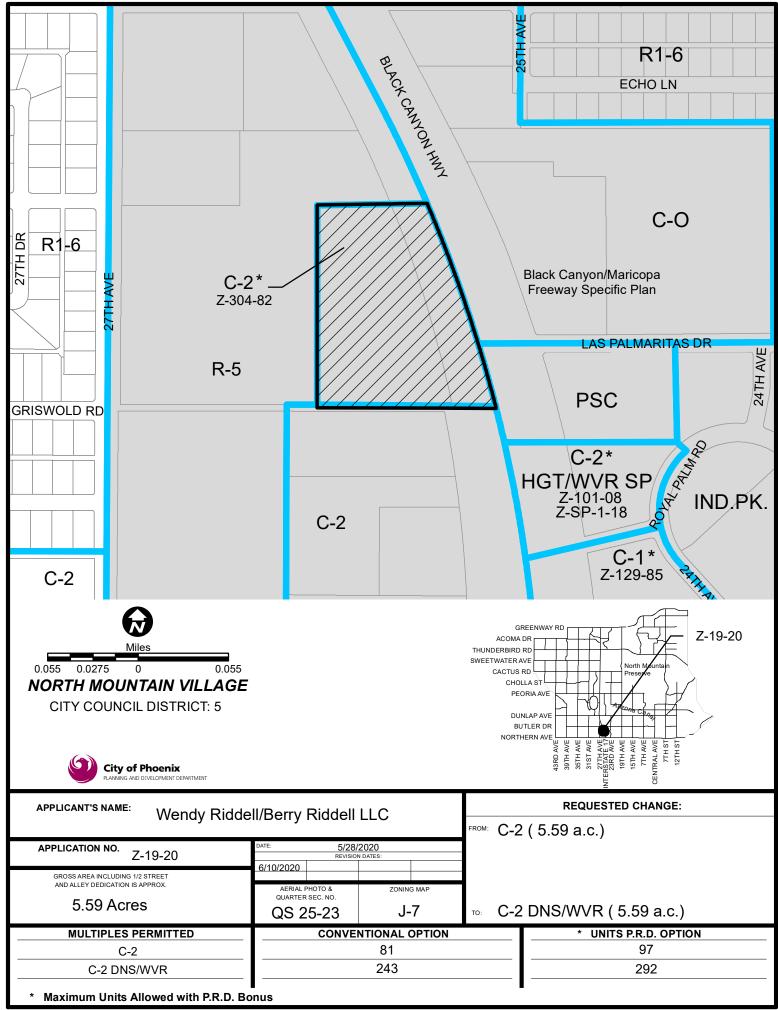
Writer

Nick Klimek July 7, 2020

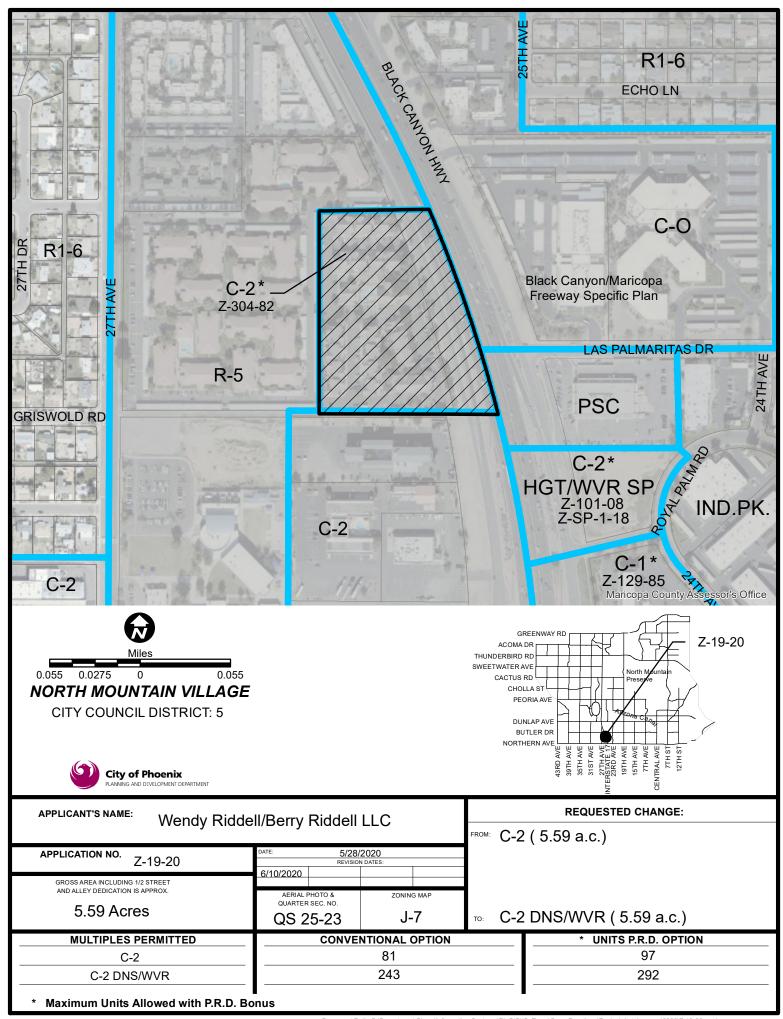
Team Leader Samantha Keating

Exhibits

Zoning sketch map Aerial sketch map Conceptual Site Plan date stamped May 20, 2020 City of Phoenix Employment Center Profile for North Interstate 17 (2 pages)



Document Path: S:/Department Share/Information Systems/PL GIS/IS_Team/Core_Functions/Zoning/sketch_maps/2020/Z-19-20.mxd



Document Path: S:\Department Share\Information Systems\PL GIS\IS_Team\Core_Functions\Zoning\sketch_maps\2020\Z-19-20.mxd

CITY OF PHOENIX



ARCHITECTURE | INTERIOR DESIGN | LAND PLANNING 16074 North 78th Street D204 | Scottsdale, AZ 85260 480-607-3337 www.3RDSTORY.com

RESIDENCE INN CONVERSION 8242 N. BLACK CANYON FREEWAY, PHOENIX, ARIZONA 05/14/2020

©2020 RD Architecture PLLC dba 3rd story | Not For Construction

PROJECT DATA

		PROJECT DATA	
KE	YNOTES	PROJECT ADDRESS:	8242 N. BLACK CANYON HIGHWAY
1. 2. 3.	EXISTING BUILDING TO REMAIN EXISTING 24' NONCONFORMING DRIVE TO REMAIN	PROPERTY OWNER:	IMARA HOLDINGS, INC. MUHAMMAD VIRANI 8242 N. BLACK CANYON FWY PHOENIX, AZ 85051
5.	 STANDARD: 8.5' X 19' HANDICAPPED: 11' X 18' 	APN:	158-04-007H
4.	EXISTING CURB TO REMAIN	CURRENT ZONING:	C-2
5. 6.	EXISTING POOL & RELATED	PROPOSED ZONING:	DENSITY WAIVER FOR R-5 STANDARDS
7. 8.	ACCESSORIES/STRUCTURES TO REMAIN EXISTING FENCE TO REMAIN EXISTING SPORT COURT	SITE AREA:	GROSS: 5.04 ACRES (219,621 SF) NET: 4.93 ACRES (214,881 SF)
9. 10.	EXISTING NONCONFORMING PARKING WITHIN REQUIRED SETBACKS . 3-BIN TRASH ENCLOSURE IN CURRENT	DENSITY:	ALLOWED: 45.68 UNITS/ACRE GROSS: 33.3 UNITS/ACRE NET: 34.1 UNITS/ACRE
11.		HEIGHT ALLOWED:	4 STORIES OR 48'
12		CURRENT HEIGHT:	2 STORIES, 26.5' MAX MIDDLE OF HIGHEST RIDGE
13.	FRONT SETBACK	BUILDING SETBACKS:	20' FRONT, 15' ALL OTHER SIDES
14. 15.	. EXISTING SPA TO REMAIN	LAND. SETBACKS:	20' FRONT, 5' ALL OTHER SIDES
16. 17.	. EXISTING ADA PATH OF TRAVEL		WEST SIDE: 2.5' MIN. EXISTING
18. 19. 20.	. EXISTING 6' NORTH SITE FENCE TO REMAIN		11.1' AVG. PROVIDED SOUTH SIDE: 4' MIN. EXISTING 7.1' AVG PROVIDED
21	REMAIN	LOT COVERAGE:	50% ALLOWED
22 23 24	REMAIN . EXISTING 20' ALLEY . EXISTING BLOCK FENCE	CURRENT COVERAGE	: BUILDINGS: 64,170 SF (29.2%) PAVING: 99,850 SF (45.5%) LANDSCAPE: 55,601 SF (25.3%)
25 26 27	. EXISTING SHEDS TO REMAIN . FRONT 20' BUILDING SETBACK	COMMON AREA:	REQUIRED: 5% CURRENT: 9.9% (21,289 SF)
28. 29.		TOTAL UNITS:	168 UNITS
30 31 32	. EXISTING LANDSCAPE TO REMAIN	UNIT BREAKDOWN:	STUDIO SUITE (466 SF): 108 UNITS 1-BEDROOM SUITE (547 SF): 20 UNITS 1-BEDROOM PENTHOUSE LOFT (764 SF): 24 UNITS STUDIO PENTHOUSE LOFT (764 SF): 8 UNITS SPLIT MASTER 2-BEDROOM SUITE (740 SF): 8 UNITS
33.	44'-0" OUTSIDE)	CURRENT PARKING:	184 SPACES (7 HANDICAPPED SPACES)
34. 35. 36.	REMAIN 10'x20' VISIBILITY TRIANGLE EXISTING STAIR CORE TO REMAIN	PARKING REQUIRED:	 128 UNITS UNDER 600 SF = 128 SPACES (1 SPACES PER UNIT) 40 UNITS OVER 600 SF = 60 SPACES (1.5 SPACES PER UNIT) 188 TOTAL SPACES REQUIRED 7 HANDICAPPED SPACES REQUIRED
		PARKING PROVIDED:	182 EXISTING SPACES (THIS INCLUDES THE 7 EXISTING HANDICAPPED SPACES) 35 SPACES WITHIN REQUIRED SETBACKS (21 SOUTH SIDE, 11 WEST SIDE & 3 EAST SIDE)
	W. PEORIA AVE	TRASH CALCULATION:	168 UNITS X .5 CUBIC YARDS PER UNIT = 84 CY. SERVICED TWICE PER WEEK = 84/2 = 42 CY SIX 8 CY BINS REQUIRED
	W. DUNLAP AVE		
AVE	W. NORTHERN AVE		
N. 35TH AVE	U DE CONTRACTOR		0' - 4" PLANTING WALL 3' - 2"
/IC		(3)	WEST SIDE DIAGRAM
_		\bigcirc	
	0' - 4" WALL PLANTING	38' - 1" PAVING	4' - 0" SIDEWALK PLANTING
		48' - 9" PROPERTY LINE TO	O BUILDING
		H SIDE DIAG	
	(4) SCOLE: 1/8" = 1		

SP



City of Phoenix Employment Center Profile **NORTH I-17**

The North I-17 corridor provides a diverse mix of industrial, high-tech commercial and office development.

The North I-17 employment center extends north to Union Hills Drive and south to Northern Avenue between 19th Avenue and 35th Avenue.



- Access to large service and administrative workforce
- Excellent interstate and urban freeway access
- Significant concentration of private higher educa-tion providers
- Large inventory of office space with competitive lease rates

Labor Force Accessibility and Skills

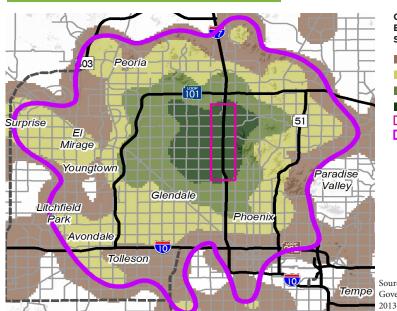
Employers located within the North Interstate17 corridor have access to a sizeable and diverse workforce. Within a 20 minute drive time, employers along Interstate 17 have access to about 480,000 workers, and within the 30 minute drive time the number of workers increases to more than 950,000.¹ These workers are well educated and highly skilled. Among population 25 and older within the 20 minute drive time, 32 percent have some college education and 24 percent have a bachelor's or advanced degree.² There are high concentrations of service, management and administrative support workers within a 20 to 30 minute drive.

By the year 2020, the population is expected to increase by 154,000 people within a 30 minute drive of the North I-17 area, providing a growing labor pool for the area.³

1, 2, 3 Claritas, 2015.

Employment by Occupation						
Workforce	10 Min. Drive		20 Min. Drive		30 Min. Drive	
	Number	%	Number	%	Number	%
Management	10,637	8	51,895	9	112,119	9
Engineering & Science	2,331	2	11,730	2	27,111	2
Healthcare & Education	14,989	11	69,751	12	142,844	12
Service	18,429	14	83,335	14	166,479	14
Sales	15,210	11	69,520	12	142,126	12
Clerical & Admin. Support	22,922	17	92,797	15	181,814	15
Construction	8,934	7	36,898	6	61,684	5
Production	5,975	4	29,734	5	53,977	5
Trans./Material Mover	7,032	5	33,496	6	66,322	6
Total	106,459		479,156		954,476	
Source: Claritas, 2015.						

Commute Shed



Commuters who travel to Employment Corridor per Square Mile



Source: Maricopa Association of Governments, TRP Reduction Database, 2013

Equal Opportunity Employer/Program. Auxiliary Aids and services are available upon request to individuals with disabilities. Products and services made available through Federal Funding provided by the Workforce Investment Act.

Sites and Buildings

The North I-17 employment center has about **7.7 million square feet** of existing office inventory.⁴ This employment center also has approximately **4.0 million square feet** of existing industrial inventory and about 2.0 million square feet of flex space.⁵

The North I-17 corridor is also home to **MetroCenter**, a regional mall with surrounding retail, hotel and office uses located at the southwest corner of I-17 and Peoria Avenue. The MetroCenter area includes more than 2 million square feet of retail, entertainment and commercial uses to serve both residents and employers in the area.

The map to the right highlights the type of community real estate in the North I-17. Our team can provide more detail, custom information based on your requirements.

4, 5 Costar Realty Information Inc., 2015.

Existing and Planned Development

- 1. Metro North Corporate Park 350,000 sq. ft. Office
- 2. Metro North Business Park 302,507 sq. ft. Office
- **3. Metrocenter Mall** 156,000 sq. ft. Retail
- 4. Desert Canyon/300 148,605 sq. ft. Office
- 5. Metro Office Center 124,251 sq. ft. Office
- 6. The Corporate Center 300,733 sq. ft. Office
- **7. I-17 Office Center** 105,107 sq. ft. Office
- 8. Desert Canyon/100 102,606 sq. ft. Office
- 9. 2250 Peoria Ave 72,072 sq. ft. Office/Flex

Source: CoStar Realty Information Inc., 2015



Infrastructure

The North I-17 center offers excellent

interstate and regional freeway access. Interstate

17 runs north-south through this employment corridor and connects with the Loop 101 freeway. Interstates 17 and 10 intersect to the south, providing direct access to downtown and Phoenix Sky Harbor International Airport. Light rail access will be available by 2016 when the line is extended from the existing terminus at 19th Ave. and Montebello to 19th Ave. and Dunlap Ave.

Businesses that require air service have access to **Phoenix Sky Harbor International Airport** within 30 minutes of the North I-17 area. Sky Harbor is one of the country's busiest airports, with nearly 41 million passengers and over 300,000 tons of cargo passing through the facility annually. The airport is served by some **17 airlines** and offers service to more than 100 cities in the U.S. and around the world. There are more than **830 daily domestic non-stop flights** from Phoenix, as well as over 30 international non-stop flights to destinations in Mexico, Canada and Europe.⁶

The North I-17 employment center features modern, reliable telecommunications infrastructure that is supported

by multiple providers. These providers are able to offer specialized capabilities such as complete digital infrastructure, T-1 (DS1) lines, T-3 (DS3) lines, self-healing fiber ring architecture and high-speed data communications. Local exchange carriers with service in the North I-17 area include CenturyLink and Cox Communications.

Arizona Public Service offers the highest possible level of **electric reliability** by investing in an advanced network system to provide multiple redundant feeds from various substations. In addition to ensuring reliable power service, investments in generation facilities have been made to provide adequate capacity for future growth.

6 Phoenix Sky Harbor International Airport, 2015.



Major Area Employers

Karsten Manufacturing (Ping Golf) Golf Equipment - HQ **Suntron Corporation** Electronics - Corp HQ Cognizant Information Technology Services Vangent Information Management Liberty Mutual **Financial Services** The Hartford Customer Service Center Wells Fargo Bank **Financial Services** Allied International Credit Corporation **Einancial Services Bull HN Information Systems Operations** Center Blue Cross/Blue Shield of Arizona Health Insurance Carrier

Source: Maricopa Association of Governments, 2013



City of Phoenix Community and Economic Development Department 200 W. Washington St., 20th Floor | Phoenix, AZ 85003 www.phoenix.gov/econdev | 602-262-5040