

January 7, 2022

Maryvale Village Planning January 12, 2021

Committee Meeting Date:

Planning Commission Hearing Date: February 3, 2021

Request From: PUD PCD (Planned Unit Development,

Planned Community District) (672.92 acres)

Request To: PUD PCD (Planned Unit Development,

Planned Community District) (672.92 acres)

Proposed Use: Major amendment to Algodón Center PUD to

allow single-family and multifamily residential

Location: Area generally bounded by 91st Avenue to

99th Avenue, Thomas Road to Campbell

Avenue

Owner: John F Long Properties LLLP, et al.

Applicant/Representative: Stephen Anderson, Gammage & Burnham PLC

Staff Recommendation: Approval, subject to stipulations

General Plan Conformity			
General Plan Land Use Designation		Mixed-Use (Commercial / Industrial)	
Street Map Classification	99th Avenue	Arterial	65 to 75-foot east half street right-of-way
	Campbell Avenue	Collector	30-foot half street
	Indian School Road (West of Loop 101)	Major Arterial Arterial	68 plus-foot total right-of- way
	Indian School Road (East of Loop 101)		55 plus-foot south half street
	91st Avenue		33 to 55-foot west half street right-of-way
	Thomas Rd Arterial	50 to 85-foot north half street right-of-way	
	Loop 101/Agua Fria Freeway	Freeway Frontage Road	As required by Arizona Department of Transportation (ADOT)

January 7, 2022 Page 2 of 16

CELEBRATE OUR DIVERSE COMMUNITIES AND NEIGHBORHOODS CORE VALUE; CLEAN NEIGHBORHOODS; LAND USE PRINCIPLE: Facilitate the acquisition of vacant, underutilized and blighted parcels for appropriate redevelopment, compatible with the adjacent neighborhood character and adopted area plans.

The PUD area contains several parcels that have long been vacant, and the proposed addition of residential uses is compatible with the residential character of the surrounding area.

CELEBRATE OUR DIVERSE COMMUNITIES AND NEIGHBORHOODS CORE VALUE; DIVERSE NEIGHBORHOODS; LAND USE PRINCIPLE: Include a mix of housing types and densities where appropriate within each village that support a broad range of lifestyles.

The Algodón Center PUD currently permits high-density multifamily residential, and this proposal will allow multifamily residential at a lower density and single-family residential uses which contribute to a mix of housing types in the Maryvale Village.

BUILD THE SUSTAINABLE DESERT CITY CORE VALUE; TREES AND SHADE; DESIGN PRINCIPLE: Integrate trees and shade into the design of new development and redevelopment projects throughout Phoenix.

The proposed performance standards for the residential uses provides enhanced open space, landscape setbacks and shading requirements which will reduce the urban heat island effect while also improving thermal comfort to site users and the surrounding neighborhood.

Applicable Plan, Overlays, and Initiatives

Housing Phoenix Plan – See Background Item No. 10.

Comprehensive Bicycle Master Plan – See Background Item No. 11.

Complete Streets Guiding Principles – See Background Item No. 12.

<u>Tree and Shade Master Plan</u> – See Background Item No. 13.

Zero Waste PHX – See Background Item No. 14.

January 7, 2022 Page 3 of 16

Surrounding Land Uses/Zoning			
	Land Use	Zoning	
On Site	Agricultural land, multifamily residential, office	PUD PCD	
North	Fire station, school, single-family residential, self-service storage, office	PUD, S-1, R1-6, C-1, C-2 SP	
South	Vacant, former agricultural land, medical office, retail	PUD, C-2 H-R PCD, GCP PCD, C-2 PCD	
East (across 91st Avenue)	Retail, education center, single-family residential, grocery store	R1-6, R-3, C-2	
West (across 99th Avenue)	Multifamily residential, gas station, vacant land	R-3, C-2, PAD (City of Avondale)	

Background/Issues/Analysis

SUBJECT SITE

- 1. This request is to rezone a 672.92-acre site located in an area generally bounded by 91st Avenue to 99th Avenue, Thomas Road to Campbell Avenue from PUD PCD (Planned Unit Development, Planned Community District) to PUD PCD (Planned Unit Development, Planned Community District). This request is a Major Amendment to the Algodón Center PUD to allow single-family and multifamily residential densities less than 20 dwelling units per acre. No changes are proposed to the non-residential uses or multifamily residential greater than 20 dwelling units per acre use and associated development standards as permitted currently with the PUD.
- 2. The subject site has a General Plan Land Use Map designation of Mixed Use (Commercial / Industrial). The surrounding designation to the south is Commercial. The designations to the east are Commercial, Residential 1 to 2 dwelling units per acre, Residential 3.5 to 5 dwelling units per acre and Residential 5 to 10 dwelling units per acre. The designations to the north are Commercial, Residential 1 to 2 dwelling units per acre, Residential 3.5 to 5 dwelling units per acre, and Mixed Use (Commercial / Commerce Park). The designations to the west are Commercial and Residential 3.5 to 5 dwelling units per acre. Parcels south of Indian School Road and west of 99th Avenue are within the City of Avondale.

The request to allow residential densities less than 20 dwelling units per acre is not consistent with the Mixed Use (Commercial / Industrial) designation. A General Plan Amendment (GPA-MV-1-21-5) requesting that approximately half of the PUD area be changed to Residential 3.5 to 5 dwelling units per acre, Residential 5 to 10 dwelling units per acre, and Residential 10 to 15 dwelling units per acre has been filed concurrently with this request. If approved, this request is consistent with the General Plan Land Use Map designation of Residential 3.5 to 5 dwelling units per acre.

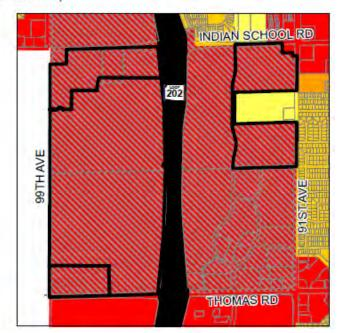
January 7, 2022 Page 4 of 16

Residential 5 to 10 dwelling units per acre, and Residential 10 to 15 dwelling units per acre.

General Plan Land Use Map, Source: Planning and Development Department **EXISTING**:

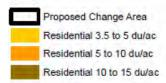
Mixed Use (Commercial / Industrial) (349.06 +/- Acres)





PROPOSED CHANGE:

Residential 3.5 to 5 du/ac (228.70 +/- Acres) Residential 5 to 10 du/ac (48.13 +/- Acres) Residential 10 to 15 du/ac (72.23 +/- Acres)





January 7, 2022 Page 5 of 16

EXISTING CONDITIONS & SURROUNDING ZONING

3. The PUD area is generally bound 91st Avenue to 99th Avenue, Thomas Road to Campbell Avenue, and the Loop 101 Freeway bifurcates the site. The PUD permits a range of commercial, office, retail and commerce park uses in addition to high-density multifamily residential.

The PUD area contains agricultural land, multifamily residences, and office uses. To the south is vacant land zoned PUD, medical offices, and a hospital zoned C-2 HR PCD (Intermedial Commercial District, High-Rise and High Density District, Planned Community District). To the west is multifamily residential zoned R-2 (Multifamily Residential District), R-3 (Multifamily Residential District), and vacant land within the City of Avondale. To the east are several retail and commercial uses zoned C-2, single-family residential zoned R1-6 (Single-Family Residence District) and a learning center for the Pendergast School District zoned R-3. The Pendergast School District office is located southwest of Indian School Road and 91st Avenue and is zoned S-1 (Ranch or Farm Residence). To the north is a school zoned PUD, a fire station zoned S-1, single-family residences zoned R1-6, self-service storage zoned C-2 SP (Intermediate Commercial District, Special Permit), and office zoned C-1 (Neighborhood Retail District).

The proposed sites for the residential developments at densities less than 20 dwelling units per acre are west of the freeway and south of Indian School Road and the two parcels south of Indian School Road east of the freeway are to the north and south of the Pendergast School District office.

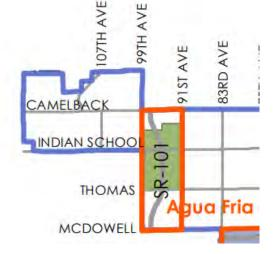
4 The PUD is also within the Agua Source: City of Phoenix General Plan 2015

Fria Employment Center, a City of Phoenix designated Employment Center and the Algodón Major Employment Center as designated by the Maricopa Association of Governments and as listed in the City of Phoenix General Plan.

MAJOR EMPLOYMENT CENTERS

Phoenix Designated Employment Centers

Algodon



January 7, 2022 Page 6 of 16

APPROVAL AND AMENDMENT HISTORY

5. The Algodón Center PCD was approved by the Phoenix City Council in 2000 via Rezoning Case No. Z-19-00-5.

City Council approved a Major Amendment to the Algodón PCD in June 2011 for 607.52 acres of the PCD to a PUD to allow a mix of uses (multifamily, residential, retail, office, and commerce park), via case Z-19-B-00-5. A subsequent amendment in 2011, Z-19-C-00-5, was withdrawn prior to being granted City Council approval.

City Council approved an additional Major Amendment to the Algodón PUD PCD in May 2012, via case Z-19-D-00-5, for the previously existing 607.52-acre PUD PCD with additional acreage from adjacent parcels. The request designated approximately 852.61 acres generally located west of the 93rd Avenue alignment as a Planned Unit Development (Algodón PUD).

In 2015 City Council approved another Major Amendment Z-19-E-00-5 to the existing 852.61-acre PUD PCD. This request was to adjust the Algodón PUD PCD boundary to exclude approximately 50.86 acres at the northwest corner of 91st Avenue and the Campbell Avenue alignment and was processed with companion case Z-36-15-5 for a single-family residential development.

In 2018 City Council approved another Major Amendment Z-19-F-00-5 to the existing 804.82-acre PUD PCD. The request was to adjust the Algodón PUD PCD boundary to exclude approximately 131.27-acres at the northeast corner of Loop 101/Agua Fria Freeway and Indian School Road with companion case Z-16-18-5 for single-family residential.

PROPOSAL

- 6. The proposal was developed utilizing the PUD zoning designation. The Planned Unit Development (PUD) is intended to create a built environment that is superior to that produced by conventional zoning districts and design guidelines. Using a collaborative and comprehensive approach, an applicant authors and proposes standards and guidelines that are tailored to the context of a site on a case by case basis. Where the PUD Development Narrative is silent on a requirement, the applicable Zoning Ordinance provisions will be applied.
- 7. Below is a summary of the proposed modified and additional standards for the subject site, as described in the attached Algodón Center PUD Narrative date stamped December 29, 2021. The PUD already permits multifamily residential uses at a minimum of 20 dwelling units per acre with a maximum density of 52.2 dwelling units per acre. This proposal is to allow residential densities less than 20 dwelling units per acre and adds single-family attached and single-family detached uses to the use list. This proposal limits the amount of residential development by the following provisions as listed in the narrative:

January 7, 2022 Page 7 of 16

- The total residential units allowed in the PUD area is limited to 25,689.
- Residential uses with a density of less than 20 units per acre are only permitted within 353 gross acres of the total PUD area.
- Residential uses with a density of less than 20 units per acre are only permitted on parcels designated as Residential on the General Plan Land Use Map.

The conceptual site plan attached as an exhibit shows 1,544 units in a mix of single-family detached, single-family attached, and multifamily residential unit types. The elevations show a variety of floorplans, body colors, and architectural styles for each residential unit type. These are shown for conceptual purposes, and the proposed development will need to comply with the PUD standards and guidelines as listed in the narrative. To ensure that the proposal produces high-quality residential developments that are compatible with the existing residential uses surrounding the PUD area and are buffered from the freeway, the proposal includes several performance standards for multifamily residential with densities less than 20 dwelling units per acre, single-family attached, single-family detached uses:

Multifamily Residential Less Than 20 Dwelling Units Per Are Development Standards		
Standard	Proposed	
Density	14 dwelling units per acre maximum	
Building Height	30 feet maximum	
Open Space	15 percent minimum	
Amenity Standards	A central community gathering space or at least 10,000 square feet containing a community pool.	
Freeway Building Separation	Average 70 feet from ADOT right-of-way, minimum 40 feet from ADOT right-of way	
Maximum Lot Coverage	50 percent	
Perimeter Building Setbacks		
Street	15 feet minimum	
Side	10 feet minimum	
Front	10 feet	
Rear	10 feet	
Perimeter Landscape Setbacks		
Street	15 feet average, 10 feet minimum	
Rear, side, not adjacent to street	10 feet	

Staff Report: Z-19-G-00-5 (Algodón Center PUD) January 7, 2022 Page 8 of 16

Single-Family Attached Development Standards		
Standard	Proposed	
Density	15 dwelling unit per acre maximum	
Building Height	30 feet maximum	
Open Space	15 percent minimum	
Maximum Garage Width	2 spaces	
Minimum Lot Width	22 feet	
Maximum Lot Coverage	50 percent	
Minimum Building Setbacks		
Freeway	Where adjacent to the southbound Indian School on-ramp to the Loop 101, average 50' from ADOT right-of-way, minimum 20' from ADOT right-of-way. Otherwise, average 70' from ADOT right-of-way, minimum 40' from ADOT right-of-way	
Subdivision Boundary	20 feet	
Perimeter Street	20 feet	
Individual Lot Front to Private Drive	10 feet	
Individual Lot Side to Private Drive	10 feet	
Individual Lot Rear 2nd Story to Private Drive	2 feet	
Building Separation	10 feet	
Front to Non-Street (Paseo) lot line	3 feet	
Side to Non-Street (Paseo) lot line	0 feet	

Staff Report: Z-19-G-00-5 (Algodón Center PUD) January 7, 2022 Page 9 of 16

Single-Family Detached Development Standards			
Standard	Proposed		
	45 feet to 50 feet	70 feet wide lots	
	wide lots		
Density	5.5 dwelling units pe	4 dwelling units per acre	
	acre maximum	maximum	
Building Height	30 feet		
Open Space	15 percent minimum		
Amenity Area Requirements	A Major Amenity Area shall be provided for any subdivision containing at least 1,000 dwelling units, shall be a minimum of 5 acres, and shall contain a community pool, 40,000 square feet of open turf, and a basketball court, in addition to the amenities required in Local Amenity Areas. A Local Amenity shall be provided for every 350 dwelling units (or portion thereof), shall contain at least 10,000 square feet of open turf area, a ramada, a grill, and two picnic tables. A Pocket Amenity may be provided in lieu of a Local Amenity for every 125 dwelling units (or portion thereof), shall contain one amenity item such as, but not limited to, exercise equipment, climbing features, horseshoe or open play areas.		
Freeway Building Separation	Average 70 feet from ADOT right-of-way,		
Maximum Garage Width	minimum 40 feet from ADOT right-of way 2 car widths 3 car widths		
Minimum Perimeter Setbacks	5 foot side, 15 foot	5 foot side, 20 foot rear	
Williman Fermeter Setbacks	rear	5 loot side, 20 loot leal	
Minimum Building Setbacks			
Front	10 feet	10 feet	
Garage	18 feet	18 feet	
Side-Loaded Garage	10 feet	10 feet	
Side	5 feet, 5 feet	5 feet, 10 feet	
Rear	15 feet 20 feet		
Maximum Lot Coverage	50 percent		

January 7, 2022 Page 10 of 16

8. Design Guidelines

The PUD proposed enhanced design guidelines that are above Zoning Ordinance standards for single-family residential uses including a minimum of four different lot types, a minimum of 18 body colors, roof options and floor plans offered, and required exterior accent materials such as varying shutter types, accent sliding, and stone/brick profiles. Further, lots that are less than 45 feet wide are subject to approval by either the design advisor or the Single-Family Architectural Appeals Board for demonstrating enhanced architecture that minimizes the impact of the garage.

The PUD also ensures that perimeter walls include breaks and offsets and that walls adjacent to the freeway have variations in block type and color.

9. Streetscape and Landscape Standards

The proposal requires that all residential developments provide minimum 5-foot-wide sidewalks detached from the curb by a minimum of 5 feet, or as required by the Street Classification Map. Further, the proposal requires planting standards for landscape setbacks that include 50 percent 2-inch caliper trees and 50 percent 3-inch caliper trees. The proposal also requires that all residential developments provide 15 percent open space, which is three times the required amount in the Zoning Ordinance.

AREA PLANS, OVERLAY DISTRICTS, AND INITIATIVES

10. Housing Phoenix Plan

In June 2020, the Phoenix City Council approved the Housing Phoenix Plan. This Plan contains policy initiatives for the development and preservation of housing with a vision of creating a stronger and more vibrant Phoenix through increased housing options for residents at all income levels and family sizes. Phoenix's rapid population growth and housing underproduction has led to a need for over 163,000 new housing units. Current shortages of housing supply relative to demand are a primary reason why housing costs are increasing.

The proposed development supports the Plan's goal of preserving or creating 50,000 housing units by 2030 by contributing to a variety housing types that will address the supply shortage.

11. Comprehensive Bicycle Master Plan

The City of Phoenix adopted the Comprehensive Bicycle Master Plan in 2014 to guide the development of its Bikeway System and supportive infrastructure. The Comprehensive Bicycle Master Plan supports options for both short- and long-term bicycle parking as a means of promoting bicyclist traffic to a variety of destinations.

January 7, 2022 Page 11 of 16

The PUD contains existing standards for bicycle parking for commercial and multifamily residential uses which remain unchanged for this request.

12. Complete Streets Guiding Principles

In 2014, the City of Phoenix City Council adopted the Complete Streets Guiding Principles. The principles are intended to promote improvements that provide an accessible, safe, connected transportation system to include all modes, such as bicycles, pedestrians, transit, and vehicles. To support these principles related to pedestrian connectivity and safety, Stipulation No. 6 requires that where pedestrian pathways cross drive aisles, they shall be constructed of decorative pavers, stamped or colored concrete, or other pavement treatments that visually contrast with the adjacent parking and drive aisle surfaces. Further, Stipulation No. 7 requires that clearly defined, accessible pedestrian pathways shall be provided to connect building entrances, bus stop, and public sidewalks, using the most direct route for pedestrians.

13. Tree and Shade Master Plan

The Tree and Shade Master Plan has a goal of treating the urban forest as infrastructure to ensure that trees are an integral part of the city's planning and development process. By investing in trees and the urban forest, the city can reduce its carbon footprint, decrease energy costs, reduce storm water runoff, increase biodiversity, address the urban heat island effect, clean the air, and increase property values. In addition, trees can help to create walkable streets and vibrant pedestrian places. The proposal includes enhanced landscape setbacks and shading standards within the PUD narrative.

14. Zero Waste PHX

The City of Phoenix is committed to its waste diversion efforts and has set a goal to become a zero-waste city, as part of the city's overall 2050 Environmental Sustainability Goals. One of the ways Phoenix can achieve this is to improve and expand its recycling and other waste diversion programs. Section 716 of the Phoenix Zoning Ordinance establishes standards to encourage the provision of recycling containers for multifamily, commercial and mixed-use developments meeting certain criteria. The proposed project will be subject to the City of Phoenix waste collection and recycling requirements.

COMMUNITY INPUT SUMMARY

15. At the time this staff report was written, staff has not received any correspondence from members of the public regarding this request. Staff did receive a letter of support from the Pendergast School District.

INTERDEPARTMENTAL COMMENTS

16. The Phoenix Fire Department has noted that the dimensions and details for turnaround areas at the ends of these fire lanes will require approval, all access gates across fire lanes will require permits through Fire Prevention and that gates shall

January 7, 2022 Page 12 of 16

comply with Chapter 5 of the 2018 International Fire Code with City of Phoenix amendments from Fire Prevention.

- 17. The City of Phoenix Water Services Department has noted that the site has existing water and sewer mains that can potentially serve the development and that water capacity is a dynamic condition that can change over time due to a variety of factors.
- 18. The Public Transit Department requested right-of-way dedications, bus stop pads and bus bays at multiple locations along the PUD area. The Public Transit Department also requested that where pedestrian pathways cross drive aisles, the pathways are constructed of decorative pavers, stamped or colored concrete, or other pavement treatments that visually contrast with the adjacent parking and drive aisle surfaces. In addition, the Public Transit Department requested that clearly defined, accessible pedestrian pathways shall be provided to connect building entrances, bus stop, and public sidewalks, using the most direct route for pedestrians. These requirements are addressed in Stipulation Nos. 2 through 7.
- 19. The Street Transportation Department requested that all street improvements be made to current ADA guidelines, that the applicant provide a Traffic Impact Study and submit information to the MAG Transportation Improvement Program and that an updated Master Street Plan be submitted. These requirements are addressed in Stipulation Nos. 8 through 11.

OTHER

- 20. The site has not been identified as being archaeologically sensitive. However, in the event archaeological materials are encountered during construction, all ground disturbing activities must cease within 33-feet of the discovery and the City of Phoenix Archaeology Office must be notified immediately and allowed time to properly assess the materials. This is addressed in Stipulation No. 12.
- 21. The developer shall provide a hydraulic/hydrologic analysis of offsite storm water flows, when present, at the time of preliminary site plan submittal for verification of required infrastructure regarding lot space and density.
- 22. Development and use of the site is subject to all applicable codes and ordinances. Zoning approval does not negate other ordinance requirements. Other formal actions such as, but not limited to, zoning adjustments and abandonments, may be required.

Findings

- 1. The proposal will redevelop an underutilized property and provide a high quality residential development which will help alleviate the housing shortage in Phoenix.
- 2. This proposal provides for additional housing options in the Maryvale Village and

January 7, 2022 Page 13 of 16

contributes to the balance of housing and employment opportunities within a Major Employment Center.

 The proposal includes several development standards that exceed conventional Zoning Ordinance standards such as increased open space, design and shading standards.

Stipulations

- 1. An updated Development Narrative for the Algodón Centre PUD reflecting the changes approved through this request shall be submitted to the Planning and Development Department within 30 days of City Council approval of this request. The updated Development Narrative shall be consistent with the Development Narrative date stamped December 29, 2021, as modified by the following stipulations:
 - a. Front cover: Revise the date information on the cover page to add the following:

City Council Adopted: [Add Adoption Date]

- b. Page 15, Table 3A, Streetscape Section, Item 1: Rename section to "Landscape Setback" and delete "measured from back of curb" from first sentence.
- c. Page 15, Table 3A, Low Density Residential Sidewalks Section: Update the first sentence to read "For any residential parcel where density is less than 20 dwelling units per gross acres, sidewalks shall be a minimum of five feet wide, and shall be separated from the curb per the requirements of the Street Classification Map with a minimum five foot wide landscape strip.
- d. Page 17, Table 3B, Streetscape Section, Item 1: Rename section to "Landscape Setback" and delete "measured from back of curb" from first sentence.
- e. Page 17, Table 3B, Streetscape Section, Item 2, Bullet Point 1: Add "and utility easements" after "utilities" in first sentence.
- f. Page 17, Table 3B, Streetscape Section, Item 2, Bullet Point 2: Add "and utility easements" after "utilities" in first sentence.

January 7, 2022 Page 14 of 16

- g. Page 18, Table 3B, Perimeter Adjacent to Loop 101 Section, Item 2, Bullet Point 1: Add "and utility easements" after "utilities" in first sentence.
- h. Page 18, Table 3B, Perimeter Adjacent to Loop 101 Section, Item 2, Bullet Point 2: Add "and utility easements" after "utilities" in first sentence.
- 2. The developer shall dedicate right-of-way and ensure bus stop pad(s) at the following locations, with final siting to be approved by the Public Transit Department:
 - a. Northbound 99th Avenue north of the Earl Drive alignment.
 - b. Northbound 99th Avenue north of the Osborn Road alignment.
 - c. Northbound 99th Avenue north of the Clarendon Avenue alignment.
 - d. Northbound 99th Avenue north of the Glenrosa Avenue alignment.
 - e. Southbound 91st Avenue south of Osborn Road alignment.
 - f. Southbound 91st Avenue south of Cheery Lynn Road alignment.
 - g. Westbound Thomas Road at approximately 9700 West Thomas Road.
- 3. Bus stop pads shall be constructed according to City of Phoenix Standard Detail P1260 with a minimum depth of 10 feet. Bus stop pad shall be spaced from the intersection according to City of Phoenix Standard Detail P1258. Trees shall be placed to provide 50% shade coverage to bus stop pad at full maturity.
- 4. The developer shall dedicate right-of-way and ensure bus bay with bus stop pad at the following locations, final siting to be approved by the Public Transit Department:
 - a. Northbound 99th Avenue north of Thomas Road.
 - b. Northbound 99th Avenue north of Indian School Road.
- 5. Bus bays shall be constructed according to City of Phoenix Standard Detail P1256; attached bus stop pad shall be constructed according to City of Phoenix Standard Detail P1261 with a minimum depth of 10 feet. Bus bay and attached bus stop pad shall be spaced from the intersections according to City of Phoenix Standard Detail P1258. Trees shall be placed to provide 50% shade coverage to bus stop pad at full maturity.

January 7, 2022 Page 15 of 16

6. Where pedestrian pathways cross drive aisles, they shall be constructed of decorative pavers, stamped or colored concrete, or other pavement treatments that visually contrast with the adjacent parking and drive aisle surfaces, as approved by the Planning and Development Department.

- 7. Clearly defined, accessible pedestrian pathways shall be provided to connect building entrances, bus stop, and public sidewalks, using the most direct route for pedestrians, as approved by the Planning and Development Department.
- 8. An updated Master Street Plan showing all public arterial and collector streets shall be submitted to the Street Transportation Department and Planning and Development Department for review and approval, prior to preliminary site plan approval.
- 9. The Developer shall submit an updated Traffic Impact Study to the Street Transportation Department prior to preliminary site plan approval for the first phase of development permitted by Amendment G of the Algodón PUD. No preliminary approval of plans shall be granted until the study is reviewed and approved. The applicant shall be responsible for any dedications and required improvements as recommended by the approved study and as approved by the Planning and Development and Street Transportation Department.
- 10. The applicant shall complete and submit the Developer Project Information Form for the MAG Transportation Improvement Program to Mr. Alan Hilty, (602)262-6193, with the Street Transportation Department. This form is a requirement of the EPA to meet clean air quality requirements.
- 11. The developer shall construct all streets within and adjacent to the development with paving, curb, gutter, sidewalk, curb ramps, streetlights, median islands, landscaping and other incidentals as per plans approved by the Planning and Development Department. All improvements shall comply with all ADA accessibility standards.
- 12. In the event archaeological materials are encountered during construction, the developer shall immediately cease all ground-disturbing activities within a 33- foot radius of the discovery, notify the City Archaeologist, and allow time for the Archaeology Office to properly assess the materials.

Writer

Sarah Stockham January 7, 2022

Team Leader

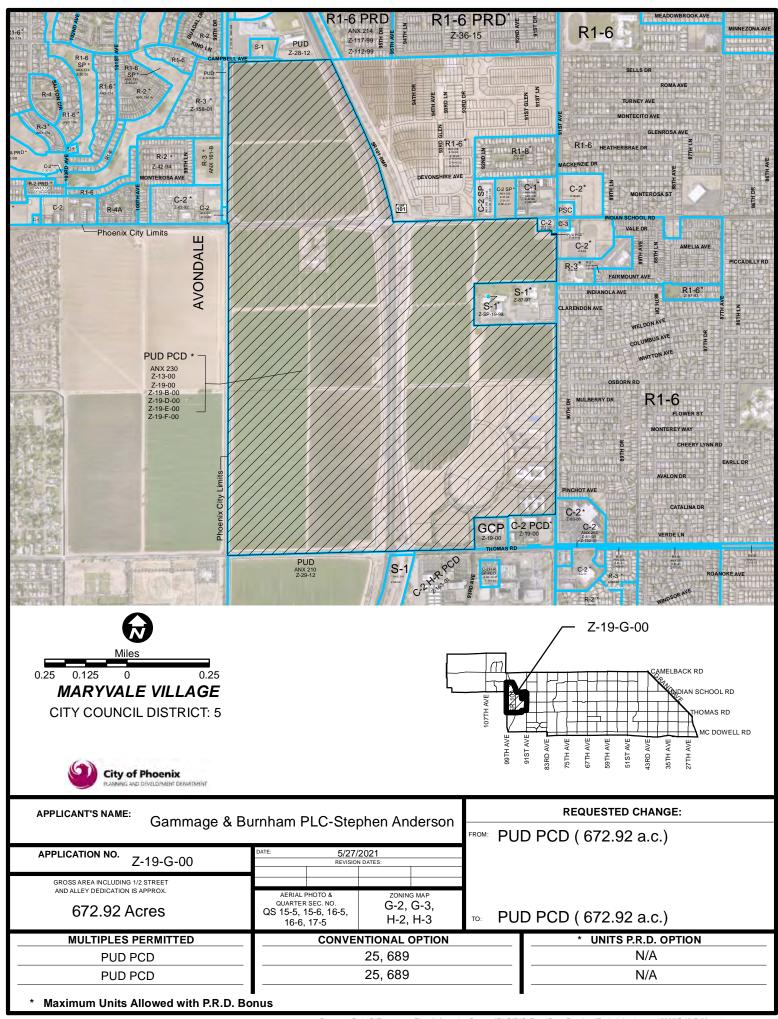
Samantha Keating

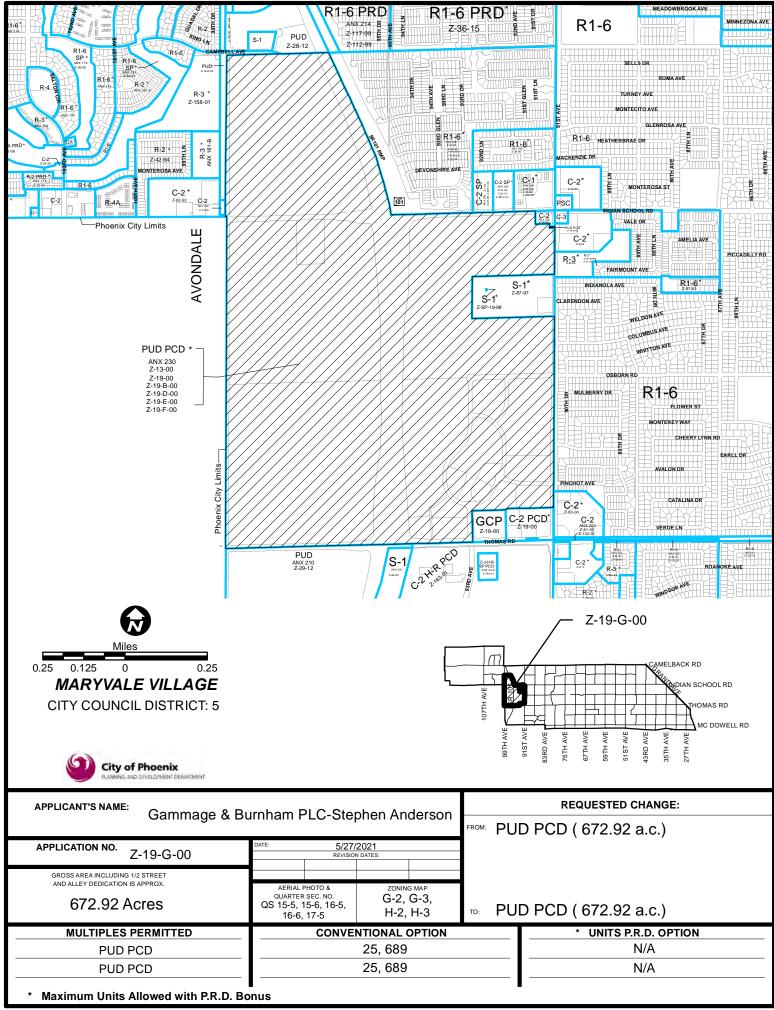
January 7, 2022 Page 16 of 16

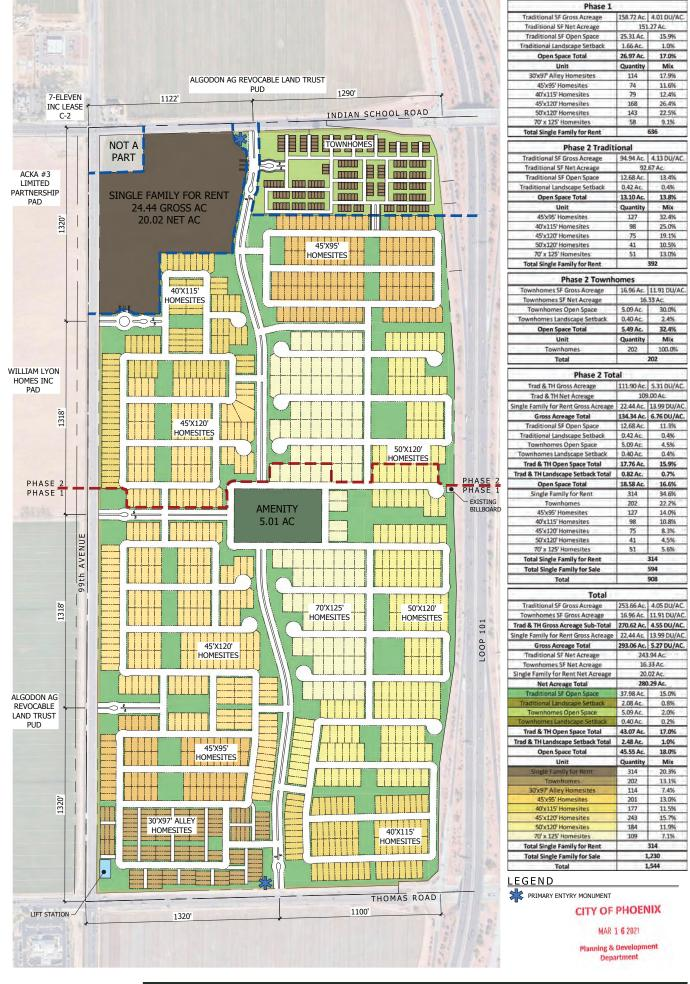
Exhibits

Sketch Map
Aerial Map
Site Plan date stamped March 16, 2021 (3 pages)
Elevations date stamped March 16, 2021 (42 pages)

Algodón Center PUD date stamped December 29, 2021
Correspondence



















CITY OF PHOENIX

MAR 1 6 2021

Phase 1			
Traditional SF Gross Acreage	158.72 Ac.	4,01 DU/AC	
Traditional SF Net Acreage	151.27 Ac.		
Traditional SF Open Space	25.31 Ac.	15.9%	
Traditional Landscape Setback	1.66 Ac.	1.0%	
Open Space Total	26.97 Ac.	17.0%	
Unit	Quantity	Mix	
30'x97' Alley Homesites	114	17.9%	
45'x95' Homesites	74	11.6%	
40'x115' Homesites	79	12.4%	
45'x120' Homesites	168	26.4%	
50'x120' Homesites	143	22.5%	
70' x 125' Homesites	58	9.1%	
Total Single Family for Rent	-	636	

















CITY OF PHOENIX

MAR 1 6 2021

Phase 2 Total		
Trad & TH Gross Acreage	111.90 Ac.	5.31 DU/AC
Trad & TH Net Acreage	109.00 Ac.	
Single Family for Rent Gross Acreage	22.44 Ac.	13.99 DU/AC
Gross Acreage Total	134.34 Ac.	6.76 DU/AC
Traditional SF Open Space	12.68 Ac.	11.3%
Traditional Landscape Setback	0.42 Ac.	0.4%
Townhomes Open Space	5.09 Ac.	4.5%
Townhomes Landscape Setback	0.40 Ac.	0.4%
Trad & TH Open Space Total	17.76 Ac.	15.9%
Trad & TH Landscape Setback Total	0.82 Ac.	0.7%
Open Space Total	18.58 Ac.	16.6%
Single Family for Rent	314	34.6%
Townhomes	202	22.2%
45'x95' Homesites	127	14.0%
40'x115' Homesites	98	10.8%
45'x120' Homesites	75	8.3%
50'x120' Homesites	41	4.5%
70' x 125' Homesites	51	5.6%
Total Single Family for Rent	314	
Total Single Family for Sale	594	
Total	908	















Townhome Elevations

CITY OF PHOENIX

MAR 1 6 2021



1 of 4 12.08.2020





Planning & Development Department

**/E8-1

..I-16

FRONT ELEVATION

.1-.6

H

H

28-41/8

-9-1



RIGHT ELEVATION









REAR ELEVATION




LEFT ELEVATION

CITY OF PHOENIX






3 of 4 12.08.2020













CITY OF PHOENIX

Planning & Development
Department



Ħ H

=

0

DECORATIVE SHUTTERS (SW2740 MINERAL GRAY)

DECORATIVE GABLE PIPES (SW6062 RUGGED BROWN)

STUCCO BODY 2 (SW6003 PROPER GRAY)

WROUGHT IRON (SW7675 SEALSKIN)

STUCCO BODY 1 - (SW7634 PEDIMENT)

TRIM (SW6004 MINK) COACH LIGHT GARAGE DOOR (SW6004 MINK)

REAR

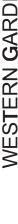
- EAGLE ROOF TILE (CAPISTRANO "S" TILE #3602 = CONCORD BLEND)

FASCIA (SW7020 BLACK FOX)

RIGHT



LEFT



Planning & Development Department







CITY OF PHOENIX





DECORATIVE SHUTTERS (SW7580 CARNELIAN)

DECORATIVE GABLE PIPES (SW6062 RUGGED BROWN)

WROUGHT IRON (SW7675 SEALSKIN)

STUCCO BODY 2 (SW9087 SMOKY BEIGE)

REAR

STUCCO BODY 1 __ (SW9085 TOUCH OF SAND)

COACH LIGHT

(SW9088 UTAUPEIA)

- GARAGE DOOR (SW9088 UTAUPEIA)

- EAGLE ROOF TILE (CAPISTRANO "S" TILE #3636 -PIEDMONT BLEND)

(SW6069 FRENCH ROAST)



H



LEFT

Ħ







CITY OF PHOENIX





REAR

- EAGLE ROOF TILE (CAPISTRANO "S" TILE #3645 = SUNRISE BLEND)

+ 1

H

H

DECORATIVE GABLE PIPES (SW6062 RUGGED BROWN)

DECORATIVE SHUTTERS (SW7645 THUNDER GRAY)

STUCCO BODY 2 (SW6106 KILM BEIGE)

STUCCO BODY 1 (SW6098 PACER WHITE)

COACH LIGHT —

GARAGE DOOR V6107 NOMADIC DESERT)

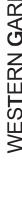
(SW6107 NOMADIC DESERT) WROUGHT IRON (SW7675 SEALSKIN)















CITY OF PHOENIX

planning & Development Department MAR 1 6 2021



+

DECORATIVE GABLE PIPES (SW6062 RUGGED BROWN)

STUCCO BODY 2 (SW7044 AMAZING GRAY)

WROUGHT IRON (SW7675 SEALSKIN)

STUCCO BODY 1 (SW7042 SHOJI WHITE)

DECORATIVE SHUTTERS (SW7750 OLYMPIC RANGE)

FRONT

VINYL FENCING (CLAY)





DECORATIVE SHUTTERS

(SW77500LYMPIC RANGE)

SW9171 FELTED WOOL) COACH LIGHT GARAGE DOOR (SW9171 FELTED WOOL)

EAGLE ROOF TILE (CAPISTRANO 'S' TILE #3723 -ADGBE BLEND)

(SW7048 URBANE BRONZE)

+ 1

H

H

H

H

STUCCO BODY 2 (SW7044 AMAZING GRAY)

DECORATIVE GABLE PIPES - (SW6062 RUGGED BROWN)

WROUGHT IRON (SW7675 SEALSKIN)

STUCCO BODY 1 (SW7042 SHOJI WHITE)

REAR





Examples of Other Lennar Homesite Elevations

CITY OF PHOENIX

MAR 1 6 2021

Tradition at Horizon Elevation Renderings

Coronado | Plan 3522 | Approx. 2,268 sq.ft. 4 Bedroom | 3 Bath | 2-Bay Garage



Elevation E | Tuscan



Elevation F | French Country



Elevation G | Italianate

CITY OF PHOENIX

MAR 1 6 2021





Tradition at Horizon Floorplans

Coronado | Plan 3522 | Approx. 2,268 sq.ft. 4 Bedroom | 3 Bath | 2-Bay Garage





MAR 1 6 2021

Planning & Development Department



1026 E. Weatherby Way | Chandler, AZ 85286 | 800-864-1058 | Lennar.com



Plans and elevations are artist's renderings and may contain options which are not standard on all models. Lennar reserves the right to make changes to these floor plans, specifications, dimensions and elevations without prior notice. Stated dimensions and square footage are approximate and should not be used as representation of the home's precise or actual size. Any statement, verbal or written, regarding "under air" or "finished area" or any other description of the square footage was estimated and should not be construed to indicate certainty. Renderings are conceptual in nature and manuture and marture and



Elevation C | Craftsman



Elevation F | French Country



Elevation K | Farmhouse

CITY OF PHOENIX

MAR 1 6 2021





Tradition at Horizon Floorplans

Laguna | Plan 3623 | Approx. 2,342 sq.ft. 4 Bedroom | 3 Bath | 2-Bay Garage





CITY OF PHOENIX

MAR 1 6 2021

Planning & Development Department



1026 E. Weatherby Way | Chandler, AZ 85286 | 800-864-1058 | Lennar.com



Plans and elevations are artist's renderings and may contain options which are not standard on all models. Lennar reserves the right to make changes to these floor plans, specifications, dimensions and elevations without prior notice. Stated dimensions and square footage are approximate and should not be used as representation of the home's precise or actual size. Any statement, verbal or written, regarding "under air" or "finished area" or any other description or modifier of the square footage size of any home is a shorthand description of the manner in which the square footage was estimated and should not be construed to indicate certainty. Renderings are conceptual in nature and merely an artists rendition. These renderings are solely for illustrative purposes and should never be relied upon. Garage size may vary from home to home and may not accommodate all vehicles. No offer to sell or lease may be made or to purchase or lease may be accepted prior to issuance of an Arizona Public Report is available at the State Real Estate Department website www.azre.gov. Broker Lennar Sales Corp. Lennar Arizona, Inc. dba Lennar Homes ROC# 232731, Lennar Arizona Construction, Inc. ROC# 2328129, Lennar Communities Development, Inc., ROC# 137295, US Home of Arizona Construction Company ROC# 065983, Greystone Construction, Inc. ROC# 256680. Copyright © 2019 Lennar Corporation. All rights reserved. Lennar, the Lennar logo, Everything's Included and the Everything's Included logo are U.S. registered service marks or service marks or service marks of Lennar Corporation and/or its subsidiaries. 7.31.19



Elevation C | Craftsman



Elevation D | Monterey



Elevation F | French Country

CITY OF PHOENIX

MAR 1 6 2021





Tradition at Horizon Floorplans

La Jolla | Plan 3624 | Approx. 2,615 sq.ft. 4 Bedroom | Loft | 3 Bath | 2-Bay Garage



CITY OF PHOENIX

MAR 1 6 2021

Planning & Development
Department



1026 E. Weatherby Way | Chandler, AZ 85286 | 800-864-1058 | Lennar.com



Plans and elevations are artist's renderings and may contain options which are not standard on all models. Lennar reserves the right to make changes to these floor plans, specifications, dimensions and elevations without prior notice. Stated dimensions and square footage are approximate and should not be used as representation of the home's precise or actual size. Any statement, verbal or written, regarding "under air" or "finished area" or any other description or modifier of the square footage size of any home is a shorthand description of the manner in which the square footage was estimated and should not be construed to indicate certainty. Renderings are conceptual in nature and merely an artist's rendition. These renderings are solely for illustrative purposes and should never be relied upon. Garage size may vary from home to home and may not accommodate all vehicles. No offer to sell or lease may be made or to purchase or lease may be accepted prior to issuance of an Arizona Public Report is available at the State Real Estate Department website www.azre.gov. Broker Lennar Sales Corp. Lennar Arizona, Inc. dba Lennar Homes ROC# 232731, Lennar Arizona Construction, Inc. ROC# 228129, Lennar Communities Development, Inc., ROC# 137295, US Home of Arizona Construction Company ROC# 065983, Greystone Construction, Inc. ROC# 256680. Copyright © 2019 Lennar Corporation. All rights reserved. Lennar, the Lennar logo, Everything's Included and the Everything's Included logo are U.S. registered service marks or service marks of Lennar Corporation and/or its subsidiaries. 7.31.19

Tradition at Horizon Elevation Renderings

Balboa | Plan 3626 | Approx. 2,720 sq.ft. 5 Bedroom | 3 Bath | 2-Bay Garage



Elevation C | Craftsman



Elevation F | French Country



Elevation K | Farmhouse

CITY OF PHOENIX

MAR 1 6 2021

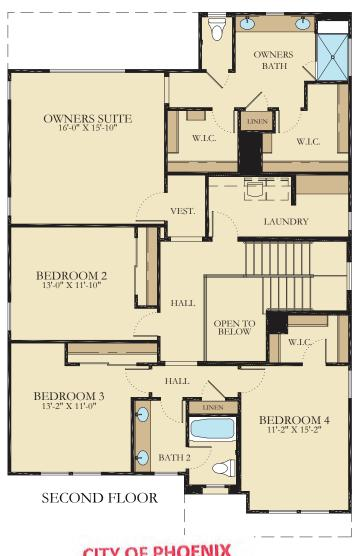




Tradition at Horizon Floorplans

Balboa | Plan 3626 | Approx. 2,720 sq.ft. 5 Bedroom | 3 Bath | 2-Bay Garage





CITY OF PHOENIX

MAR 1 6 2021

Planning & Development Department



1026 E. Weatherby Way | Chandler, AZ 85286 | 800-864-1058 | Lennar.com



Plans and elevations are artist's renderings and may contain options which are not standard on all models. Lennar reserves the right to make changes to these floor plans, specifications, dimensions and elevations without prior notice. Stated dimensions and square footage are approximate and should not be used as representation of the home's precise or actual size. Any statement, verbal or written, regarding "under air" or "finished area" or any other description or modifier of the square footage size of any home is a shorthand description of the manner in which the square footage was estimated and should not be construed to indicate certainty. Renderings are conceptual in nature and merely an artists rendition. These renderings are solely for illustrative purposes and should never be relied upon. Garage size may vary from home to home and may not accommodate all vehicles. No offer to sell or lease may be made or to purchase or lease may be accepted prior to issuance of an Arizona Public Report. A Public Report is available at the State Real Estate

Department website www.azre.gov. Broker Lennar Sales Corp. Lennar Arizona, Inc. dba Lennar Homes ROC# 232731, Lennar Arizona Construction, Inc. ROC# 228129, Lennar Communities Development,

Inc., ROC# 137295, US Home of Arizona Construction Company ROC# 065983, Greystone Construction, Inc. ROC# 256680. Copyright © 2019 Lennar Corporation. All rights reserved. Lennar, the Lennar logo,

Everything's Included and the Everything's Included logo are U.S. registered service marks or service marks of Lennar Corporation and/or its subsidiaries. 7.31.19

Wayfarer II | Plan 5579 | Approx. 2,163 sq. ft. 4 Bedrooms | 3 Baths 3-Bay Tandem Garage | RV Garage

PRELIMINARY



Elevation C







CITY OF PHOENIX

MAR 1 6 2021





Destiny at Arroyo Seco

Elevation Renderings

Wayfarer II | Plan 5579 | Approx. 2,163 sq. ft. 4 Bedrooms | 3 Baths

3-Bay Tandem Garage | RV Garage

PRELIMINARY



3315 N. 197th Lane | Buckeye, AZ 85396 | 800-864-1058 | Lennar.com



Plans and elevations are artist's renderings and may contain options which are not standard on all models. Lennar reserves the right to make changes to these floor plans, specifications, dimensions and elevations without prior notice. Stated dimensions and square footage are approximate and should not be used as representation of the home's precise or actual size. Any statement, verbal or written, regarding "under air" or "finished area" or any other description or modifier of the square footage size of any home is a shorthand description of the manner in which the square footage was estimated and should not be construed to indicate certainty. Renderings are conceptual in nature and merely an artist's rendition. These renderings are solely for illustrative purposes and should never be relied upon. Garage size may vary from home to home and may not accommodate all vehicles. No offer to sell or lease may be made or to purchase or lease may be accepted prior to issuance of an Arizona Public Report is available at the State Real Estate Department website www.azre.gov. Broker Lennar Sales Corp. Lennar Arizona, Inc. dba Lennar Homes ROC# 232731, Lennar Arizona Construction, Inc. ROC# 228129, Lennar Communities Development, Inc., ROC# 137295, US Home of Arizona Construction Company ROC# 065983, Greystone Construction, Inc. ROC# 256680. Copyright © 2019 Lennar Corporation. All rights reserved. Lennar, the Lennar logo, Everything's Included logo, NextGen and the NextGen logo are U.S. registered service marks or service marks of Lennar Corporation and/or its subsidiaries. 1.11.21


Outlander II | Plan 5581 | Approx. 2,296 sq. ft. 3 Bedrooms | Study | 2.5 Baths 3-Bay Tandem Garage | RV Garage

PRELIMINARY



Elevation D







CITY OF PHOENIX

MAR 1 6 2021





Outlander II | Plan 5581 | Approx. 2,296 sq. ft. 3 Bedrooms | Study | 2.5 Baths 3-Bay Tandem Garage | RV Garage

PRELIMINARY



CITY OF PHOENIX

MAR 1 6 2021

Planning & Development Department

3315 N. 197th Lane | Buckeye, AZ 85396 | 800-864-1058 | Lennar.com



Plans and elevations are artist's renderings and may contain options which are not standard on all models. Lennar reserves the right to make changes to these floor plans, specifications, dimensions and elevations Plans and elevations are artists renderings and may contain options which are not standard on all models. Lennar reserves the right to make changes to these floor plans, specifications, dimensions and elevations without prior notice. Stated dimensions and square footage are approximate and should not be used as representation of the home's precise or actual size. Any statement, verbal or written, regarding "under air" or "finished area" or any other description or modifier of the square footage size of any home is a shorthand description of the manner in which the square footage was estimated and should not be constructed to indicate certainty. Renderings are conceptual in nature and merely an artist's rendition. These renderings are solely for illustrative purposes and should never be relied upon. Garage size may vary from home to home and may not accommodate all vehicles. No offer to sell or lease may be made or to purchase or lease may be accepted prior to issuance of an Arizona Public Report. A Public Report is available at the State Real Estate Department website www.azre.gov. Broker Lennar Sales Corp. Lennar Arizona, Inc. dba Lennar Homes ROC# 232731, Lennar Arizona Construction, Inc. ROC# 228129, Lennar Communities Development, Inc., ROC# 137295, US Home of Arizona Construction Company ROC# 065983, Greystone Construction, Inc. ROC# 256680. . Copyright © 2019 Lennar Corporation. All rights reserved. Lennar, the Lennar logo, Everything's Included logo, NextGen and the NextGen logo are U.S. registered service marks or service marks of Lennar Corporation and/or its subsidiaries. 1.11.21

Explorer| Plan 5583 | Approx. 2,584 sq. ft. 4 Bedrooms | 3 Baths | 2-Bay Garage | RV Garage Main Home 1,910 sq. ft. | Private Living Suite 674 sq. ft.


PRELIMINARY



Elevation L







Asante 6 CITY OF PHOENIX

MAR 1 6 2021





Destiny at Arroyo Seco

Explorer| Plan 5583 | Approx. 2,584 sq. ft. 4 Bedrooms | 3 Baths | 2-Bay Garage | RV Garage Main Home 1,910 sq. ft. | Private Living Suite 674 sq. ft.

PRELIMINARY

New CAD for Arroyo Seco and Asante 6



AT PRIVATE LIVING SUITE





3315 N. 197th Lane | Buckeye, AZ 85396 | 800-864-1058 | Lennar.com

Planning & Development Department

AR

NG'S

E D°




Wayfarer | Plan 5679 | Approx. 2,231 sq. ft. 3 Bedrooms | Study | 3 Baths | 3-Bay Tandem Garage | RV Gar CITY OF PHOENIX

RELIMINARY

MAR 1 6 2021

Planning & Development



Elevation D



Elevation B Elevation C



Existing Asante RV 70s Freedom Series

Heritage Parcel 6 | 16433 W. Alameda Rd. | Surprise | 800-864-1058 | Lennar.com

Rolls from



LENNAR* Pursuant to the Fair Housing Act, this housing is intended for occupancy by at least one person 55 years of age or older per home. Plans and elevations are artist's renderings and may contain options which are not standard on all models. Lennar reserves the right to make changes to these floor plans, specifications, dimensions and elevations without prior notice. Stated dimensions and square footage are approximate and should not be used as representation of the home's precise or actual size. Any statement, verbal or written, regarding "under air" or "finished area" or any other description or modifier of the square footage size of any home is a shorthand description of the manner in which the square footage was estimated and should not be construed to indicate certainty. Renderings are conceptual in nature and merely an artist's rendition. These renderings are solely for illustrative purposes and should never be relied upon. Garage size may vary from home to home and may not accommodate all vehicles. No offer to sell or lease may be made or to purchase or lease may be accepted prior to issuance of an Arizona Public Report. A Public Report is available at the State Real Estate Department website www.azre.gov. Broker Lennar Sales Corp. Lennar Arizona, Inc. dba Lennar Homes ROC# 232731, Lennar Arizona Construction, Inc. ROC# 228129, Lennar Communities Development, Inc., ROC# 137295, US Home of Arizona Construction Company ROC# 065983, Greystone Construction, Inc. ROC# 256680. Copyright © 2020 Lennar Corporation. All rights reserved. Lennar, the Lennar logo, Everything's Included and the Everything's Included logo are U.S. registered service marks or service marks of Lennar Corporation and/or its subsidiaries. 12.18.20



Wayfarer | Plan 5679 | Approx. 2,231 sq. ft. 3 Bedrooms | Study | 3 Baths | 3-Bay Tandem Garage | RV Garage

PRELIMINARY





Outlander | Plan 5680 | Approx. 2,406 sq. ft. 3 Bedrooms | Study | 2.5 Baths | 3-Bay Tandem Garage | RV Gar

MAR 1 6 2021

CITY OF PHOENIX

Planning & Development
Department

PRELIMINARY



Elevation C





Rolls from
Existing Asante RV 70s
Freedom Series





Heritage Parcel 6 | 16433 W. Alameda Rd. | Surprise | 800-864-1058 | Lennar.com

Pursuant to the Fair Housing Act, this housing is intended for occupancy by at least one person 55 years of age or older per home. Plans and elevations are artist's renderings and may contain options which are not standard on all models. Lennar reserves the right to make changes to these floor plans, specifications, dimensions and elevations without prior notice. Stated dimensions and square footage are approximate and should not be used as representation of the home's precise or actual size. Any statement, verbal or written, regarding "under air" or "finished area" or any other description or modifier of the square footage size of any home is a shorthand description of the manner in which the square footage was estimated and should not be construed to indicate certainty. Renderings are conceptual in nature and merely an artist's rendition. These renderings are solely for illustrative purposes and should never be relied upon. Garage size may vary from home to home and may not accommodate all vehicles. No offer to sell or lease may be made or to purchase or lease may be accepted prior to issuance of an Arizona Public Report. A Public Report is available at the State Real Estate Department website www.azre.gov. Broker Lennar Sales Corp. Lennar Arizona, Inc. dba Lennar Homes ROC# 232731, Lennar Arizona Construction, Inc. ROC# 228129, Lennar Communities Development, Inc., ROC# 137295, US Home of Arizona Construction Company ROC# 065983, Greystone Construction, Inc. ROC# 256680. Copyright © 2020 Lennar Corporation. All rights reserved. Lennar, the Lennar logo, Everything's Included logo are U.S. registered service marks of Lennar Corporation and/or its subsidiaries. 12.18.20




Outlander | Plan 5680 | Approx. 2,406 sq. ft. 3 Bedrooms | Study | 2.5 Baths | 3-Bay Tandem Garage | RV Garage

PRELIMINARY




Explorer| Plan 5583 | Approx. 2,584 sq. ft. | 4 Bedrooms | 3 Baths | 2-Bay Garage | RV Garage Main Home 1,910 sq. ft. | Private Living Suite 674 sq. ft.

PRELIMINARY



Elevation L









Heritage Parcel 6 | 16433 W. Alameda Rd. | Surprise | 800-864-1058 | Lennar.com

Pursuant to the Fair Housing Act, this housing is intended for occupancy by at least one person 55 years of age or older per home. Plans and elevations are artist's renderings and may contain options which are not standard on all models. Lennar reserves the right to make changes to these floor plans, specifications, dimensions and elevations without prior notice. Stated dimensions and square footage are approximate and should not be used as representation of the home's precise or actual size. Any statement, verbal or written, regarding "under air" or "finished area" or any other description or modifier of the square footage size of any home is a shorthand description of the manner in which the square footage was estimated and should not be construed to indicate certainty. Renderings are conceptual in nature and merely an artist's rendition. These renderings are solely for illustrative purposes and should never be relied upon. Garage size may vary from home to home and may not accommodate all vehicles. No offer to sell or lease may be made or to purchase or lease may be accepted prior to issuance of an Arizona Public Report. A Public Report is available at the State Real Estate Department website www.azre.gov. Broker Lennar Sales Corp. Lennar Arizona, Inc. dba Lennar Homes ROC# 232731, Lennar Arizona Construction, Inc. ROC# 228129, Lennar Communities Development, Inc., ROC# 137295, US Home of Arizona Construction Company ROC# 065983, Greystone Construction, Inc. ROC# 256680. Copyright © 2020 Lennar Corporation. All rights reserved. Lennar, the Lennar logo, Everything's Included and the Everything's Included logo are U.S. registered service marks or service marks or service marks of Lennar Corporation and/or its subsidiaries. 12.18.20

Explorer| Plan 5583 | Approx. 2,584 sq. ft. | 4 Bedrooms | 3 Baths | 2-Bay Garage | RV Garage | Main Home 1,910 sq. ft. | Private Living Suite 674 sq. ft.

PRELIMINARY





OPT. GOURMET KITCHEN AT PRIVATE LIVING SUITE



CITY OF PHOENIX

MAR 1 6 2021



Destiny Dobbins Village Elevation Renderings

Explorer | Plan 5583 | Approx. 2,604 sq. ft. 4 Bedrooms | 3 Baths | 2-Bay Garage | RV Garage Main Home 1,936 sq. ft. | Private Living Suite 668 sq. ft.

PRELIMINARY



Elevation C | Craftsman



Elevation A | Spanish Colonial



Elevation I | Western Territorial

New for Dobbins Village

CITY OF PHOENIX

MAR 1 6 2021

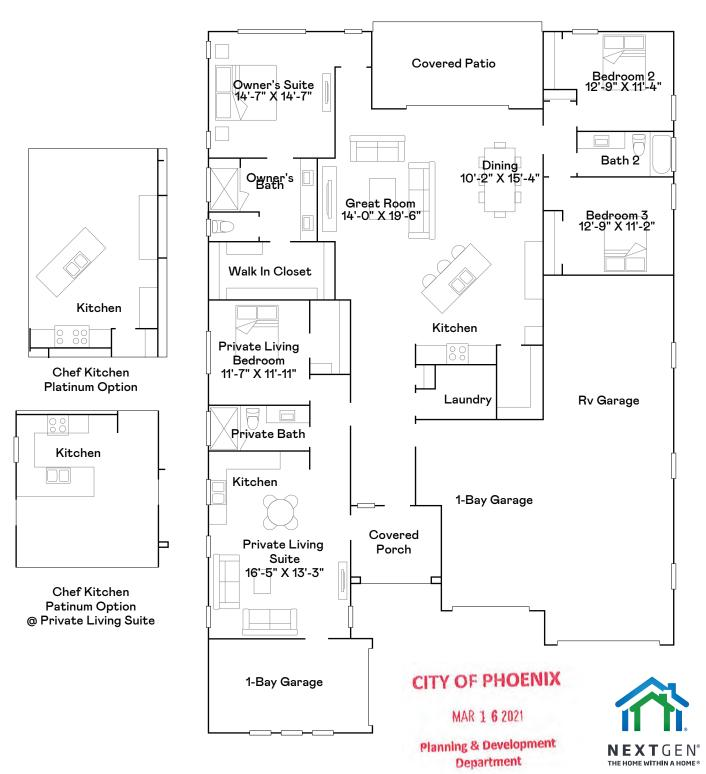




Destiny Dobbins Village Floorplans

Explorer | Plan 5583 | Approx. 2,604 sq. ft. 4 Bedrooms | 3 Baths | 2-Bay Garage | RV Garage Main Home 1,936 sq. ft. | Private Living Suite 668 sq. ft.

PRELIMINARY



4106 West La Mirada Dr. | Laveen, AZ 85339 | 800-864-1058 | Lennar.com



Plans and elevations are artist's renderings and may contain options which are not standard on all models. Lennar reserves the right to make changes to these floor plans, specifications, dimensions and elevations without prior notice. Stated dimensions and square footage are approximate and should not be used as representation of the home's precise or actual size. Any statement, verbal or written, regarding "under air" or "finished area" or any other description or modifier of the square footage size of any home is a shorthand description of the manner in which the square footage was estimated and should not be construed to indicate certainty. Renderings are conceptual in nature and merely an artist's rendition. These renderings are solely for illustrative purposes and should never be relied upon. Garage size may vary from home to home any not accommodate all vehicles. No offer to sell or lease may be made or to purchase or lease may be accepted prior to issuance of an Arizona Public Report: A Public Report: a valiable at the State Real Estate Department website www.azre.gov. Broker Lennar Sales Corp. Lennar Arizona, Inc. dba Lennar Homes ROC# 232731, Lennar Arizona Construction, Inc. ROC# 228129, Lennar Communities Development, Inc., ROC# 137295, US Home of Arizona Construction Company ROC# 065983, Greystone Construction, Inc. ROC# 256680. Copyright © 2021 Lennar Corporation. All rights reserved. Lennar, the Lennar logo, Everything's Included logo, NextGen and NextGen logo are U.S. registered service marks or service marks of Lennar Corporation and/or its subsidiaries. 1.5.21

Inspiration at Horizon

Oxnard | Plan 2016 | Approx. 1,732 sq.ft. 3 Bedroom | 2.5 Bath | 2-Bay Garage

Elevation Renderings



Elevation A | Spanish Colonial



Elevation B | Hacienda



Elevation C | Craftsman

CITY OF PHOENIX

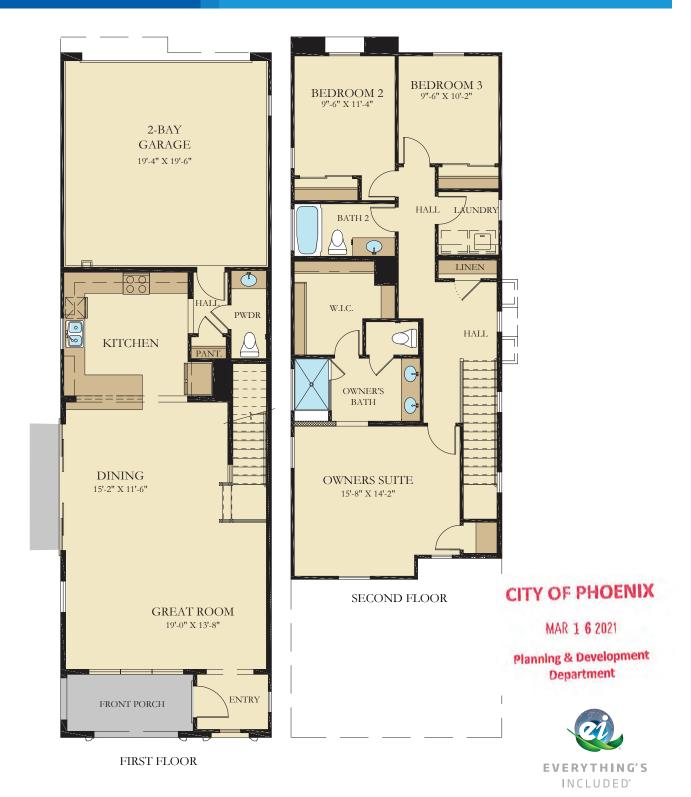
MAR 1 6 2021





Inspiration at Horizon Floorplans

Oxnard | Plan 2016 | Approx. 1,732 sq.ft. 3 Bedroom | 2.5 Bath | 2-Bay Garage



1882 S. Jesse Place | Chandler, AZ 85286 | 800-864-1058 | Lennar.com



Plans and elevations are artist's renderings and may contain options which are not standard on all models. Lennar reserves the right to make changes to these floor plans, specifications, dimensions and elevations without prior notice. Stated dimensions and square footage are approximate and should not be used as representation of the home's precise or actual size. Any statement, verbal or written, regarding "under air" or "finished area" or any other description or modifier of the square footage size of any home is a shorthand description of the manner in which the square footage was estimated and should not be construed to indicate certainty. Renderings are conceptual in nature and merely an artist's rendition. These renderings are solely for illustrative purposes and should never be relied upon. Garage size may vary from home to home and may not accommodate all vehicles. No offer to sell or lease may be made or to purchase or lease may be accepted prior to issuance of an Arizona Public Report is available at the State Real Estate Department website www.azre.gov. Broker Lennar Sales Corp. Lennar Arizona, Inc. dba Lennar Homes ROC# 232731, Lennar Arizona Construction, Inc. ROC# 238129, Lennar Communities Development, Inc., ROC# 137295, US Home of Arizona Construction Company ROC# 065983, Greystone Construction, Inc. ROC# 256680. Copyright © 2019 Lennar Corporation. All rights reserved. Lennar, the Lennar logo, Everything's Included and the Everything's Included logo are U.S. registered service marks or service marks of Lennar Corporation and/or its subsidiaries. 10.2.19

Lucia | Plan 2019 | Approx. 1,974 sq.ft. 3 Bedroom | 2.5 Bath | 2-Bay Garage



Elevation B | Hacienda



Elevation C | Craftsman



Elevation E | Tuscan

CITY OF PHOENIX

MAR 1 6 2021





Inspiration at Horizon Floorplans

Lucia | Plan 2019 | Approx. 1,974 sq.ft. 3 Bedroom | 2.5 Bath | 2-Bay Garage







CITY OF PHOENIX

MAR 1 6 2021

Planning & Development Department



1882 S. Jesse Place | Chandler, AZ 85286 | 800-864-1058 | Lennar.com



Plans and elevations are artist's renderings and may contain options which are not standard on all models. Lennar reserves the right to make changes to these floor plans, specifications, dimensions and elevations without prior notice. Stated dimensions and square footage are approximate and should not be used as representation of the home's precise or actual size. Any statement, verbal or written, regarding "under air" or "finished area" or any other description or modifier of the square footage size of any home is a shorthand description of the manner in which the square footage was estimated and should not be construed to indicate certainty. Renderings are conceptual in nature and merely an artists rendition. These renderings are solely for illustrative purposes and should never herelied upon. Garage size may vary from home to home and may not accommodate all vehicles. No offer to sell or lease may be made or to purchase or lease may be accepted prior to issuance of an Arizona Public Report. A Public Report is available at the State Real Estate pepartment website www.azre.gov. Broker Lennar Sales Corp. Lennar Arizona, Inc. dba Lennar Homes ROC# 232731, Lennar Arizona Construction, Inc. ROC# 228129, Lennar Communities Development, Inc., ROC# 137295, US Home of Arizona Construction Company ROC# 065983, Greystone Construction, Inc. ROC# 256680. Copyright © 2019 Lennar Corporation. All rights reserved. Lennar, the Lennar logo, Everything's Included and the Everything's Included logo are U.S. registered service marks or service marks of Lennar Corporation and/or its subsidiaries. 10.2.19

Inspiration at Horizon

Windsor | Plan 2020 | Approx. 2,078 sq.ft. 4 Bedroom | 3.5 Bath | 2-Bay Garage

Elevation Renderings



Elevation A | Spanish



Elevation B | Hacienda



Elevation D | Monterey

CITY OF PHOENIX

MAR 1 6 2021



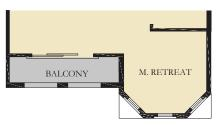


Inspiration at Horizon

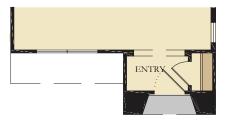
Windsor | Plan 2020 | Approx. 2,078 sq.ft. 4 Bedroom | 3.5 Bath | 2-Bay Garage








SECOND FLOOR "A"



FIRST FLOOR "A"



FIRST FLOOR "B"

CITY OF PHOENIX

MAR 1 6 2021

Planning & Development Department



1882 S. Jesse Place | Chandler, AZ 85286 | 800-864-1058 | Lennar.com



Plans and elevations are artist's renderings and may contain options which are not standard on all models. Lennar reserves the right to make changes to these floor plans, specifications, dimensions and elevations without prior notice. Stated dimensions and square footage are approximate and should not be used as representation of the home's precise or actual size. Any statement, verbal or written, regarding "under air" or "finished area" or any other description or modifier of the square footage size of any home is a shorthand description of the manner in which the square footage was estimated and should not be construed to indicate certainty. Renderings are conceptual in nature and merely an artists rendition. These renderings are solely for illustrative purposes and should never herelied upon. Garage size may vary from home to home and may not accommodate all vehicles. No offer to sell or lease may be made or to purchase or lease may be accepted prior to issuance of an Arizona Public Report. A Public Report is available at the State Real Estate pepartment website www.azre.gov. Broker Lennar Sales Corp. Lennar Arizona, Inc. dba Lennar Homes ROC# 232731, Lennar Arizona Construction, Inc. ROC# 228129, Lennar Communities Development, Inc., ROC# 137295, US Home of Arizona Construction Company ROC# 065983, Greystone Construction, Inc. ROC# 256680. Copyright © 2019 Lennar Corporation. All rights reserved. Lennar, the Lennar logo, Everything's Included and the Everything's Included logo are U.S. registered service marks or service marks of Lennar Corporation and/or its subsidiaries. 10.2.19

From: <u>Joanne Fimbres</u>
To: <u>Sarah Stockham</u>

Subject: Fwd: New REZONING Case File: Z-19-G-00-5 Algodón PUD / PCD - Major Amendment - 2nd Submittal (Area

generally bounded by 91st Avenue to 99th Avenue, Thomas Road to Campbell Avenue)

Date: Monday, June 28, 2021 12:45:24 PM

Good Afternoon Sarah,

I would like to take this opportunity to submit a comment in support of the Algodon Center rezoning and proposed plans for the land.

The Pendergast Elementary School District is in support of the proposed residential plans for the development of these parcels. Our District is a great partner in working closely with the City of Phoenix and the City Council members in support of our community and its families. The rezoning and development of this land will provide the growth and stimulation of this community and those surrounding it. As an educational partner, we look forward to welcoming the families that will reside in the proposed homes (single and multi-family). As s continued supporter, we look forward to future communication, rezoning approval, and collaboration between our District and the City of Phoenix.

Thank you,

Joanne Fimbres, MBA

Chief Financial Officer

3802 N. 91st Avenue, Phoenix, AZ 85037

Office - (623) 772-2220 Fax - (623)877-3717 ifimbres@pesd92.org



This email (and any attachments) may contain PRIVILEGED OR CONFIDENTIAL information and is intended only for the use of the specific individual(s) to whom it is addressed. If you have received this email in error, please immediately notify the person named above by reply email, and then delete the original email.

Although this email and any attachments are believed to be free of any virus or other defects that might