

Staff Report: Z-21-18-8 May 31, 2018

South Mountain <u>Village Planning</u> Committee Hearing Date:	June 12, 2018
Planning Commission Hearing Date:	August 2, 2018
Request From:	<u>S-1</u> (5.02 acres)
Request To:	<u>R1-6</u> (5.02 acres)
Proposed Use:	Single-family residential
Location:	Approximately 320 feet east of the northeast corner of 41st Street and Southern Avenue
Owner/Applicant:	Queen E Land, LLC
Representative:	Nick Labadie, Rose Law Group, PC
Staff Recommendation:	Approval, subject to stipulations

G	eneral Plan Confor	mity	
General Plan Land Use Designation	Residential 3.5 to 5	dwelling u	nits per acre
Street Map Classification	Southern Avenue	Arterial	40 feet north half street

CONNECT PEOPLE AND PLACES; OPPORTUNITY SITES; LAND USE PRINCIPLE: Support reasonable levels of increased intensity, respectful of local conditions and surrounding neighborhoods.

The proposal is consistent with the scale and character of existing residential development in the surrounding area.

CELEBRATE OUR DIVERSE COMMUNITIES & NEIGHBORHOODS; CLEAN NEIGHBORHOODS; LAND USE PRINCIPLE: Facilitate the acquisition of vacant, underutilized and blighted parcels for appropriate redevelopment, compatible with the adjacent neighborhood character and adopted area plans.

The proposal would allow the development of an underutilized parcel with single-family residential housing compatible with the land use pattern and character of the surrounding area.

Applicable Plans, Overlays, and Initiatives

Complete Streets Guiding Principles

See Background Item #9.

Tree and Shade Master Plan See Background Item #8 and #10.

Surround	ing Land Uses	/Zoning
	Zoning	Land Use
On Site	S-1	Vacant
North	S-1	Vacant
South (across Southern Avenue)	R1-6	Single-family residential
East	R-2	Single-family residential
West	R1-8	Single-family residential

	1-6 Single-Family Residential d Residential Development O	ption)
<u>Standards</u>	Requirements	Provisions on the Proposed Site Plan
Gross Acreage	-	5.02 acres
Total Number of Units	-	24
Dwelling Unit Density (units/gross acre)	5.5; 6.5 with bonus	Met – 4.78
Minimum Lot Width	Minimum 45 feet	Met – Minimum 45 feet
Minimum Lot Depth	None, except 110 feet adjacent to freeway or arterial	Met – None less than 111 feet
Lot Coverage	Primary structure, not including attached shade structures: 40% Total: 50%	Met – Primary structure, not including attached shade structures: 40% Total: 50%
Maximum Building Height	2 stories and 30 feet (except that 3 stories not exceeding 30 feet are permitted when approved by the design advisor for demonstrating enhanced architecture)	Met - 2 stories and 30 feet

<u>Standards</u>	<u>Requirements</u>	Provisions on the Proposed Site Plan
Perimeter Standards		
Perimeter Building Setbacks	Street: 15 feet, in addition to landscape setback Rear: 15 feet (1-story) and 20 feet (2-story) Side: 10 feet (1-story) and 15 feet (2-story)	Met – Street: 15 feet Rear: 15 feet (1-story) and 20 feet (2-story) Side: 10 feet (1-story) and 15 feet (2-story)
Perimeter Landscape Setbacks	15 feet average, 10 feet minimum (Does not apply to lots fronting onto perimeter streets)	Met – 15 feet
Common Area	Minimum 5% of gross area	Met – 6.7%

Background/Issues/Analysis

SUBJECT SITE (REQUEST)

 This request is to rezone 5.02 acres located approximately 320 feet east of the northeast corner of 41st Street and Southern Avenue from S-1 (Ranch or Farm Residence District) to R1-6 (Single-Family Residence District) to allow single-family residential.

GENERAL PLAN

2. The subject site is designated Residential 3.5 to 5 dwelling units per acre on the General Plan Land Use Map. The request for R1-6 single-family zoning is consistent with the General Plan Land Use Designation.



Source: City of Phoenix Planning and Development Department

Staff Report: Z-21-18-8 May 31, 2018 Page 4 of 8

ZONING AND LAND USE

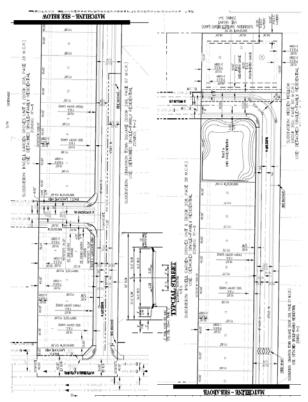
- 3. The subject site is a vacant lot zoned S-1 (Ranch or Farm Residence District).
 - Adjacent to the subject site to the north is a vacant lot zoned S-1 (Ranch or Farm Residence District).
 - Adjacent to the subject site to the east are single-family homes zoned R-2 (Multifamily Residence District).
 - South of the subject site, across Southern Avenue, are single-family homes zoned R1-6 (Single-Family Residence District).
 - Adjacent to the subject site to the west are single-family homes zoned R1-8 (Single-Family Residence District).

SITE PLAN & ELEVATIONS

4. The conceptual site plan proposes 24 single-family residential lots for a density of 4.78 dwelling units per acre. The average lot size is 45 feet in width and approximately 112 feet in depth. The R1-6 zoning district permits single-family residential homes at a maximum height of two stories and 30 feet. Three stories, not exceeding 30 feet, is permitted when approved by the design advisor for demonstrating enhanced architecture.



Source: City of Phoenix Planning and Development Department



Source: Conceptual Site Plan provided by applicant

5. The street layout includes a key access point from Southern Avenue. In addition, there are street connections to the west from Sunland Avenue and Huntington Drive. In order to maintain the connections to the surrounding area, staff has included a stipulation regarding specific conformance to these street connections that are shown on the proposed site plan. This is addressed in Stipulation #1.

In addition, the connections to the existing street network are also provisions addressed in the City of Phoenix Subdivision Ordinance.

- The proposed development, as stipulated, includes a detached sidewalk along Southern avenue in addition to a concentration of open space in the northern portion of the site. These provisions will provide the infrastructure to create a healthier and safer neighborhood for residents.
- 7. The applicant did submit conceptual elevations with the proposal. However, staff stipulations do not require general conformance to these elevations because the property is subject to the Single-Family Design Review process and the elevations do not exceed the design requirements of this process.

Single-Family Design Review is required for all single-family detached developments where 10 percent or more of the lots are equal to or less than 65 feet in width. The design guidelines evaluated in this review address building elements including, but not limited to, buildings' relationship to the street, driveway orientation, street orientation, housing diversity, color diversity, roof diversity, building materials, plant palettes, exterior detailing, and garage treatment.

TREE AND SHADE MASTER PLAN & COMPLETE STREETS GUIDING PRINCIPLES

- 8. The Tree & Shade Master Plan has a goal of treating the urban forest as infrastructure to ensure that trees are an integral part of the City's planning and development process. Toward that end, staff stipulations require that sidewalks along Southern Avenue be detached with a minimum five-foot wide landscaped strip located between the sidewalk and back of curb and be planted with the required trees. This is addressed in Stipulation #2.
- 9. As stipulated, the design is consistent with the City Council adopted Guiding Principles for Complete Streets, one tenet of which is to make Phoenix more walkable. The stipulations are intended to provide a safe and inviting pedestrian environment that encourages walkability and thermal comfort.
- 10. The common open space and retention is located on the northern part of the subject site. To ensure that the common open space includes shade for residents, staff has recommended a stipulation that a minimum of 25 percent of the open space shall be shaded using trees or structures. This is addressed in Stipulations #3.

COMMUNITY INPUT

11. Staff has received five letters for this rezoning case, both in support and opposition. One letter that supports the rezoning noted that single-family residential is appropriate for the location and are supportive of the investment for this infill site. The four letters that are opposed to this rezoning case have concerns about 2-story homes in this area and additional traffic caused by the street connections on Sunland Avenue and Huntington Drive. Others also noted concerns about noise and dust disturbances from developing the vacant lot.

INTERDEPARTMENTAL COMMENTS

- 12. The Phoenix Fire Department indicated that they do not anticipate problems with this case and that the site and/or buildings shall comply with the Phoenix Fire Code.
- 13. Floodplain Management indicated that the parcel is not in a Special Flood Hazard Area (SFHA), but is located in a Shaded Zone X, on panel 2240 L of the Flood Insurance Rate Maps (FIRM) dated February 10, 2017.
- 14. The Parks and Recreation Department does not have any trail or trail easement comments.
- 15. The Street Transportation Department requires the developer to dedicate 50 feet of right-of-way for 41st Place, Huntington Drive, and Sunland Avenue and provide ADA-compliant street improvements. In addition, there must be a 10-foot sidewalk easement dedicated on the north side of Southern Avenue and a right-of-way radius dedicated at the northeast and northwest corners of 41st Place and Southern Avenue. These are addressed in Stipulations #4 through #8.
- 16. The Water Services Department indicated that the site is surrounded with existing water and sewer mains that can potentially serve the development.
- 17. The Public Transit Department has no concerns regarding the request.
- 18. The Aviation Department has provided comments regarding this request. The property is in the Public Airport Disclosure area. This area may be subject to overflights of aircraft operating at the Airport. People are often irritated by repeated overflights regardless of the actual sound level at the overflight site. Therefore, a Notice to Prospective Purchasers, which follows policy regarding properties in the City of Phoenix underlying the flight patterns of Phoenix Sky Harbor International Airport, is required. This is addressed in Stipulation #9.

OTHER

19. No known archaeological work is necessary for this project. In the event archaeological materials are encountered during construction, all ground disturbing activities must cease within 33-foot radius of the discovery and the City of Phoenix Archaeology Office must be notified immediately and allowed time to properly assess the materials. This is

addressed in Stipulation #10.

20. Development and use of the site is subject to all applicable codes and ordinances. Zoning approval does not negate other ordinance requirements. Other formal actions such as, but not limited to, zoning adjustments and abandonment may be required.

Findings

- 1. The proposal is consistent with the General Plan Land Use Map designation of Residential 3.5 to 5 dwelling units per acre.
- 2. The proposed development will enhance a vacant lot that is currently underutilized.
- 3. As stipulated, the proposal is consistent with the character of existing development in the surrounding area.

Stipulations

- 1. The development shall be in general conformance with the site plan date stamped March 22, 2018 with specific regard to maintaining vehicular access to the adjacent subdivision to the west by connecting to Sunland Avenue and Huntington Drive, as approved by the Planning and Development Department.
- 2. The sidewalk along the Southern Avenue frontage shall be detached with a minimum five-foot wide landscaped strip located between the sidewalk and back of curb and required trees be planted on both sides of the sidewalk, as approved by the Planning and Development Department.
- 3. A minimum 25 percent of the required open space shall be shaded using trees or structures, as approved by the Planning and Development Department.
- 4. Right-of-way totaling 50 feet shall be dedicated for 41st Place, as approved by the Planning and Development Department.
- 5. Right-of-way totaling 50 feet shall be dedicated for Huntington Drive and Sunland Avenue between the existing street to 41st Place, as approved by the Planning and Development Department.
- 6. A 10-foot sidewalk easement shall be dedicated on the north side of Southern Avenue.
- 7. A 20-foot right-of-way radius shall be dedicated at the northeast and northwest corners of 41st Place and Southern Avenue.

Staff Report: Z-21-18-8 May 31, 2018 Page 8 of 8

- 8. The developer shall construct all streets within and adjacent to the development with paving, curb, gutter, sidewalk, curb ramps, streetlights, median islands, landscaping and other incidentals as per plans approved by the Planning and Development Department. All improvements shall comply with all ADA accessibility standards.
- 9. The property owner shall record a Notice to Prospective Purchasers of Proximity to Airport in order to disclose the existence, and operational characteristics of Phoenix Sky Harbor International Airport (PHX) to future owners or tenants of the property. The form and content of such documents shall be according to the templates and instructions provided which have been viewed and approved by the City Attorney.
- 10. In the event archaeological materials are encountered during construction, the developer shall immediately cease all ground-disturbing activities within a 33-foot radius of the discovery, notify the City Archaeologist, and allow time for the Archaeology Office to properly assess the materials.

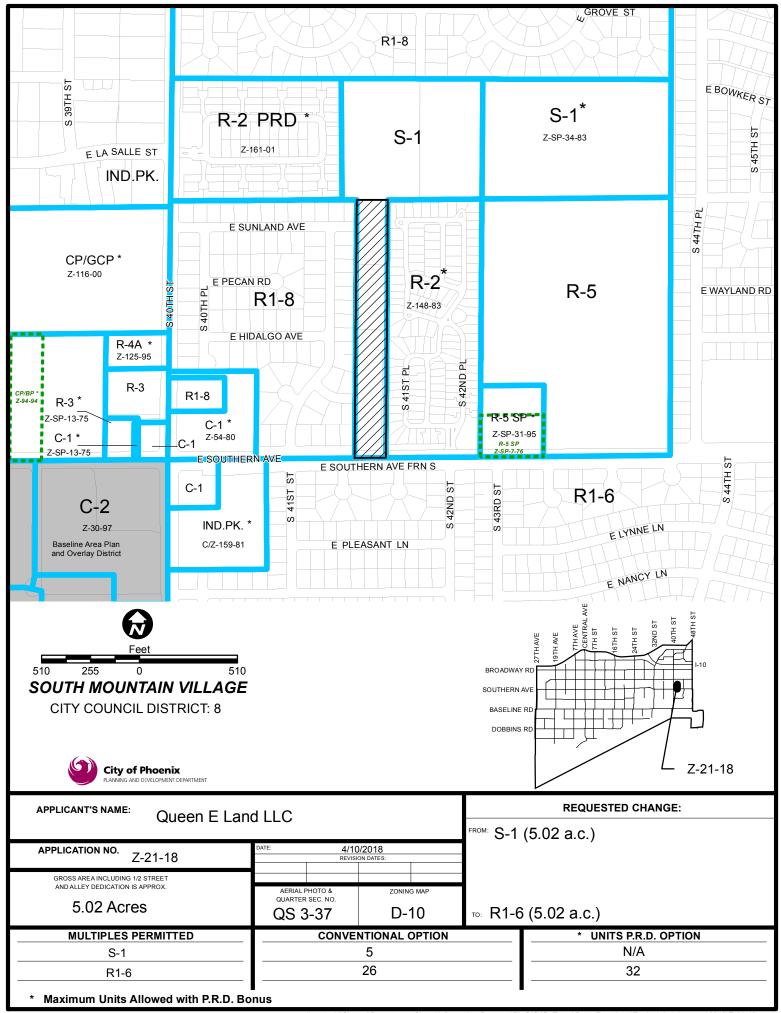
<u>Writer</u>

Hannah Bleam May 31, 2018

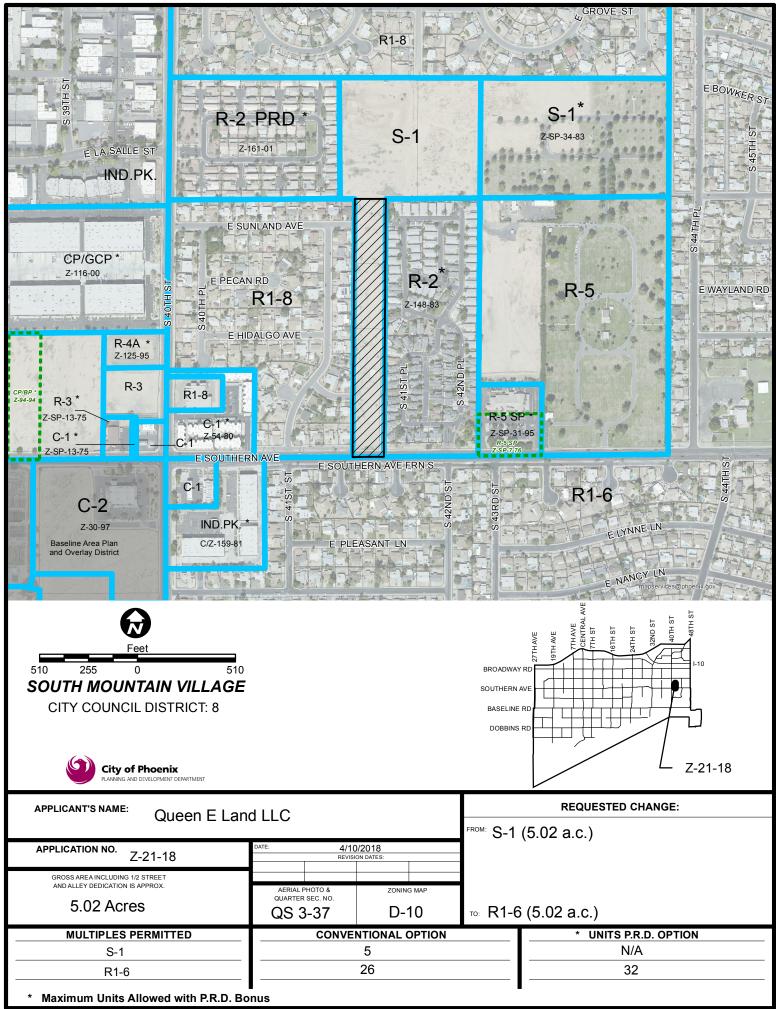
Team Leader Samantha Keating

Exhibits

Sketch Map Aerial Site Plan date stamped March 22, 2018 Elevations date stamped March 22, 2018 (6 pages)

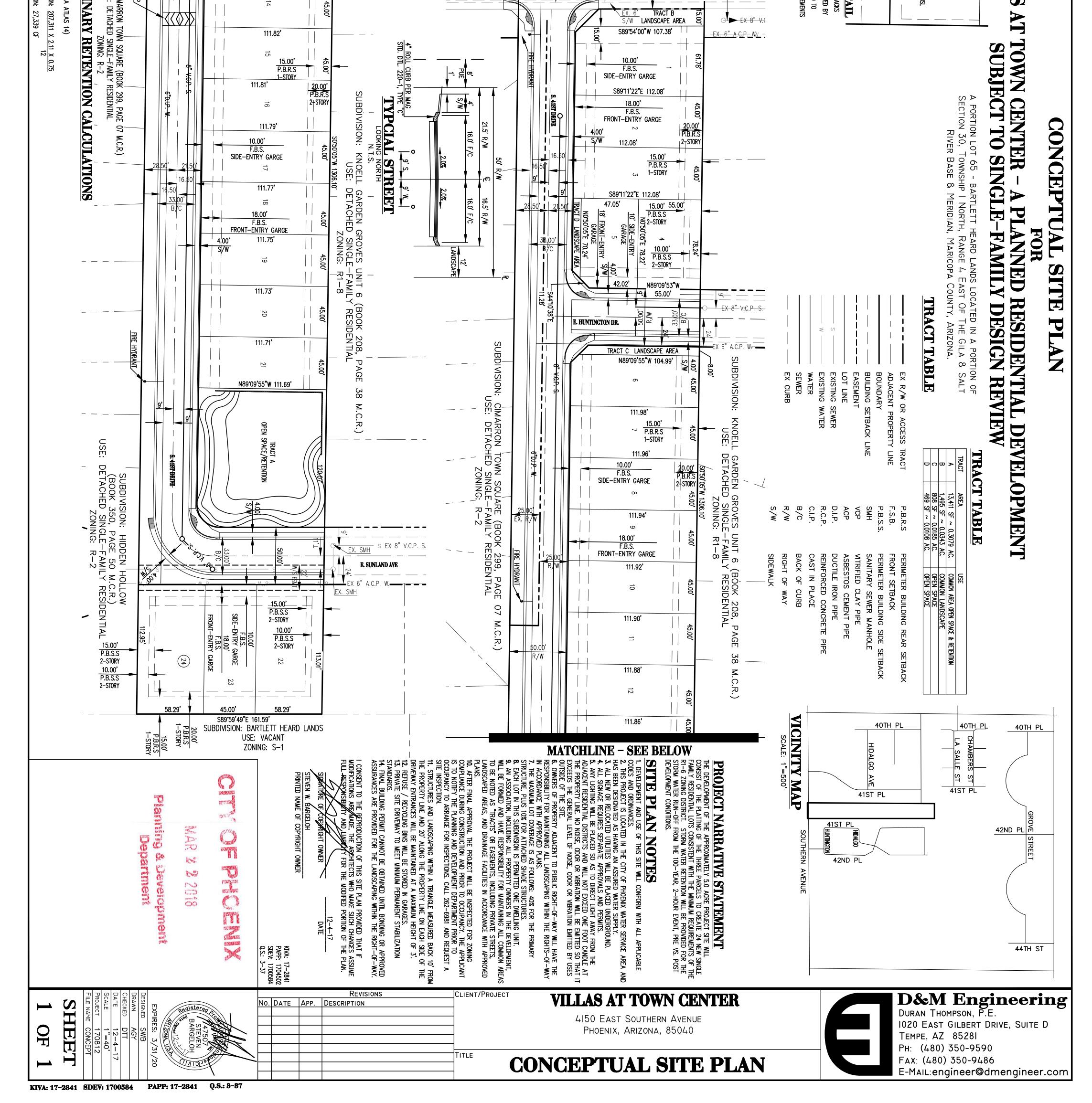


\\one\pdd\Shared\Department Share\Information Systems\PL GIS\IS_Team\Core_Functions\Zoning\sketch_maps\2018\Z-21-18.mxd



[\]lone\pdd\Shared\Department Share\Information Systems\PL GIS\IS_Team\Core_Functions\Zoning\sketch_maps\2018\Z-21-18.mxd

AREA: 207,311 SF DEPTH: 2.11" (NOAA ATL POST-DEV C: 0.75 REQUIRED RETENTION: <u>20</u> REQUIRED RETENTION: 27		Perimeter common: trees spaced a maximum of 20 to 30 feet on center (based on species) or in equivalent groupings, and 5 shrubs per tree	Perimeter common: Trees spaced a maximum of 20 to 30 feet on center (based on species) or in equivalent groupings, and 5 shrubs per tree	LANDSCAPE STANDARDS
PRELIMINA		COMMOM RETENTION	ORDINANCE REQUIREMENTS	ON-LOT AND COMMON RETENTION
SUBDIVISION: CIMARR(Public Street	C STREET OR I	STREET STANDARDS
		DEVELOPMENT REVIEW PER SECTION 507, AND SUBDIVISION TO CREATE 4 OR MORE LOTS	DEVELOPMENT REVIEW PER SECTION 507, AND SUBDIVISION TO CREATE 4 OR MORE LOTS	REQUIRED REVIEW
50.00' R/W	M	SINGLE-FAMILY DETACHED	SINGLE-FAMILY DETACHED	ALLOWED USES
	ATC	PRIMARY STRUCTURE, NOT INCLUDING ATTACHED SHADE STRUCTURES: 40% TOTAL: 50% (PRD SPECIFIC CALCULATION)	PRIMARY STRUCTURE, NOT INCLUDING ATTACHED SHADE STRUCTURES: 40% TOTAL: 50% (PRD SPECIFIC CALCULATION)	LOT COVERAGE
	HI	14,688 SF~6.7%	5% GROSS AREA (13,530 SF)	COMMON AREAS
1	INE – SI	ories and 30'	NSTR/	MAX. HEIGHT
LE AD 13 111.84'	EE AR	FOR LOTS <60': 2 CAR WIDTHS FOR LOTS <u>></u> 60' TO 70': 3 CAR WIDTHS FOR LOTS >70': NO MAXIMUM	For Lots <60': 2 Car widths for Lots \geq 60' to 70': 3 car widths for Lots >70': No maximum	MAX. GARAGE WIDTH
	SOVE	'SW FOR I 10' FROM ED GARA	/SW FOR FRONT-LOADED 10' FROM P/L FOR 10 GARAGES	MIN. GARAGE SETBACK
45 00' 45 00'	<u> </u>			MIN. BLDG. SEPARATION
		Front: 10' Street Side: 10' Rear: None Side: None	Front: 10' Street Side: 10' Rear: None Side: None (Est. by Building Code)	MIN. INTERIOR BLDG. SETBACKS
	<u> </u>	15' AVERAGE, 10 MINIMUM DOES NOT APPLY TO LOT FRONTING STREETS	15' AVERAGE, 10'MINIMUM DOES NOT APPLY TO LOT FRONTING STREETS	COMMON LANDSCAPE SETBACK
 		<u>Street</u> (Front/Rear/ REAR: 15' (SIDE: 10' (1	STREET (FRONT/REAR/SIDE): 15' IN ADDITION TO LANDSCAPE SETBACK REAR: 15' (1-STORY), 20' (2-STORY) SIDE: 10' (1-STORY), 15' (2-STORY)	MINIMUM PERIMETER BLDG. SETBACKS
		4.8	3.5 W/ BONUS	UWELLING UNIT DENSITY (UNITS/GROSS ACRE)
- s - <u>-</u> s - - <u>EX-54</u> ° R <u>EX-12° (</u> 	<u> </u>	NONE, EXCEPT 110' ADJACENT TO FREEWAY OR ARTERIAL	NONE, EXCEPT 110' ADJACENT TO FREEWAY OR ARTERIAL	LOT DEP
0.0		45' MINIMUM	45' MINIMUM	MINIMUM LOT WDTH (IN THE EVENT OF HORIZONTAL PROPERTY REGIMES, "LOT" SHALL REFER TO THE WIDTH OF THE STRUCTURE AND EXCLUSIVE USE AREA)
10" \ -27" EX B/C		PROPOSED	PLANNED RESIDENTIAL DEVELOPMENT	STANDAR
V.C.P. S. V.C.P. S. SOU1 w		DETACHED MENT (PRD)	R1-6 TABLE A, SINGLE-FAMILY, PLANNED RESIDENTIAL DEVELOP	R1-6
<u>.</u> 9				EXCEPT THE WEST SS FEET THERE
S AVENUE EX. 6" V.C.&G. W EX. 6' TR	L∎œ	GRAPHIC SCALE 20 0 20 40	I HALF OF THE WEST HALF OF THE EAST HALF , OF BARTLETT HEARD LANDS, ACCORDING TO FFICE OF THE COUNTY RECORDER OF MARICOPA	DING THE N CORDE
S 40.00 ACT B 5		PS,	JTH HALF OF THE NORTH HALF OF THE WEST E EAST HALF OF LOT 65, OF BARTLETT HEARD T OF RECORD IN THE OFFICE OF THE COUNTY Y, ARIZONA, RECORDED IN BOOK 13 OF MAPS,	THE WEST 33 FEET OF THE SOUTH HALF OF THE EAST HALF OF THE E LANDS, ACCORDING TO THE PLAT (RECORDER OF MARICOPA COUNTY, PAGE 35.
S × S × Sono6'00"F ₩		Ϋ́, Ϋ́	WEST HALF OF THE EAST HALF OF THE EAST HALF HEARD LANDS, ACCORDING TO THE PLAT OF RECORD DUNTY RECORDER OF MARICOPA COUNTY, ARIZONA, MAPS, PAGE 35. WEST HALF OF THE EAST HALF OF THE EAST HALF OF THE CENTER LINE OF SOUTHERN AVENUE.	THE CONFILETT F
Minimum Fire Code Require Ation	e mth Separ	FOR	RTH HALF OF THE WEST HALF OF THE EAST HALF 65, OF BARTLETT HEARD LANDS, ACCORDING TO OFFICE OF THE COUNTY RECORDER OF MARICOPA IN BOOK 13 OF MAPS, PAGE 35.	HALF OF THE NO ST HALF OF LOT F RECORD IN THE ZONA, RECORDED
SETBACK DETAIL Perimeter and garage setbacks cated exceed minimum allowed by	FOR P	1. SEE SITE PLAN 2. SIDE SETBACKS 2. FILE 7 JUNIOR OF SU	TION	
۲ 25.00'				
STREET-SIDE	BSL ST	AC. ~ 32 UNITS	217,850 S.F., 5.0 AC. 207,311 S.F., 4.76 AC. S-1 R1-6 - SINGLE-FAMILY (PRD) VACANT 123-16-001D/E/F 3-37 24 OR 4.8 D.U./AC 5.5 D.U./AC. ~ 27 LOTS OR MITH BONUS 6.5 D.U./A Y <u>×</u> N	NING ONING ORS PARCEL NO = CTION - FR OF LOTS - Y ALLOWED - HOPOSED -
				SITE DATA
VILLAS /		LOH DRIVE, SUITE D	OPER/OWNER LC THAN S. LEVINE LBACK ROAD, STE 801 1000CMAIL COM LOGGMAIL COM LD & M ENGINEERING ATTN: STEVE BARGELOH 1000CMAIL COM LD & M ENGINEERING ATTN: STEVE BARGELOH 1020 EAST GLBERT DRIVE, TEMPE, AZ 85281 (480) 350–9590	QUEEN E LAND, LLC ATTN: MR. JONATHAN S. LEVINE 3219 EAST CAMELBACK ROAD, STE PHOENIX, AZ 85018 (480) 203-5510 COLUMBUSCAPITAL DOCMAIL COM



Planning & Development Department

MAR 22 2018

CITY OF PHOENIX



Planning & Development Department

CITY OF PHOENIX MAR 2.2 2018



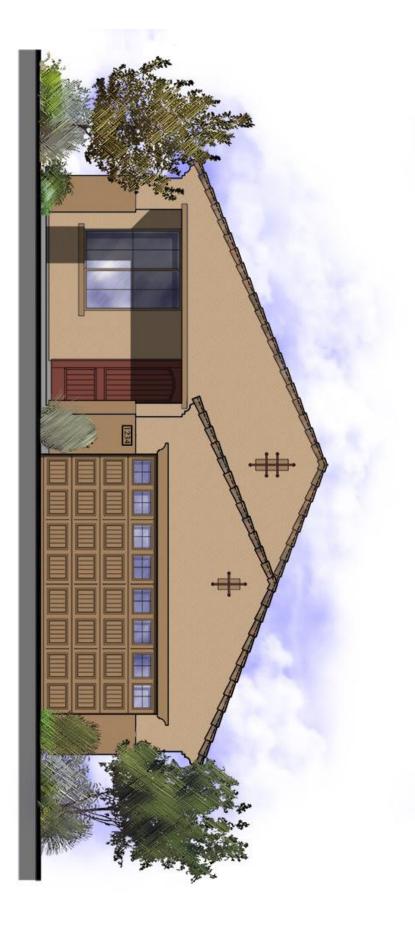


Planning & Development Department

CITY OF PHOENIX









CITY OF PHOENIX MAR 2.2 2018