

Staff Report: Z-22-21-8July 7, 2021

Laveen Village Planning Committee July 12, 2021

Meeting Date

Planning Commission Hearing Date August 5, 2021

Request From: S-1 (Ranch or Farm Residence) (0.67 acres),

S-1 (Approved C-1 PCD) (Ranch or Farm Residence, Approved Neighborhood Retail, Planned Community District) (0.62 acres), and S-1 (Approved R1-8 PCD) (Ranch or Farm Residence, Approved Single-Family Residence District, Planned Community District) (3.97

acres)

Request To: R-3 (Multifamily Residence District) (5.26)

acres)

Proposed Use Multifamily residential development

Location Approximately 375 feet east of the northeast

corner of 59th Avenue and Elliot Road

Owner AMED Partners, LLC

Applicant Isola Elliot, LLC

RepresentativeBenjamin Tate, Withey Morris, PLC **Staff Recommendation**Approval, subject to stipulations

General Plan Conformity			
General Plan Land Use Map Designation		Residential 3.5 to 5 dwelling units per acre	
Street Map Classification	Elliott Road	Collector	33-foot north half street

July 7, 2021 Page 2 of 14

CELEBRATE OUR DIVERSE COMMUNITIES AND NEIGHBORHOODS CORE VALUE; CERTAINTY AND CHARACTER; DESIGN PRINCIPLE: Protect and enhance the character of each neighborhood and its various housing lifestyles through new development that is compatible in scale, design, and appearance.

The proposal provides a multifamily development which will buffer lower density uses to the east from the commercial and transportation corridor along the Loop 202 South Mountain Freeway alignment. As stipulated, the development will be compatible in character and scale to the surrounding area.

CONNECT PEOPLE AND PLACES CORE VALUE; CORES, CENTERS & CORRIDORS, LAND USE PRINCIPLE: Locate land uses with the greatest height and most intense uses within village cores, centers and corridors based on village character, land use needs, and transportation system capacity.

The subject site is in close proximity to the Loop 202 South Mountain Freeway, which was recently completed. The close proximity to the subject site ensures that traffic and activity is concentrated along the transportation corridor.

BUILD THE SUSTAINABLE DESERT CITY CORE VALUE; TREES AND SHADE; DESIGN PRINCIPLE: Integrate trees and shade into the design of new development and redevelopment projects throughout Phoenix.

The development, as stipulated, will provide robust tree shade cover along Elliott Road, with minimum tree planting sizes that exceed landscaping requirements of the Zoning Ordinance. The trees shall be planted to provide a thermally comfortable environment for pedestrians and alternative transportation users along the sidewalk and the multiuse trail

Applicable Plans, Overlays, and Initiatives

Laveen Southwest Growth Study – See Background Item No. 5.

Housing Phoenix Plan – See Background Item No. 8.

Tree and Shade Master Plan - See Background Item No. 9.

Complete Streets Guiding Principles - See Background Item No. 10.

Comprehensive Bicycle Master Plan – See Background Item No. 11.

Zero Waste PHX – See Background Item No. 12.

July 7, 2021 Page 3 of 14

Surrounding Land Uses/Zoning			
	Land Use	Zoning	
On Site	Agricultural Land	S-1, S-1 (Approved C-1 PCD), S-1 (Approved R1-8 PCD)	
North	Agricultural Land	R-3	
South	Agricultural Land	S-1 (Approved R1-6)	
East	Single-family residences (under construction)	R1-8	
West	Agricultural Land	C-1	

R-3 Multifamily Residence District (Planned Residential Development Option)			
<u>Standards</u>	<u>Requirements</u>	Proposed Site Plan	
Gross Acreage	-	5.26 acres	
Total Number of Units	80 to 91 maximum	35 – Met	
Density (dwelling units/acre)	15.23; 17.40 with bonus maximum	6.65 – Met	
Perimeter Standards Minimum	20-feet adjacent to a public street; 15-feet adjacent to property line	20-feet adjacent to a public street; 15-feet adjacent to property line – Met	
Building Height	2 stories or 30-feet for first 150- feet; 1-foot in 5-foot increase to 48-feet high, 4-story maximum	1 story, 30 feet – Met	
Lot Coverage	45% maximum	29% – Met	
Common Area	5% of gross minimum	30.6% – Met	

Background/Issues/Analysis

SUBJECT SITE

1. This request is to rezone approximately 5.26 acres located approximately 375 feet east of the northeast corner of 59th Avenue and Elliot Road from 0.67 acres of S-1 (Farm or Ranch Residence District), 0.62 acres of S-1 (Approved C-1 PCD) (Ranch or Farm Residence District, Approved Neighborhood Retail District, Planned Community District), and 3.97 acres of S-1 (Approved R1-8 PCD) (Ranch or Farm Residence District, Approved Single-Family Residence District, Planned Community District) to R-3 (Multifamily Residence District) to allow a multifamily development.

July 7, 2021 Page 4 of 14

2. The subject site is designated 3.5 to 5 dwelling units per acre on the General Plan Land Use Map. The density of the proposed development is not consistent with this designation. However, as the site is less than 10 acres in size, a General Plan Amendment is not needed.

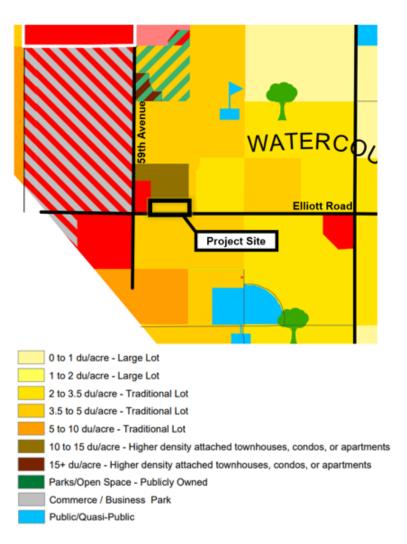
The proposal is compatible with the General Plan Land Use Map designations to the north and west of the site. The surrounding designations are as follows:

North

Residential 10 to 15 dwelling units per acre

West

Commercial



General Plan Land Use Map Source: City of Phoenix Planning and Development Department

<u>South</u>

Residential 3.5 to 5 dwelling units per acre

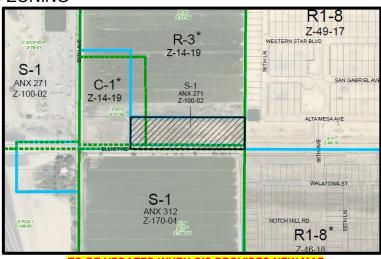
East

Residential 2 to 3.5 dwelling units per acre and Residential 3.5 to 5 dwelling units per acre.

July 7, 2021 Page 5 of 14

SURROUNDING LAND USES AND ZONING

The subject site is agricultural land and currently zoned S-1 (Ranch or Farm Residence District), S-1 (Approved C-1 PCD) (Ranch or Farm Residence District, Approved Neighborhood Retail District, Planned Community District), and S-1 (Approved R1-8 PCD) (Ranch or Farm Residence District, Approved Single-Family Residence District, Planned Community District). The site to the north



TO BE UPDATED WHEN GIS PROVIDES NEW MAP

Zoning Sketch Map

Source: City of Phoenix Planning and Development Department

of the subject site was recently rezoned to R-3 (Multifamily Residence District) to allow a multifamily residential development, which the subject site will be developed in tandem with. The site to the west was also rezoned in the same case and is now zoned C-1 (Neighborhood Retail).

To the south, across Elliott Road, there is another expanse of agricultural land that is zoned S-1 (Approved R1-6 PCD) (Ranch or Farm Residence District, Approved Single-Family Residence District, Planned Community District). Finally, to the east of the subject site is a residential subdivision that is under construction and zoned R1-8 (Single-Family Residence District).

4. The proposed development is part of the of the multifamily development on the site to the north, which was rezoned to R-3 (Multifamily Residence District) via Rezoning Case No. Z-14-19-8. The subject site was not included in the previous rezoning case. The proposal at hand is to rezone the remaining land along Elliott Road to be compatible with what was approved to the north.

ADOPTED AREA PLANS

5. Laveen Southwest Growth Study

The site is located within the boundaries of the Laveen Southwest Growth Study, which was developed in 1997 to analyze the existing conditions of the Laveen Village and provide a land use and design planning framework to help shape the growth that Laveen was starting to experience, while accounting for newly-annexed farmland as well as the future development of the South Mountain Freeway Loop, which has since been completed.

July 7, 2021 Page 6 of 14

This plan designates the project site as Residential 2 to 5 dwelling units per acre. Although not consistent with this designation, the development will incorporate several of the Study's recommendations, as stipulated by staff.

The Laveen Southwest Growth Study provides a framework for an overall multi-use trail system which connects major community assets such as the Laveen Conveyance Channel, public parks and open space areas, and the South Mountain Preserve. This proposed development will provide a multi-use trail along Elliott Road, which will connect to the existing trail to the east of the site and promote overall trail connectivity in Laveen. This is addressed in Stipulation No. 10.

The Laveen Southwest Growth Study also outlines specific design policies and standards for various types of developments



Source: City of Phoenix Planning and Development Department

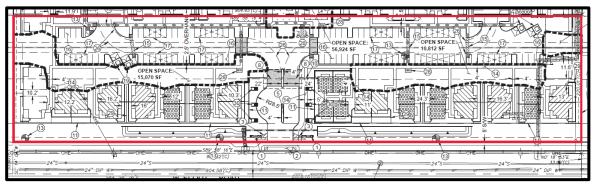
that will enhance Laveen's built environment while remaining respectful of its agricultural heritage. The study encourages all new developments to use durable, high-quality building materials and to provide enhanced building design that will contribute to the character of the area. The proposed elevations submitted exhibit high quality architectural design and are consistent with the architectural style found in the Laveen area. General conformance to these elevations is recommended in Stipulation No. 1. Further, staff is recommending that a minimum of 10 percent of front elevations consist of accent material to ensure appropriate variation of materials, per Stipulation No. 1.a.

PROPOSAL

6. The proposed site plan for the subject site is a continuation of the site plan for the property to the north, which was stipulated through Rezoning Case No. Z-14-19-8. Staff is recommending general conformance to this site plan, per Stipulation No. 1. The site plan depicts a single vehicular entry point into the gated community off Elliott Road, through a decorative porte-cochere. The overall site plan depicts 299 rental homes, with 35 of those located within the boundaries of the subject rezoning case. These units are located close to the Elliott Road frontage, behind a 30-foot

July 7, 2021 Page 7 of 14

landscape setback that is being recommended by staff, per Stipulation No. 4, to ensure sufficient buffering from the street and enough space for robust tree plantings. The site plan also depicts an open space "green belt" that extends from the eastern to the western perimeter property lines, which separates the residential units from a surface parking lot along the northern portion of the subject site. This open space constitutes approximately 30.6 percent of this portion of the development, and staff is recommending that a minimum of 25 percent be provided on the site, per Stipulation No. 5. Along Elliott Road, staff is recommending detached sidewalks and a multi-use trail to improve the pedestrian realm. These are addressed in Stipulation Nos. 3, 10, and 11.



Proposed Site Plan
Source: Terrascape Consulting

7. The proposed elevations are consistent with the elevations approved in Rezoning Case No. Z-14-19-8 and meet the design intent of the Laveen Village as outlined in the Laveen Southwest Growth Study. The elevations consist of a mix of single-family detached units and duplex-style homes, in the Craftsman and Cottage architectural styles. Architectural detailing and embellishments are reminiscent of the agricultural heritage of Laveen and include decorative corbels, board and batten siding, wood fascia, window trim, and flat tile roofing. Staff is recommending general conformance to these elevations, per Stipulation No. 1. To ensure consistency with the 2019 rezoning case, staff is recommending that a minimum 10 percent of all front elevations consist of non-stucco accent material. This is addressed in Stipulation No. 1.a. The R-3 district permits a maximum height of up to four stories and 48 feet. To minimize the visual impact of the increased density at this site, staff is recommending that the maximum building height be limited to 30 feet, per Stipulation No. 2.

July 7, 2021 Page 8 of 14



Elevations – Residential Units Source: Felten Group



Elevations – Club house, leasing office, garages Source: Felten Group

To further ensure that the development has a cohesive design style that is compatible with the Laveen area, staff is recommending that decorative rail or fencing elements be provided along Elliott Road, per Stipulation No. 9.

PLANS, OVERLAYS, AND INITIATIVES

8. Housing Phoenix Plan

In June 2020, the Phoenix City Council approved the Housing Phoenix Plan. This Plan contains policy initiatives for the development and preservation of housing with a vision of creating a stronger and more vibrant Phoenix through increased housing options for residents at all income levels and family sizes. Phoenix's rapid population growth and housing underproduction has led to a need for over 163,000 new housing units. Current shortages of housing supply relative to demand are a primary reason why housing costs are increasing. The proposed development

July 7, 2021 Page 9 of 14

supports the Plan's goal of preserving or creating 50,000 housing units by 2030 by providing an opportunity for multifamily residential units near a major transportation corridor.

9. Tree and Shade Master Plan

The Tree and Shade Master Plan has a goal of treating the urban forest as infrastructure to ensure that trees are an integral part of the city's planning and development process. By investing in trees and the urban forest, the city can reduce its carbon footprint, decrease energy costs, reduce storm water runoff, increase biodiversity, address the urban heat island effect, clean the air, and increase property values. In addition, trees can help to create walkable streets and vibrant pedestrian places. Staff is recommending robust tree planting standards, with large caliper trees in the landscape strip between the sidewalk and back of curb, as well as in the landscape setback along Elliott Road to provide shade along public sidewalks and 50 percent shade along the multi-use trail. Staff is also recommending that all surface parking lot areas be landscaped with shade trees dispersed throughout the parking area to provide minimum 25 percent shade, and that all open space areas be shaded at a minimum of 50 percent. These are addressed in Stipulations No. 3, 4, 6, 7 and 11.

10. Complete Streets Guiding Principles

In 2014, the City of Phoenix City Council adopted the Complete Streets Guiding Principles. The principles are intended to promote improvements that provide an accessible, safe, connected transportation system to include all modes, such as bicycles, pedestrians, transit, and vehicles. In addition to the enhanced landscaping standards, detached sidewalks, and multi-use trail, staff is recommending that a pedestrian connection be provided between the subject site and the commercial corner to the west of the site so residents can conveniently and safely access future services. This is addressed in Stipulation No. 8.

11. Comprehensive Bicycle Master Plan

The City of Phoenix adopted the Comprehensive Bicycle Master Plan in 2014 to guide the development of its bikeway system and supportive infrastructure. The Comprehensive Bicycle Master Plan supports options for both short- and long-term bicycle parking as a means of promoting bicyclist traffic to a variety of destinations. As stipulated, the development will provide a minimum of 10 bicycle parking spaces in addition to the 20 spaces already stipulated in the case to the north, bringing the total bicycle parking for the overall development to 30 spaces. This is addressed in Stipulation No. 12.

12. Zero Waste PHX

The City of Phoenix is committed to its waste diversion efforts and has set a goal to become a zero-waste city, as part of the city's overall 2050 Environmental Sustainability Goals. One of the ways Phoenix can achieve this is to improve and Section 716 of the Phoenix Zoning Ordinance expand its recycling and other waste

July 7, 2021 Page 10 of 14

diversion programs. Section 716 of the Phoenix Zoning Ordinance establishes standards to encourage the provision of recycling containers for multifamily, commercial and mixed-use developments meeting certain criteria. The provision of recycling containers was not addressed in the applicant's submittals.

COMMUNITY INPUT SUMMARY

13. At the time this staff report was written, staff had not received any community correspondence regarding the proposal.

INTERDEPARTMENTAL COMMENTS

14. Fire Department

Fire Prevention does not anticipate problems with the referenced case. However, the site and or buildings shall comply with the 2018 IFC with Phoenix Amendments. The water supply (gpm and psi) for the referenced case is unknown. The water supply is required to meet fire flow as defined by Appendix B of the 2018 IFC with Phoenix Amendments.

15. Public Transit Department

The Public Transit Department has required that clearly defined, accessible pedestrian pathways be provided to connect all main site elements and public sidewalks, and, where the intersect drive aisles, they be constructed of materials that visually contrast with parking surfaces. The department further required that all pedestrian sidewalks be shaded to 75 percent at tree maturity. These standards have been addressed via general conformance to the proposed site plan and the stipulated tree planting standards.

16. Street Transportation Department

The Street Transportation Department has provided comments that are consistent with the prior zoning approval for the overall development site. Although the boundaries of this rezoning request are not adjacent to 59th Avenue, the Street Transportation Department has requested that the stipulations be consistent with those of Rezoning Case No. Z-14-19-8, including those addressing the 59th Avenue frontage. The department has required street dedications along both 59th Avenue and Elliott Road, and that roadway improvements be constructed during the first phase of the project. This department had also required the developer to provide conduit and junction boxes for a future traffic signal at the 59th Avenue and Elliott Road intersection, and that the existing irrigation facilities along both streets be either undergrounded or relocated outside of city right-of-way. The applicant will also be required to submit a Traffic Impact Analysis with an associated Signal Warranted Analysis for the intersection, and the developer will be responsible for the installation of the traffic signal or an in-lieu contribution as defined within the approved traffic warrant analysis. The developer will be required to underground all existing overhead electrical utilities within the public right-of-way that are impacted or need to be relocated as part of this project. Finally, the developer shall construct all streets within and adjacent to the development and these improvements shall

July 7, 2021 Page 11 of 14

comply with all ADA accessibility guidelines. These requirements are addressed in Stipulation Nos. 13 through 20.

17. Water Services Department

The Water Services Department has determined that no water or sewer connections exist at the site, but that water and sewer mains exist in the area that can potentially serve the development.

OTHER

- 18. The site is not designated as archaeologically sensitive. However, should archaeological materials be encountered during construction, the developer shall immediately cease all ground-disturbing activities within a 33- foot radius of the discovery, notify the City Archaeologist, and allow time for the Archaeology Office to properly assess the materials. This is addressed in Stipulation No. 21.
- 19. Development and use of the site is subject to all applicable codes and ordinances. Zoning approval does not negate other ordinance requirements. Other formal actions such as, but not limited to, zoning adjustments and abandonments, may be required.

Findings

- The proposed development is appropriate at this location given its proximity to the new Loop 202 Freeway and will create a buffer between lower density residential uses to the east, and higher density commercial and commerce park uses to the west.
- 2. The proposal will provide a high quality multifamily residential development which will help alleviate the housing shortage in Phoenix and provide residents with an alternative housing option in the form of single-family-for-rent units.
- 3. As stipulated, the proposal is consistent with the policies and guidelines outlined in the Laveen Southwest Growth Study.

Stipulations

- 1. The development shall be in general conformance with the site plan and elevations date stamped April 19, 2021, as modified by the following stipulations and approved by the Planning and Development Department.
- 2. The front elevations shall consist of a minimum 10 percent non-stucco accent material.
- 3. The maximum building height shall be 30 feet.

July 7, 2021 Page 12 of 14

- 4. All sidewalks adjacent to public rights-of-way shall be detached with a minimum 10-foot-wide continuous landscape area located between the sidewalk and back of curb; and shall include 3-inch minimum caliper, large canopy single-trunk shade trees, 25 feet on center or in equivalent groupings; and minimum five-gallon shrubs with a maximum mature height of 2 feet providing 75 percent live cover, as approved by the Planning and Development Department. Where utility conflicts exist, the developer shall work with the Planning and Development Department on alternative design solutions consistent with a pedestrian environment.
- 5. A minimum 30-foot landscape setback shall be required adjacent to Elliott Road and shall include large canopy shade trees 20 feet on center or in equivalent groupings between the sidewalk and proposed site development as approved by the Planning and Development Department. Twenty-five percent of the trees shall be minimum four-inch caliper and 75 percent of the trees shall be minimum three-inch caliper. Five, five-gallon shrubs per tree, and additional shrubs or live groundcover, shall provide minimum 75 percent live cover at mature size as approved by the Planning and Development Department. Where utility conflicts exist, the developer shall work with the Planning and Development Department on alternative design solutions consistent with a pedestrian environment.
- 6. The developer shall provide a minimum of 25 percent open space, as approved by the Planning and Development Department.
- 7. Public and private open space areas shall provide a minimum 50 percent shade and a minimum of 50 percent live vegetative cover (shrubs, grasses, or groundcover plants).
- 8. All uncovered surface parking lot areas shall be landscaped with a minimum 2-inch caliper drought-tolerant shade trees. Landscaping shall be dispersed throughout the parking area and achieve 25 percent shade at maturity, as approved by Planning and Development Department.
- 9. A pedestrian connection shall be provided between the site and the C-1 portion to the west of the site, as approved by the Planning and Development Department.
- 10. Decorative rail or similar fencing elements shall be provided along Elliott Road, as approved by the Planning and Development Department.
- 11. The developer shall dedicate a 30-foot wide multi-use trail easement (MUTE) along Elliott Road and construct a minimum 10-foot wide multi-use trail (MUT) within the easement in accordance with the MAG supplemental detail and as approved by the Planning and Development Department. Where conflicts or restrictions exist, the developer shall work with the Site Planning section on an alternate design through the technical appeal process.

July 7, 2021 Page 13 of 14

- 12. The multi-use trail along Elliott Road shall be shaded to a minimum of 50 percent using shade trees at full maturity, as approved by the Planning and Development Department.
- 13. A minimum of 10 bicycle parking spaces shall be provided through Inverted U and/or artistic racks (in adherence to the City of Phoenix Preferred Designs in Appendix K of the Comprehensive Bicycle Master Plan) or "Outdoor/Covered Facilities" for guests located near entrances or amenity areas and installed per the requirements of Section 1307.H. of the Phoenix Zoning Ordinance, as approved by the Planning and Development Department.
- 14. The developer shall provide for a 55-foot half street right-of-way dedication for the east side of 59th Avenue from the northern project boundary, extending to Elliot Road. This shall include 37-feet of paving for the east half of 59th Avenue, as approved by the Planning and De elopement Department.
- 15. The developer shall provide for a 55-foot half street right-of-way dedication on the north side of Elliot Road from 59th Avenue to the existing residential development to the east. This shall include 37 feet of paving for the north half of Elliot Road and additional improvements, as approved by the Planning and Development Department.
- 16. The developer shall dedicate and provide all right-of-way improvements during the first phase of the project.
- 17. The developer shall provide conduit and junction boxes at the northeast corner of 59th Avenue and Elliot Road for future traffic signal equipment. The plan is to be submitted to the Street Transportation Department for review and approval.
- 18. The applicant shall submit a TIA with an associated Signal Warrant Analysis for the intersection of 59th Avenue and Elliott Road. Development will be responsible for the installation of the traffic signal or an in-lieu contribution as defined within the approved traffic warrant analysis. No preliminary approval of plans shall be granted until the study is reviewed and approved by the Street Transportation Department.
- 19. Existing irrigation facilities along 59th Avenue and Elliot Road are to be undergrounded and/or relocated outside of City right-of-way. Contact SRP to identify existing land rights and establish appropriate process to relocate the facility. Relocations that require additional dedications or land transfer require completion prior to obtaining plat and/or civil plan review approval.
- 20. The developer shall underground existing overhead electrical utilities within the public right-of-way that are impacted or need to be relocated as part of this project. Developer shall coordinate review and permitting with the affected utility companies.

July 7, 2021 Page 14 of 14

- 21. The developer shall construct all streets within and adjacent to the development with paving, curb, gutter, sidewalk, curb ramps, streetlights, landscaping and other incidentals, as per plans approved by the Planning and Development Department. All improvements shall comply with the current ADA Guidelines.
- 22. In the event archaeological materials are encountered during construction, the developer shall immediately cease all ground-disturbing activities within a 33- foot radius of the discovery, notify the City Archaeologist, and allow time for the Archaeology Office to properly assess the materials.

Writer

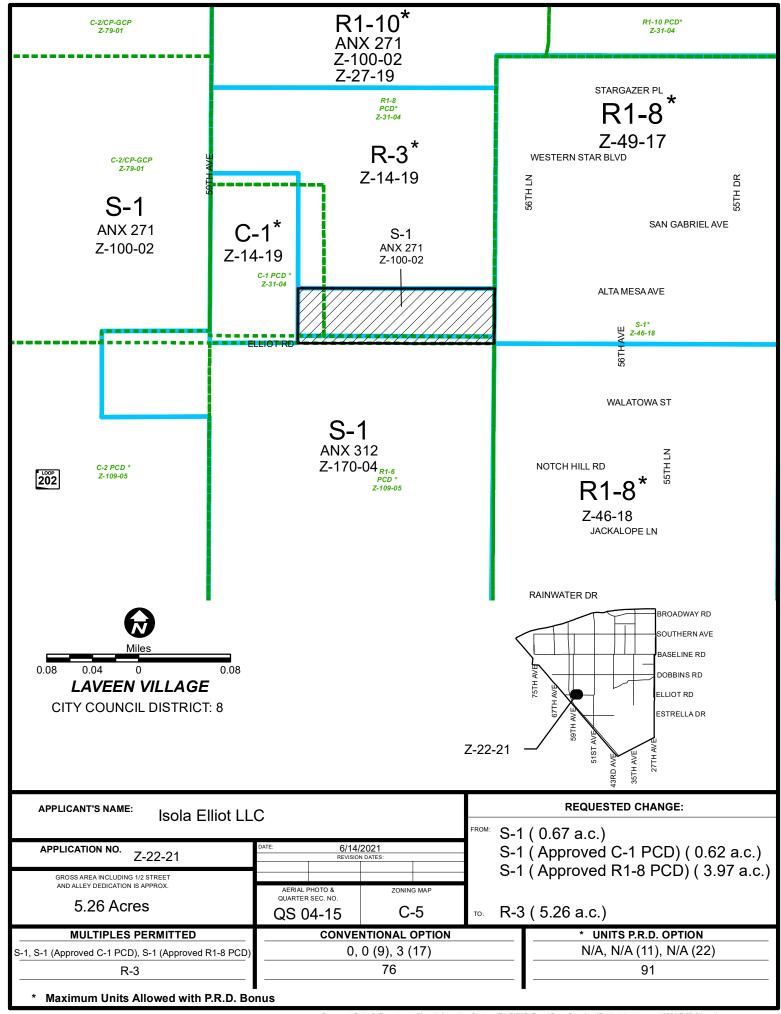
Sofia Mastikhina July 7, 2021

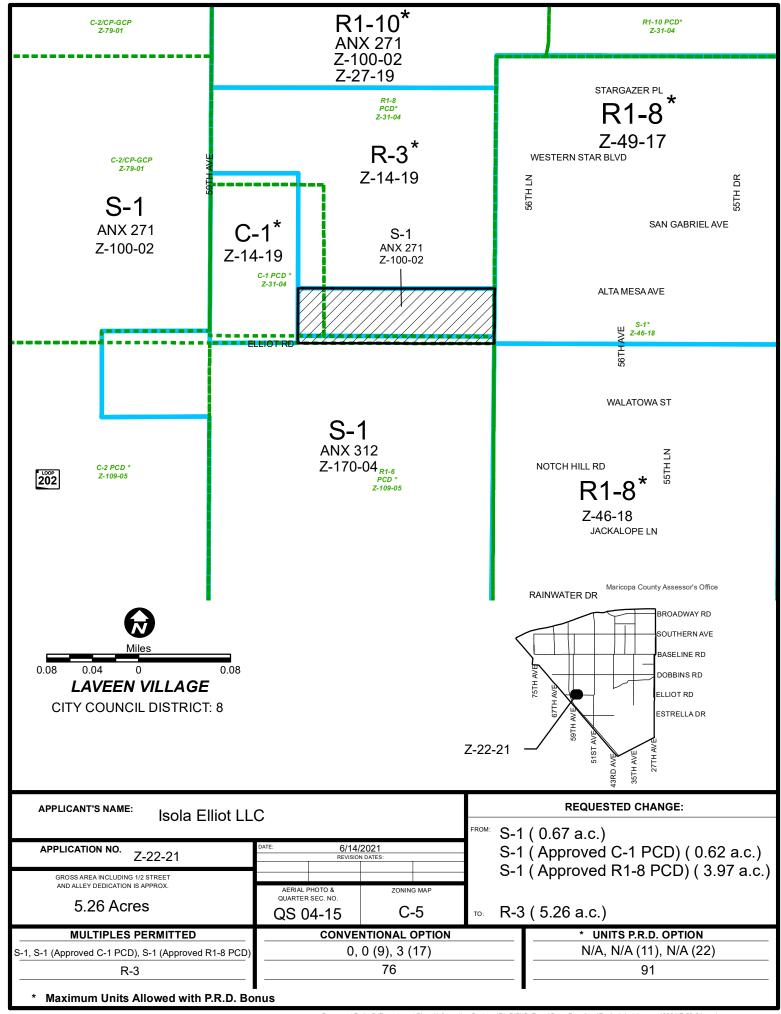
Team Leader

Samantha Keating

Exhibits

Sketch map
Aerial
Site plan date stamped April 19, 2021 (3 Pages)
Building Elevations date stamped April 19, 2021 (11 Pages)





- . DEVELOPMENT AND USE OF THIS SITE WILL CONFORM WITH ALL APPLICABLE CODES AND ORDINANCES.
- b. ALL NEW OR RELOCATED UTILITIES WILL BE PLACED UNDERGROUND
- c. ANY LIGHTING WILL BE PLACED SO AS TO DIRECT LIGHT AWAY FROM ADJACENT RESIDENTIAL DISTRICTS AND WILL NOT EXCEED ONE FOOT CANDLE AT THE PROPERTY LINE. NO NOISE, ODDR, OR VIBRATION WILL BE EMITTED AT ANY LEVEL EXCEEDING THE GENERAL LEVEL OF NOISE, ODDR, OR VIBRATION EMITTED BY USES IN THE AREA OUTSIDE OF THE SITE.
- d. OWNERS OF PROPERTY ADJACENT TO PUBLIC BIGHTS-AT-WAY WILL HAVE THE RESPONSIBILITY FOR MAINTAINING ALL LANDSCAPING LOCATED WITHIN THE RIGHTS-OF-WAY, IN ACCORDANCE WITH APPROVED PLANS.
- e. ALL SIGNAGE REQUIRES A SEPARATE REVIEW AND PERMIT.
- f. GATES ARE TO REMAIN OPEN, OR ARE TO OPEN AUTOMATICALLY, BETWEEN THE HOURS OF 8 AM AND 6 PM
- g. ADDITIONAL INDIVIDUAL LOT REQUIREMENTS (I.E. SETBACKS, WALL ELEVATIONS) ARE LOCATED ON THE APPROVED FINAL SITE PLAN.
- h. I CONSENT TO THE REPRODUCTION OF THIS SITE PLAN FOR THE PURPOSE OF FUTURE AMENDMENTS PROVIDED THAT IF MODIFICATIONS ARE MADE, THE ARCHITECTS WHO MAKE SUCH CHANGES ASSUME FULL RESPONSIBILITY AND LIABILITY FOR THE PLAY.
- STRUCTURES AND LANDSCAPING WITHIN A TRIANGLE MEASURED BACK 10" FROM THE PROPERTY LINE AND 20" ALONG THE PROPERTY LINE ON EACH SIDE OF THE DRIVEWAY ENTRANCES WILL BE MAINTAINED AT A MAXIMUM HEIGHT OF 3".
- j. STRUCTURES AND LANDSCAPING WITHIN A TRIANGLE MEASURING 33' X 33' ALONG PROPERTY LINES WILL BE MAINTAINED AT A MAXIMUM HEIGHT OF 3'.
- k. ALL ROOFTOP EQUIPMENT AND SATELLITE DISHES SHALL BE SCREENED TO THE HEIGHT OF THE TALLEST EQUIPMENT.
- ALL SERVICE AREAS SHALL BE SCREENED TO CONCEAL TRASH CONTAINERS, LOADING DOCKS, TRANSFORMERS, BACKFLOW PREVENTERS, AND OTHER MECHANICAL EQUIPMENT FROM EYE LEVEL ADJACENT TO PUBLIC STREETS.
- m. BARBED, RAZOR, OR CONCERTINA WIRE (OR SIMILAR) SHALL NOT BE USED ON THIS SITE WHERE VISIBLE FORM PUBLIC STREETS OR ADJACENT RESIDENTIAL AREAS.

SIGNATURE OF COPYRIGHT OWNER

PRINTED NAME OF COPYRIGHT OWNER



SITE NOTES

- . THERE ARE NO LOT SALES.
- 2. THERE ARE NO EXISTING BUILDINGS OR CURBED DRIVEWAYS.
- 3. THE FIRE DEPARTMENT DOUBLE CHECK ASSEMBLY SHALL BE PAINTED TO MATCH ADJACENT WALL COLOR.
- 4. ALL OF THE UNITS AND GARAGES TO BE DESIGNED IN CONFORMANCE WITH THE IRC 2012 EDITION.
- 5. NO PUBLIC STREET OR PRIVATE ACCESSWAY PROVIDED.
- ALL EXISTING OFF-SITE IMPROVEMENTS (SIDEWALKS, CURB RAMPS, AND DRIVEWAYS) TO BE UPDATED TO CURRENT ADA GUIDELINES.
- ALL UNUSED DRIVEWAYS AND ANY BROKEN OR OUT OF GRADE CURB, GUTTER, AND SIDWALK TO BE REMOVED AND REPLACED.
- 8. ALL DRIVES AND PARKING AREAS TO BE CURBED AND DUST PROOFED PER SECTION 702 OF THE ZONING ORDINANCE.
- 9. ACCESS GATES SHALL REQUIRE A SEPARATE SUBMITTAL.
- 10. ONSITE LIGHTING TO BE PROVIDED WITH ARCHITECTURAL AND COVERED PARKING PACKAGE.

PHASING - CONSTRUCTION SEQUENCING

SHEET 4 PROVIDES A SEQUENCING PLAN.

THE DEVELOPMENT WILL BE CONSTRUCTED IN A MANNER TO SEQUENCE THE CERTIFICATES OF OCCUPANCIES IN MULTIPLE STAGES. THE INITIAL PHASE WILL INCLIDE THE CLUBHOUSE, LEASING OFFICE & INITIAL PHASE UNITS. ALL SITE UTILITY INFRASTRUCTURE, FRONTAGE & ACCESS IMPROVEMENTS AND FINAL PAVING FOR ACCESS TO THE INITIAL PHASE WILL BE COMPLETED PRIOR TO ANY CERTIFICATES OF OCCUPANCY WITHIN THE INITIAL PHASE. SUBSEQUENT PHASES WILL CONSIST OF GROUPS OF 30-40 UNITS UNTIL THE PROJECT IS COMPLETE. ANASCAPE & PAVEMENT ADJACENT PARES UNDESCORE OF THE OCCUPIED AREAS UNDESCORE ON FEMILE OF FROM THAT ACCESS. ALL FINAL LANDSCAPE & PAVEMENT ADJACENT TO BUILDINGS THAT ARE OCCUPIED SHALL BE COMPLETE. ALL VERTICAL CONSTRUCTION PROVIDED THAT THE PHASE PLAYER ACCESS AND A CROSS POR ADJACENTS OF THE WINTS INDEX CONSTRUCTION.

LEGAL DESCRIPTION

THE LAND REFERRED TO HEREIN BELOW IS SITUATED IN THE COUNTY OF MARICOPA, STATE OF ARIZONA, AND IS DESCRIBED AS FOLLOWS:

A PORTION OF THE SOUTHWEST QUARTER OF SECTION 8, TOWNSHIP 1 SOUTH, RANGE 2 EAST, OF THE GILA AND SALT RIVER MERIDIAN, MARICOPA COUNTY, ARIZONA, BEING MORE PARTICULARLY DESCRIBED AS FOLLOWS:

COMMENCING AT A BRASS CAP IN HANDHOLE AT THE SOUTHWEST CORNER OF SAID SECTION 8, FROM WHICH A BRASS CAP IN HANDHOLE AT THE WEST QUARTER CORNER OF SAID SECTION 8 BEARS NORTH 0 DEGREES 14 MINUTES 04 SECONDS EAST, 2641.07 FEET;

THENCE NORTH 0 DEGREES 14 MINUTES 04 SECONDS EAST ALONG THE WEST LINE OF SAID SOUTHWEST QUARTER, 780.01 FEET;

THENCE SOUTH 89 DEGREES 58 MINUTES 16 SECONDS EAST, 33.00 FEET TO THE POINT OF BEGINNING;

THENCE NORTH 0 DEGREES 14 MINUTES 04 SECONDS EAST, 394.00 FEET;

THENCE SOUTH 89 DEGREES 58 MINUTES 16 SECONDS EAST, 1278.22 FEET TO A POINT ON THE EAST LINE OF THE SOUTHWEST QUARTER OF THE SOUTHWEST QUARTER OF THE SOUTHWEST QUARTER OF SAID SECTION 8;

THENCE ALONG SAID EAST LINE, SOUTH 0 DEGREES 18 MINUTES 53 SECONDS WEST, 921.01 FEET TO A POINT ON A LINE PARALLEL WITH AND 253 FEET NORTH OF THE SOUTH LINE OF THE SOUTHWEST QUARTER OF SAID SECTION 8;

THENCE ALONG SAID PARALLEL LINE, NORTH 89 DEGREES 58 MINUTES 16 SECONDS WEST, 904.93 FEET;

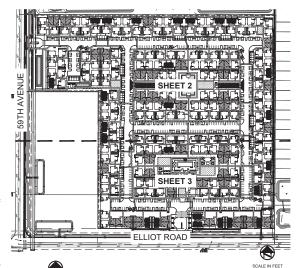
THENCE NORTH 0 DEGREES 14 MINUTES 04 SECONDS EAST, 527.00 FEET;

THENCE NORTH 89 DEGREES 58 MINUTES 16 SECONDS WEST, 372.00 FEET TO THE POINT OF BEGINNING.

ISOLA AT 202 AND ELLIOT

5800 W. ELLIOT ROAD

PHOENIX, ARIZONA 85339
GILA AND SALT RIVER MERIDIAN. MARICOPA COUNTY, ARIZONA



STIPLII ATIONS

SEE SHEET 4 FOR STIPULATIONS.

REQUIRED PARKING CALCULATIONS

BUILDING I TPE		REQUISPACE:
STUDIO	52 UNITS (x 1.3)	68
1-BED	74 UNITS (x 1.5)	111
2-BED	173 UNITS (x 1.5)	260
TOTAL		439*

*INCLUDES TOTAL UNRESERVED REQUIRED SPACES (SEE BELOW)

UNRESER	EVED PARKING	
STUDIO	52 UNITS (x 0.3)	16
1-BED	74 UNITS (x 0.5)	37
2-BED	173 UNITS (x 0.5)	87
TOTAL UI	RESERVED REQUIRED	140

PROVIDED PARKING CALCULATIONS

GARAGE		44	
OPEN PARKING		253	
COVERED PARKING		312	
OPEN ACCESSIBLE		3	
COVERED ACCESSIBLE		6	
	TOTAL	618	
	RESERVED	362	
	UNRESERVED	256	

 PARKING STALL SIZE

 REQ'D STALL SIZE
 9' X 18."

 PROVIDED STALL SIZE
 9' X 15.5" PAVED WITH 2 8" (VIERHANG)

BIKE RACK CALCULATIONS

TOTAL UNITS PER PALLET	6 UNITS
TOTAL BIKE PALLETS	6 PALLETS
TOTAL BIKE UNITS	36 UNITS

PROJECT DATA

APN:	300-02-055A
EXISTING ZONING	R-3 - PRD OPTION
SITE AREA (GROSS TO CENTERLINE):	± 28.06 AC (1,222,488 SF)
SITE AREA (NET):	± 26.53 AC (1,155,587 SF)
DENSITY (GROSS): DENSITY (NET): OLD FUNTS: OLD FUNTS: CONSTRUCTION TYPE (DWELLING) CONSTRUCTION TYPE (OFFICE) CONSTRUCTION TYPE (CLUBHOUSE) LOT SALES PROPOSED:	10.7 DU/AC 11.3 DU/AC 299 NON RATED - RESIDENTIAL TYPE V-B TYPE V-B Y Y N

BENCHMARK

NGS ROD IN 5" PIPE 177' SOUTH AND 38' EAST OF THE INTERSECTION OF 51ST AVE & ELLIOT (795) CITY OF PHOENIX NGVD 29 ELEVATION 1037.55 NGS POINT D 521 (PID:DV2337)

FLOOD ZONE

FLOOD ZONE DESIGNATION "X" PER F.E.M.A. FLOOD INSURANCE RATE MAP, MAP NUMBER 04013C2260L, DATED OCTOBER 16, 2013.

ZONE "X" - AREAS OF 10.2% ANNUAL CHANCE FLOOD; AREAS OF 1% ANNUAL CHANCE FLOOD WITH AVERAGE DEPTHS OF LESS THAN 1 FOOT OR WITH DRAINAGE AREAS LESS THAN 1 SQUARE MILE; AND AREAS PROTECTED BY LEVEES FROM 1% ANNUAL CHANCE FLOOD.

ZONING STANDARDS R-3 - PRD OPTION

DENSITY (DU/ACRE)	MAX.	GROSS
	15.23	10.7
MIN BLDG SETBACKS	REQ'D	PROV.
FRONT (WEST)	20'	20'
SIDE (NORTH)	15'	15'
REAR (EAST)	15'	15'
SIDE (ŠOUTH)	15'	15'
MIN LANDSCAPE SETBACKS (FT)	5'/20' (FRONT)	5'/20' (FRONT)
MAX. HEIGHT	2 STORIES / 30'	1 STORY / 30'
LOT COVERAGE	45%	29%
OPEN SPACE (% NET)	10% (115,559 SF)	15% (168,378 SF)
COMMON AREA (5% GROSS MIN.)	8.9% (108,358 SF	-)

LOADING REQUIREMENTS

299 DWELLING UNITS:	2 SPACES REQ'D* (10' X 30')
*PER CITY OF PHOENIX ZONING ORE	DINANCE SECTION 702

RETENTION

ALL RETENTION IS TO BE PROVIDED IN UNDERGROUND STORAGE TANKS AND SURFACE BASINS

BUILDING AREA LOT COVERAGE CALCULATIONS

BUILDING TYPE ALL SINGLE STORY	NO. BLDG.	AREA (SF)	TOTAL (SF)	
STUDIO DUPLEX (17%)	26 (52 DU)	1,950	50,700	
1-BED DUPLEX (25%)	37 (74 DU)	1,290	47,730	
2 BED (58%)	173	1,290	223,170	
SUB-TOTAL	299 DU		321,600 SF	
GARAGE	11	1,217	13,387	
LEASING OFFICE	1	864	864	
CLUBHOUSE	1	2,171	2,171	
GRAND TOTAL			338,022 SF	
LOT COVERAGE: 338,02	22 / 1,155,58	7 = 29.3%		

REFUSE

299 DU x 0.5 CY / UNIT = 149.5 CY / WEEK 149.5 CY / 6 CY CONTAINERS = 24.92 REFUSE BINS / 2 (TWICE PER WEEK) = 12.46 REFUSE BINS REQUIRED = 13

CARPORT CANOPY CALCULATIONS

CARPORT CANOPY TYPE	NO.	AREA	TOTAL
		(SF)	(SF)
4 VEHICLE	15	648	9,720
6 VEHICLE	26	972	25,272
6 VEHICLE (DOUBLE ADA STALL)	3	1,134	3,402
8 VEHICLE	9	1,296	11,664
SUB-TOTAL			50.058



DEVELOPER / APPLICANT

ISOLA ELLIOT, LLC 13555 SE 36TH STREET, SUITE 320 BELLEVUE, WASHINGTON 98006

CONTACT: CASIL LIBMAN
PHONE: (602) 618-5564
EMAIL: CASIL.LIBMAN@ISOLAHOMES.COM

ARCHITECT

FELTEN GROUP 18325 N. ALLIED WAY, SUITE 200 PHOENIX, ARIZONA 85054

 CONTACT:
 PAUL KNITTER

 PHONE:
 (602) 867-2500

 EMAIL:
 PAUL KNITTER@FELTENGROUP.COM

CIVIL ENGINEER

TERRASCAPE CONSULTING, LLC 645 E. MISSOURI AVE. STE. 160 PHOENIX. ARIZONA. 85012

 CONTACT:
 TED LUTHER, P.E.

 PHONE:
 (602) 666-2447

 EMAIL:
 TLUTHER@TERRASCAPE.US

PROPERTY OWNER

ISOLA ELLIOT,LLC 13555 SE 36TH STREET, SUITE 320 BELLEVUE, WASHINGTON 98006

CONTACT: CASIL LIBMAN
PHONE: (602) 618-5564
EMAIL:CASIL.LIBMAN@ISOLAHOMES.COM

LANDSCAPE ARCHITECT

McGOUGH ADAMSON 11110 N. TATUM BLVD. SUITE 100 PHOENIX, ARIZONA 85028

 CONTACT:
 NICK ADAMSON

 PHONE:
 (602) 997 9093

 EMAIL:
 NICKA@MG-AZ.COM

BASIS OF BEARING

NORTH 00"14"04" EAST, BEING THE WEST LINE OF THE SOUTHWEST QUARTER OF SECTION 8, TOWNSHIP 1 SOUTH, RANGE 2 EAST, GILA AND SALT RIVER MERIDIAN, MARICOPA COUNTY, ARIZONA. (PER TITLE REPORT LEGAL DESCRIPTION)

PROJECT DESCRIPTION

PROPOSED DEVELOPMENT CONSISTS OF ALL SITE IMPROVEMENTS ASSOCIATED WITH A NEW RENTAL HOME COMMUNITY OF 249 UNITS. THE IMPROVEMENTS SHOWN ON THESE PLANS ARE FOR THE CONSTRUCTION OF THE SITE AMMENTIES ASSOCIATED WITH THIS TYPE OF DEVELOPMENT.

CITY OF PHOENIX

APR 1 9 2021

Planning & Development Department

KIVA: 20-4435 SDEV: 2008009 PAPP: 2015543 PRLM: XXXXXXX Q.S.: Q04-15 ZONING CASE(S): Z-14-19 Z-100-02

Mary Terro



ISOLA AT 202 AND ELLIOT

PRELIMINARY SITE



TE DESCRIPTION

1221 1ST SUBMITTAL

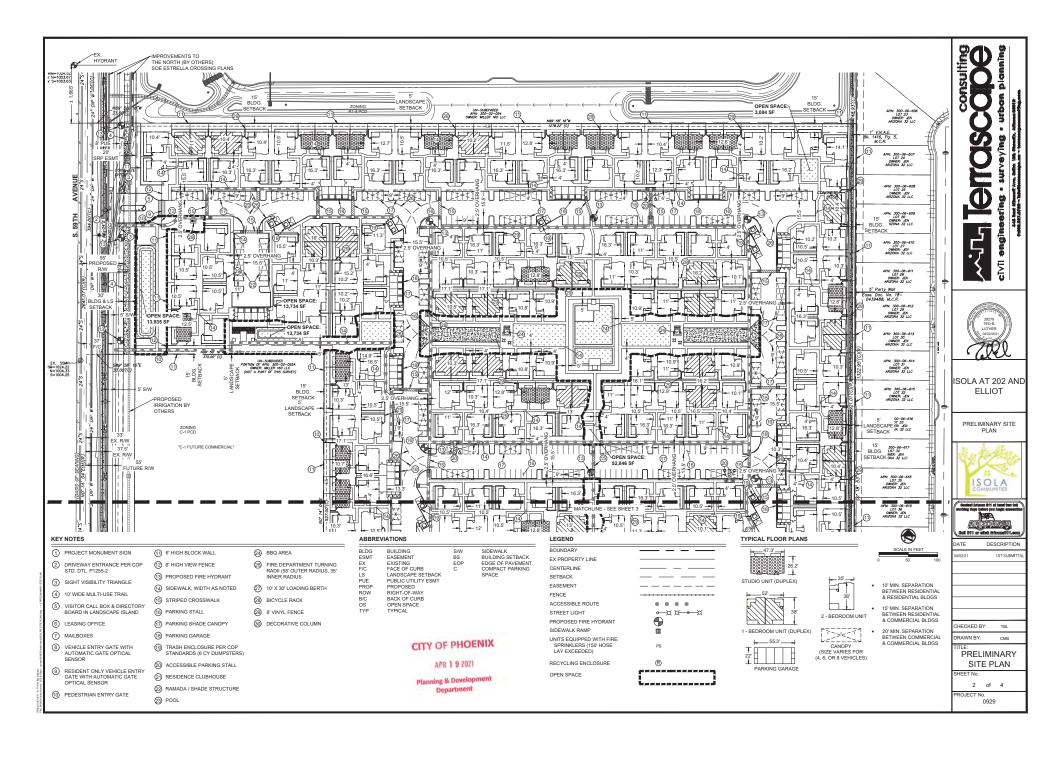
CHECKED BY: TBL

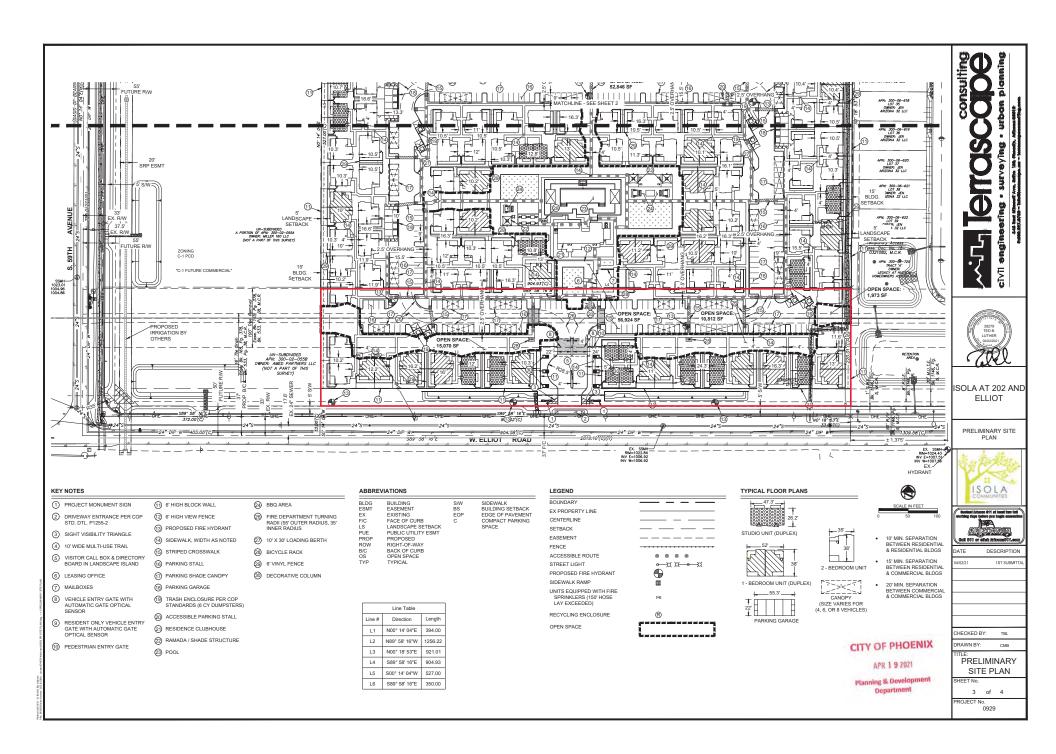
DRAWN BY: CMB

COVER EET No. 1 of 4

ROJECT No. 0929

023 - R-CFAM, By with sun













CITY OF PHOENIX

APR 1 9 2021

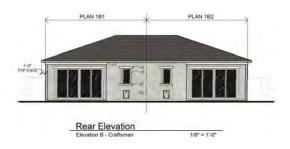
Planning & Development Department

Plan 1 - Cottage Elevation | 1 and 2 Family Rental Units













CITY OF PHOENIX

APR 1 9 2021

Planning & Development Department


Plan 1 - Craftsman Elevation | 1 and 2 Family Rental Units













Front Elevation
Elevation A - Gottage 1/4" = 1'-0"

CITY OF PHOENIX

APR 1 9 2021

Planning & Development Department

Plan 2 - Cottage Elevation | 1 and 2 Family Rental Units











LEFT ELEVATION



FRONT ELEVATION
ELEVATION B - CRAFTSMAN 1/4* = 1'-0*

CITY OF PHOENIX

APR 1 9 2021

Planning & Development Department

Plan 2 - Craftsman Elevations | 1 and 2 Family Rental Units

3-24-2021



FELTENGROUP

ARCHITECTHOR (AUTHORISE) FOR SECURITY (THORSES)

ACC NO 1300 WWW (THORSES) CON COOPINGS 2000









CITY OF PHOENIX

APR 1 9 2021

Planning & Development Department

Plan 3 - Cottage Elevation | 1 and 2 Family Rental Units













CITY OF PHOENIX

APR 1 9 2021

Planning & Development Department

Plan 3 - Craftsman Elevation | 1 and 2 Family Rental Units













Front Elevation

APR 1 9 2021

Planning & Development Department

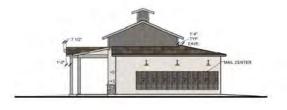
Residence Club Building | One & Two Family Rental Community











REAR ELEVATION

WE's 1/47



FRONT ELEVATION

CITY OF PHOENIX

APR 1 9 2021

Planning & Development Department

Leasing Office | 1 and 2 Family Rental Units













Front Elevation

CITY OF PHOENIX

APR 1 9 2021

Planning & Development Department

Garage / Storage Building | One & Two Family Rental Community

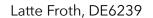




PORTE COCHERE









RESIDENCE CLUB





FRONT ELEVATION

Body Color

Latte Froth, DE6239

Board & Batten Siding Color

DE6376, Looking Glass

Trim/Accent Color

DE6276, Silhouette



Exterior Doors DE6112, Cedar Chest



Lighting Style

CITY OF PHOENIX

APR 1 9 2021

Planning & Development Department



