

Staff Report Z-29-22-4 July 27, 2022

Encanto Village Planning Committee August 1, 2022

Meeting Date:

Planning Commission Hearing Date: September 1, 2022

Request From: P-1 (Passenger Automobile Parking,

Limited) (0.92 acres), <u>C-2</u> (Intermediate Commercial) (1.37 acres), and <u>R-5</u>

(Multifamily Residence District) (1.77

acres)

Request To: WU Code T5:6 MT (Walkable Urban

Code, Transect 5:6, Transit Midtown

Character Area) (4.06 acres)

Proposed Use: Multifamily Residential

Location: Northwest corner of 4th Avenue and

Osborn Road

Owner: Masyno Osborn, LLC

Applicant: Subtext Living

Representative: Nick Wood, Esq; Snell and Wilmer, LLP

Staff Recommendation: Approval, subject to stipulations

General Plan Conformity					
General Plan Land Use Map Designation		Residential 15+ dwelling units per acre			
Street Map Classification	Osborn Road	Collector Street	Varies. 40 foot north half street		
	4th Avenue	Local Street	35 foot west half street		

CONNECT PEOPLE AND PLACES CORE VALUE; TRANSIT ORIENTED DEVELOPMENT; LAND USE PRINCIPLE; Encourage high-density housing and high intensity employment uses to locate adjacent or close to transit stations per adopted transit district plans.

The proposal, as stipulated, will benefit from the proximity to light rail through reduced transportation costs to its residents and convenient access to the many destinations along the transit line. The proposal will support the vitality of Midtown Phoenix by adding housing units near the Encanto Village Core, the North Central Employment Center, and the light rail station at Central Avenue and Osborn Road.

July 27, 2022 Page 2 of 19

CELEBRATE OUR DIVERSE COMMUNITIES AND NEIGHBORHOODS CORE VALUE; HEALTHY NEIGHBORHOODS; DESIGN PRINCIPLE: Establish design standards and guidelines for parking lots and structures, setback and build-to lines, blank wall space, shade, and other elements affecting pedestrians, to encourage pedestrian activity and identify options for providing pedestrian-oriented design in different types of development.

The proposal includes design and development standards to encourage walking, bicycling, and transit use. These standards include a shaded streetscape, units fronting onto the public sidewalk, parking situated away from the public street, and onsite amenities.

CONNECT PEOPLE AND PLACES CORE VALUE; BICYCLES; DESIGN PRINCIPLE: Development should include convenient bicycle parking.

The proposal includes bicycle facilities to encourage bicycling and transit use to become a way of life by leveraging its proximity to the light rail station at Central Avenue and Osborn Road and the Phoenix Sonoran Bikeway on 3rd Avenue. Features include secure bicycle parking for residents, convenient racks for guests, and a bicycle repair station for residents.

BUILD THE SUSTAINABLE DESERT CITY CORE VALUE; DESIGN PRINCIPLE: Integrate trees and shade into the design of new development and redevelopment projects throughout Phoenix.

The proposal includes robust tree plantings between the back of curb and the building fronts and a detached sidewalk that will be shaded to 75 percent as stipulated. These improvements will serve create a comfortable pedestrian environment along Osborn Road and 4th Avenue to make the walk from the adjacent neighborhood to the light rail and other nearby amenities more comfortable.

CONNECT PEOPLE AND PLACES CORE VALUE; OPPORTUNITY SITES; LAND USE PRINCIPLE: Promote and encourage compatible development and redevelopment with a mix of housing types in neighborhoods close to employment centers, commercial areas, and where transit or transportation alternatives exist.

The proposal will introduce ownership housing opportunities in Central Phoenix with close access to two light rail stations, a major community park, and the Encanto Village Core. These additional housing opportunities supports goals contained in the Housing Phoenix Plan to preserve and create 50,000 units by 2030. Further, the proposal supports the redevelopment and revitalization of the Encanto Village Core by adding housing units near major redevelopment sites such as the Park Central Mall, major employment centers such as Dignity Health St. Joseph Medical Center, major resident amenities such as nearby grocery stores, and the light rail station at Central Avenue and Osborn Road. The proposal, as stipulated, will support the continued growth continued vitality of Midtown Phoenix and the North Central Employment Center.

July 27, 2022 Page 3 of 19

Applicable Plans, Overlays, and Initiatives

TOD Strategic Policy Framework: Background Item No. 5.

Midtown Transit Oriented Development Policy Plan: Background Item No. 6.

Encanto Village Character Plan: Background Item No. 7.

Tree and Shade Master Plan: Background Item No. 10.

Complete Streets Guidelines: Background Item No. 11.

Housing Phoenix: Background Item No. 12.

Zero Waste PHX: Background Item No. 13.

Surrounding Land Uses and Zoning			
	Land Use	Zoning	
On Site	Medical office, vacant land, and open storage	P-1, C-2, and R-5	
North	Medical center	C-2	
West (south 400 feet)	Office, commercial building	R-5	
West (north 325 feet)	Multifamily residences	R-4	
East (across 4th Ave.)	Two commercial buildings, medical office, and surface parking	R-5, P-1	
South (across Osborn Rd.)	Commercial office	R-5	

Staff Report: Z-29-22-4 July 27, 2022 Page 4 of 19

Walkable Urban Code Transect 5:6 MT				
<u>Standards</u>	<u>Requirements</u>	Site Plan Provisions		
Gross Acres Total Dwelling Units Density	No maximum	4.06 acres 387 units 95.32 units per acre		
Building Height Parking Structure Height	80 feet maximum Less than building height	74 feet Not depicted		
Building Setbacks Primary Frontage (Osborn Rd.)	12 foot maximum	12 feet (Met)		
Secondary Frontage (4th Ave.)	10 foot maximum	10 feet from public utility easement (Met)		
Rear (west)	0 foot minimum	10 feet (Met)		
Parking Minimums 1.0 space per unit of less than 600 square feet regardless of number of bedrooms; 1.3 spaces per efficiency unit; 1.5 spaces per 1 or 2 bedroom unit; and 2 spaces per 3 or more bedroom unit, When the required parking is reserved for residents, additional unreserved parking is required as follows: 0.3 spaces for each efficiency unit and 0.5 spaces per each 1 or 2 bedroom unit and 1.0 space per each 3 or more bedroom unit.	Proposed unit mix: • 1.3 spaces per 89 efficiency units = 116 spaces required • 1.5 spaces per 200 one bedroom units = 300 spaces • 1.5 spaces per 96 two bedroom units = 144 spaces • 2 spaces per six three bedroom units = 12 spaces. Base requirement: 572 spaces	The by-right parking reduction due to light rail proximity is 10 percent. 572 spaces x 0.90 adjusted requirement = 515 spaces 591 spaces (Met)		
Primary Frontage Setback (Osborn Rd.) Secondary Frontage	30 foot minimum or behind building 20 foot minimum with a 10	Behind building (Met) Behind building (Met)		
Setback (4th Ave.)	foot landscape setback	J ,		
Rear (west) Setback	0 foot minimum	N/A		
Streetscape Standards Primary Frontage (Osborn Rd.) Secondary Frontage (4th Ave.)	Minimum sidewalk width of 5 feet and a minimum landscape width of 5 feet	5 foot sidewalk, 5 foot sidewalk detachment (Met) 8 foot sidewalk, 5 foot sidewalk detachment (Met)		

Staff Report: Z-29-22-4 July 27, 2022 Page 5 of 19

Walkable Urban Code Transect 5:6 MT				
<u>Standards</u>	<u>Requirements</u>	Site Plan Provisions		
Lot Requirements				
Lot Coverage	80 percent maximum	86.1 percent (Not Met)		
Primary Frontage (Osborn Rd.)	70 percent minimum	Not depicted		
Frontage Types	All frontages	Storefront		
Entry Requirements	One per 50 feet of primary building frontage	Not depicted		
Secondary Frontage (4th Ave.)	50 percent minimum	Not depicted		
Frontage Types	All frontages	Patio, Stoop & Doorwell (Met)		
Entry Requirements	One per 80 feet of secondary building frontage	Not depicted		
Private Open Space	0 percent of gross required	Not measurable		
Public Open Space (1304.G.)	Minimum 5 percent of gross required	5 percent (Met)		
Pedestrian Accessway (1305.G - H.)	Provided at any point along a frontage that is more than 300 feet from a thoroughfare intersection or existing pedestrian way	Depicted (Met)		
Glazing Requirements				
Primary Frontage (Osborn Ro				
Ground Floor	For commercial frontage types, 75 percent minimum	Not depicted		
Second Floor	25 percent, 10 percent East and West	Not depicted		
Upper Floors	N/A	Not depicted		
Secondary Frontage (4th Ave	e.)			
Ground Floor	25 percent minimum	Not depicted		
Second Floor	25 percent, 10 percent East and West	Not depicted		
Upper Floors	N/A	Not depicted		
*Site plan revision, variance, of administrative relief required.				

July 27, 2022 Page 6 of 19

Background/Issues/Analysis

SUBJECT SITE

This request is to rezone 4.06 acres located at the northwest corner of Osborn Road and 4th Avenue from 0.92 acres of P-1 (Passenger Automobile Parking, Limited), 1.37 acres of C-2 (Intermediate Commercial), and 1.77 acres of R-5 (Multifamily Residence District) to 4.06 acres of WU Code T5:6 MT (Walkable Urban Code, Transect 5:6, Transit Midtown Character Area) for the purpose of multifamily residential.

The site is located within 0.33 miles from light rail, within 0.25 miles from Dignity Health – St. Joseph Medical Center, and within less than 0.125 miles from the Encanto Village Core which has long been envisioned for the greatest intensity in the Village.

SURROUNDING LAND USES AND ZONING

2. The subject site contains one medical office building with surface parking and the remainder is vacant land. The Zoning Sketch Map, included as an exhibit to this report, depicts zoning entitlements for the subject site and the surrounding area. The surrounding area includes a concentration of offices, multifamily developments, and surface parking.

To the north of the subject site is a two-story medical office zoned C-2 which allows a maximum height of two-stories and 30 feet, or up to 48 feet and four stories for multifamily, subject to setbacks.

To the west of the subject site are two distinct land uses, commercial for the southern 400 feet and multifamily for the northern 325 feet. The multifamily portion includes multiple two-story buildings constructed in the 1960s and zoned R-4 which allows a maximum height of 48 feet and four stories, subject to setbacks.

- The commercial portion includes two medical / commercial buildings that
 range in height from three to five- stories. The five-story building, referred to
 as the "5th Avenue Medical Building" in Mid-Century Marvels, was designed
 by Al Beadle, constructed in 1967, and is eligible for historic protections but
 is not presently protected.
- The multifamily portion contains two multifamily complexes with mid-century
 aesthetics that were constructed between 1961 and 1969 per historic aerial
 photographs. While the sites have not been studied for historic eligibility,
 Historic Preservation staff indicated that they have merit and could be part
 of a larger midcentury apartment district in the vicinity.

July 27, 2022 Page 7 of 19

Map and photos of adjacent sites to the west; Source: Planning and Development Department, Google Earth, Mid-Century Marvels.



To the east of the subject site across 4th Avenue are several commercial buildings with associated surface parking areas. The commercial building at the northwest corner of 3rd Avenue and Osborn Road is approximately four-stories in height and zoned R-5 which allows for a maximum height of 48 feet and four stories, subject to setbacks; immediately north of the aforementioned site is a surface parking lot zoned P-1 which does not allow vertical development. The sites north of the P-1 zoned surface parking lot are developed with two medical office uses ranging in height from one- to two-stories and zoned R-5 which allows for a maximum height of 48 feet and four stories, subject to setbacks.

To the south of the subject site across Osborn Road is a two-story historic office located immediately east of a four-story multifamily residential complex. Both are zoned R-5 which allows a maximum height of 48 feet and 4 stories, subject to setbacks. The two-story office building, referred to as the "Lescher and Mahoney Office" in Mid-Century Marvels, was designed by local architect Leslie Mahoney, constructed in 1963, and is eligible for historic protections but is not presently protected.

July 27, 2022 Page 8 of 19





GENERAL PLAN LAND USE MAP

 The General Plan Land Use Map depicts a designation of Residential 15+ dwelling units per acre. The proposed density of 95 dwelling units per acre is consistent with the designation.

The subject site is adjacent to Residential 15+ dwelling units per acre designations

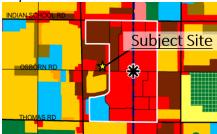
General Plan Land Use Map; Source: Planning and Development Department



to the north, west, and south. The subject site is adjacent to Commercial designations east of the subject site, which also permits multifamily. The subject site is consistent with its General Plan Land Use Map designation and compatible with adjacent designations.

4. The subject site is near the Encanto Village Core on the east, to the north, and to the south. Since the 1980s, the village cores were where the greatest intensity was envisioned in these core areas and this concept remains central to the Connected Oasis vision contained in the 2015 Phoenix General Plan. While just outside of the formal boundary of the Encanto Village Core, by 290 feet and 320 feet from its epicenter at Park Central Mall, the proposal is designed in a

Encanto Village Core; Source: Planning and Development Department



manner that complements broader vision for Midtown Phoenix as articulated through adopted policies, as described in this staff report.

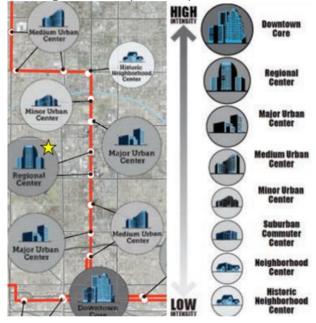
July 27, 2022 Page 9 of 19

5. <u>Transit Oriented Development</u> Strategic Policy Framework:

The Transit Oriented Development Strategic Policy Framework is part of the City's General Plan. The framework identifies planning typologies to describe urban environments.

The subject site is located within 0.33 miles (approximately a six minute walk) from the light rail station located at Osborn Road which is identified as a Regional Urban Center Place Type.

The Regional Urban Center Place Type is characterized by high intensity with building heights typically from five to 10 stories with Transit Oriented Development Strategic Policy Framework, Place Type Map Excerpt; Source: Planning and Development Department



incentive heights of up to 20 stories. Land uses may include office employment, industry cluster, high and mid rise residential, and supportive retail and commercial uses. The proposal for six stories is consistent with the intensity envisioned by the Regional Urban Center Place Type.

6. Midtown TOD Policy Plan:

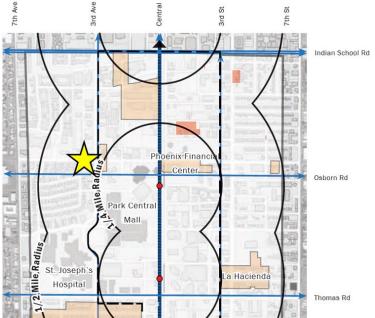
The site is located within the Midtown TOD Planning Area which is bound by 7th Avenue on the west, 7th Street on the east, McDowell Road on the south, and Indian School Road on the north. The policy plan for the Midtown TOD District provides a blueprint for fully achieving the transformative potential of light rail in a sustainable manner.

Changes advocated in the plan can lower transportation costs for residents, create new business opportunities, encourage active, healthy lifestyles, ensure Phoenix increases its competitive advantage in the global marketplace, and improve prosperity by growing the economy in locations with existing infrastructure and public services.

July 27, 2022 Page 10 of 19

> The Midtown TOD District Plan projects a shortfall of 17,520 housing units by 2035 and articulates a goal for more housing and employment in proximity to highcapacity transit. The proposed project will produce 387 housing units, adiacent to existing multifamily on the west, near light rail and the major employment node at Park Central Mall and Dignity Health St. Joseph Medical Center.

Midtown TOD Policy Plan, Walk-Shed Map from Light Rail Excerpt; Source: Planning and Development Department



7. <u>Encanto Village Character Plan</u>:

The Encanto Village Character Plan was approved and adopted into the Phoenix General Plan through General Plan Amendment GPA-1-19. The project advances the following items identified in the Encanto Village Character Plan:

- Land Use Principle: Include a mix of housing types and densities where appropriate within each village that support a broad range of lifestyles.
- Design Principle: Enhance the compatibility of residential infill projects by carefully designing the edges of the development to be sensitive to adjacent existing housing. Create landscape buffers and other amenities to link new and existing development.
- Land Use Principle: Locate land uses with the greatest height and most intense uses within village cores, centers and corridors based on village character, land use needs, and transportation system capacity.

The proposal is for new multifamily units in close proximity to the Encanto Village Core, within a short walk of light rail and a grocery store, and, as stipulated, will create an exceptional pedestrian oriented streetscape along both Osborn Road and 4th Avenue.

July 27, 2022 Page 11 of 19

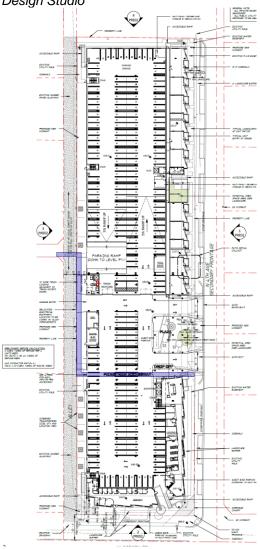
PROPOSAL

8. Site Plan

The applicant is proposing 387 dwelling units in a six-story configuration with parking wrapped by the residential buildings. The site plan depicts vehicle ingress/egress only from 4th Avenue and from the alley and public sidewalks along the east and south property lines that are both shaded and detached. The streetscape along 4th Avenue is especially enhanced with an eight-foot sidewalk, fivefoot landscape detachment, generous building setback to accommodate streetscape features, and the addition of landscape planters in the public right-ofway to provide shade the pedestrian and street environments while also calming traffic.

As described in the applicant's narrative, the proposed development "will include a mix of studio, 1-bedroom, 2-bedroom, and 3-bedroom units ranging in size from approximately 600 square feet to 1,600 square feet in size", will "provide a number of different amenities for its residents", and "due to the significant length of the Property, the design team has also incorporated a landscaped, pedestrian throughfare ..., which creates permeability through the Property around a mid-block

Conceptual Site Plan; Source: Collaborative Design Studio



location on 4th Avenue and allows for better pedestrian movements east and west through the Property."

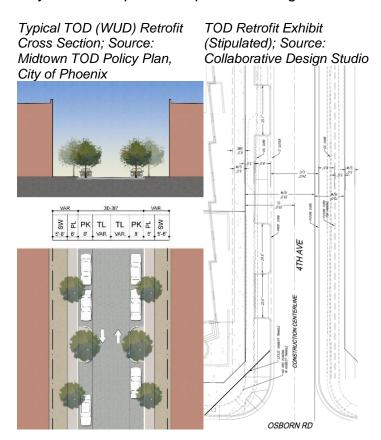
To promote compatibility with the adjacent historically eligible and notable sites to the west, staff is recommending Stipulation No. 1 which requires a minimum 10-foot building setback along the west property line to buffer the proposed development.

July 27, 2022 Page 12 of 19

The Street Transportation Department has proposed a series of stipulations to promote an exceptional streetscape environment and to codify their coordination with the applicant. The stipulations are as follows:

- Stipulation No. 3 to require the sidewalk along Osborn Road to be detached from the back-of-curb by a minimum 10 foot-wide landscape area to align with the cross section on the Street Classification Map. Additionally, this stipulation aligns with goals contained in the Midtown TOD Policy Plan.
- Stipulation No. 6 to require that all existing electrical utilities within the rightof-way that are impacted by the development be placed underground.

Of special note, is the collaboration between the applicant and the Street Transportation Department to add landscape islands within the city right-of-way. These improvements, required by Stipulation No. 4, are align well with the conceptual Walkable Urban Street Cross Section contained in the Midtown TOD Policy Plan. The stipulation requires the developer to construct the west side of 4th Avenue in general conformance to the **TOD Retrofit Exhibit** developed in collaboration between the applicant and the Street Transportation Department.



Due to the length of the parcel exceeding 600 feet, the development will be required to comply with the provisions of Section 1304.G. Large Scale Development of the Walkable Urban Code which, among other things, will 1) require a pedestrian accessway (paseo) to bisect the development and 2) to provide five percent of its gross acreage as publicly accessible open space. The conceptual site plan depicts a pedestrian accessway running east-west through the center of the development and connecting to an alley to facilitate convenient public access toward Safeway grocery store.

July 27, 2022 Page 13 of 19

The conceptual site plan depicts a public "pedestrian accessway" in blue that will bisect the parcel to provide a public access from 4th Avenue toward 5th Avenue. The conceptual site plan depicts publicly accessible open space through perimeter enhancements and a dog park. The above described requirements will be refined and implemented through the City's development review process.

9. Conceptual Building Elevations

The applicant is proposing a six-story residential development that wraps a parking structure and that places amenity spaces near the intersection of 4th Avenue and Osborn Road to serve as a focal point. The conceptual building elevations depict a maximum height of 74 feet with building materials including masonry, stucco, glazing, and several frontage types.

As described in the applicant's narrative, the proposed development's "compatibility with the surrounding area will be notably enhanced through its architectural detailing, which features a variety of colors and materials that are respectful of and pay homage to the midcentury modern design vernacular of other nearby developments, including the Melrose on 5th and the Park Royal apartment communities.... The Project also proposes to locate its leasing and resident amenity space near the 4th Avenue and Osborn Road intersection, as well as locate residential units with direct ground level access along the 4th Avenue frontage. This design will further

Conceptual Elevation Renderings; Source: esg Architecture & Design



VIEW AT OSBORN & 4TH



VIEW ALONG 4TH AT ENTRY PLAZA

enhance the pedestrian experience adjacent to Osborn Road and 4th Avenue by providing active uses at the ground level (which are currently lacking)."

STUDIES AND POLICIES

10. Tree and Shade Master Plan:

The Tree and Shade Master Plan encourages treating the urban forest as infrastructure to ensure the trees are an integral part of the City's planning and development process. Sidewalks on the street frontages should be detached from the curbs to allow trees to be planted on both sides of the sidewalk to provide

July 27, 2022 Page 14 of 19

thermal comfort for pedestrians and to reduce the urban heat island effect.

The proposal aligns with the Tree and Shade Master Plan in the following ways. First, the Walkable Urban Code requires that all public sidewalks be shaded to a minimum of 75 percent at maturity. Second, as required by Stipulation No. 4, the applicant will be required to construct and maintain landscape planters within the 4th Avenue right-of-way which will reduce to total surface area of the street while also shading the remainder with vegetation.

11. Complete Streets Guidelines:

The City of Phoenix City Council adopted the Complete Streets Guiding Principles. The principles are intended to promote improvements that provide an accessible, safe, connected transportation system to include all modes, such as bicycles, pedestrians, transit, and vehicles.

The Walkable Urban Code is designed to facilitate pedestrian, bicycle, and transit-oriented development and includes provisions to advance the goals of the policy guide. Further, as required by Stipulation No. 4, the applicant will be required to construct the 4th Avenue TOD Retrofit improvements which add landscape planters for shade trees and vegetation which will further buffer the detached sidewalks from vehicular traffic while also calming traffic and adding thermal comfort to the street environment. Additionally, as required by Stipulation No. 2, the applicant will be required to incorporate bicycle facilities on their site including secure parking and a bicycle repair station (fix-it station); the purpose of these amenities is to encourage residents to utilize a bicycle for recreation and transportation including on the Phoenix Sonoran Bikeway (3rd Avenue), for multimodal trips on the light rail, and others.

12. Housing Phoenix:

In June 2020, the Phoenix City Council approved the Housing Phoenix Plan. This Plan contains policy initiatives for the development and preservation of housing with the vision of creating a stronger and more vibrant Phoenix through increased housing options for residents at all income levels and family sizes. Phoenix's rapid population growth and housing underproduction has led to a need for over 163,000 new housing units. Current shortages of housing supply relative to demand are a primary reason why housing costs are increasing.

The proposed development supports the Plan's goal of preserving or creating 50,000 housing units by 2030 by contributing to a variety housing types that will address the supply shortage at a more rapid pace while using vacant or underutilized land in a more sustainable fashion.

July 27, 2022 Page 15 of 19

13. Zero Waste Phoenix PHX:

The City of Phoenix is committed to its waste diversion efforts and has set a goal to become a zero waste city, as part of the city's overall 2050 Environmental Sustainability Goals. One of the ways Phoenix can achieve this is to improve and expand its recycling and other waste diversion programs.

Section 716 of the Phoenix Zoning Ordinance establishes standards to encourage the provision of recycling containers for multifamily, commercial, and mixed-use developments meeting certain criteria. The provision of recycling containers was not addressed in the applicant's submittals.

COMMUNITY CORRESONDENCE

14. As of the writing of this report, one letter of community correspondence was received by staff from the owner of the Shorewood Apartments adjacent to the subject site to the west in support of the request.

INTERDEPARTMENTAL COMMENTS

- 15. The Fire Department commented that the site plan must comply with the Phoenix Fire Code, indicated there are no problems anticipated with the case, but noted that the applicant should be aware of requirements for fire apparatus access of appropriate height and width at the back of the building and along 4th Avenue. Further, the Department commented that they do not know the water supply at this site and noted that additional water supply may be required to meet the required fire flow per the Phoenix Fire Code.
- 16. The Street Transportation Department provided a series of stipulations related to the perimeter conditions of the proposed development including the following: Stipulation No. 3 to require a shaded and detached sidewalks along Osborn Road with specifications to comply with the cross section in the Street Classification Map; Stipulation No. 4 to require the west side of 4th Avenue be constructed in general conformance to the TOD Retrofit exhibit which will add tree pockets within the public right-of-way; Stipulation No. 5 to require that 20 feet of the alley be paved to city standards; Stipulation No. 6 to require that any affected overhead electrical utilities be relocated underground; and Stipulation No. 7 to require all improvements in the right-of-way be constructed to ADA standards.
- 17. The Historic Preservation Division of the Planning and Development Department commented on historic properties in the vicinity of the subject site. Of note, they indicated that the 5th Avenue Medical Office designed by Al Beadle located to the immediate west of the site is historically eligible but does not currently have any protections Additionally, they commented that the apartments north of the 5th Avenue Medical Office have not been researched but would likely be eligible for

July 27, 2022 Page 16 of 19

recognition as part of a larger midcentury apartment district in the area. The division notes that the proposal would not necessarily affect the eligibility of adjacent properties, the proposal may put more development pressure on the Al Beadle designed 5th Avenue Medical Office. In recognition of the eligibility and potential eligibility of the adjacent properties to the west, staff is recommending Stipulation No. 1 to require a building setback of 10 feet along the west property line beginning at the south edge of the 5th Avenue Medical Office site; this stipulation language mirrors a requirement that would apply if the sites already had Historic Preservation (HP) zoning.

OTHER

- 18. The site has not been identified as being archaeologically sensitive. However, in the event archaeological materials are encountered during construction, all ground disturbing activities must cease within 33-feet of the discovery and the City of Phoenix Archaeology Office must be notified immediately and allowed time to properly assess the materials. This is addressed in Stipulation No. 8.
- 19. The Aviation Department requires the existence and operational characteristics of Phoenix Sky Harbor Airport be disclosed to tenants and buyers, an avigation agreement be recorded, and that a no-hazard determination be obtained from the FAA. These are addressed in Stipulation Nos. 9 through 11.
- 20. Staff has not received a completed form for the Waiver of Claims for Diminution in Value of Property under Proposition 207 (A.R.S. 12-1131 et seq.), as required by the rezoning application process. Therefore, a stipulation has been added to require the form be completed and submitted prior to preliminary site plan approval. This is addressed in Stipulation No. 12.
- 21. Development and use of the site are subject to all applicable codes and ordinances. Zoning approval does not negate other ordinance requirements. Other formal actions such as, but not limited to, zoning adjustments and abandonments may be required.

Findings

- 1. The development is consistent with the General Plan Land Use Map designation of Residential 15+ dwelling units per acre.
- 2. The proposal, as stipulated, will create a strong pedestrian environment along Osborn Road and 4th Avenue with shaded and detached sidewalks to convey residents safely and comfortably to the Encanto Primary Core and the Osborn Road Light Rail Station.

July 27, 2022 Page 17 of 19

3. The proposal will create additional housing options in line with the Housing Phoenix Plan's goal of preserving or creating 50,000 housing units by 2030.

Stipulations

- 1. There shall be a minimum landscape area of 10 feet in width measured from the west property line (adjacent to alleyway) and beginning 215 feet north of the north right-of-way line of Osborn Road and extending to the northern edge of the subject site. The area shall be planted with minimum 3-inch caliper shade trees placed 20 feet on center or in equivalent groupings, except where utility conflicts and conflicts with building egress such as ramps exist. The conditions of this stipulation shall be approved by the Planning and Development Department.
- 2. The developer shall incorporate bicycle infrastructure as described below and as approved by the Planning and Development Department.
 - a. All required bicycle parking for multifamily use, per Section 1307.H.6.d of the Phoenix Zoning Ordinance, shall be secured parking.
 - b. Guest bicycle parking for multifamily residential use shall be provided at a minimum of 0.05 spaces per unit with a maximum of 50 required spaces near entrances of buildings and installed per the requirements of Section 1307.H of the Phoenix Zoning Ordinance.
 - One bicycle repair station shall be provided and maintained by the developer in areas of high visibility and near secure bicycle parking areas.
- 3. The developer shall construct a minimum 5-foot-wide detached sidewalk and minimum 10-foot-wide landscape strip located between the back of curb and sidewalk along the north side of Osborn Road, as approved by the Planning and Development Department.
- 4. The developer shall construct the west side of 4th Avenue for the length of the project, in general conformance with the 4th Avenue TOD Retrofit exhibit date stamped June 21, 2022, as approved or modified by the Street Transportation Department. The developer shall dedicate necessary sidewalk easement to accommodate the on-street parking and detached sidewalk design. The development project shall be responsible for all landscape and irrigation maintenance located in the right-of-way and sidewalk easement area.

July 27, 2022 Page 18 of 19

- 5. The developer shall pave the 20-foot-wide alley per the City of Phoenix "local street" standards, as approved by the Planning and Development Department.
- 6. The developer shall underground all existing electrical utilities within the public right-of-way that are impacted or require relocations as part of the project. Coordinate with the affected utility company for their review and approval prior to Final Site Plan approval.
- 7. The developer shall construct all streets within and adjacent to the development with paving, curb, gutter, sidewalk, curb ramps, streetlights, median islands, landscaping, and other incidentals as per plans approved by the Planning and Development Department. All improvements shall comply with all ADA accessibility standards.
- 8. In the event archaeological materials are encountered during construction, the developer shall immediately cease all ground-disturbing activities within a 33-foot radius of the discovery, notify the City Archaeologist, and allow time for the Archaeology Office to properly assess the materials.
- 9. Developer to record a Notice to Prospective Purchasers of Proximity to Airport, as required by the State, prior to final site plan approval.
- 10. The developer shall provide documentation to the City prior to final site plan approval that Form 7460-1 has been filed for the development and that the development received a "No Hazard Determination" from the FAA. If temporary equipment used during construction exceeds the height of the FAA and a "NO Hazard Determination" obtained prior to the construction start date.
- 11. The developer shall grant and record an avigation easement to the City of Phoenix for the site, per the content and form prescribed by the City Attorney prior to final site plan approval.
- 12. Prior to preliminary site plan approval, the landowner shall execute a Proposition 207 waiver of claims form. The waiver shall be recorded with the Maricopa County Recorder's Office and delivered to the City to be included in the rezoning application file for record.

July 27, 2022 Page 19 of 19

Writer

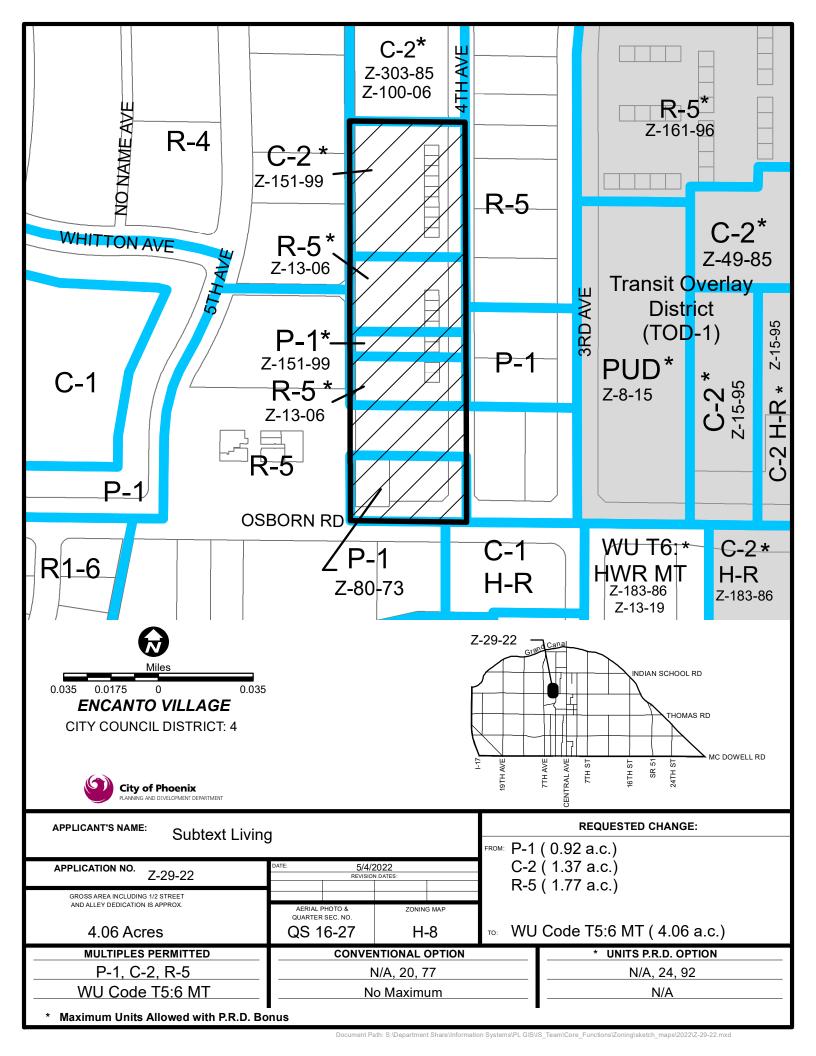
Nick Klimek July 27, 2022

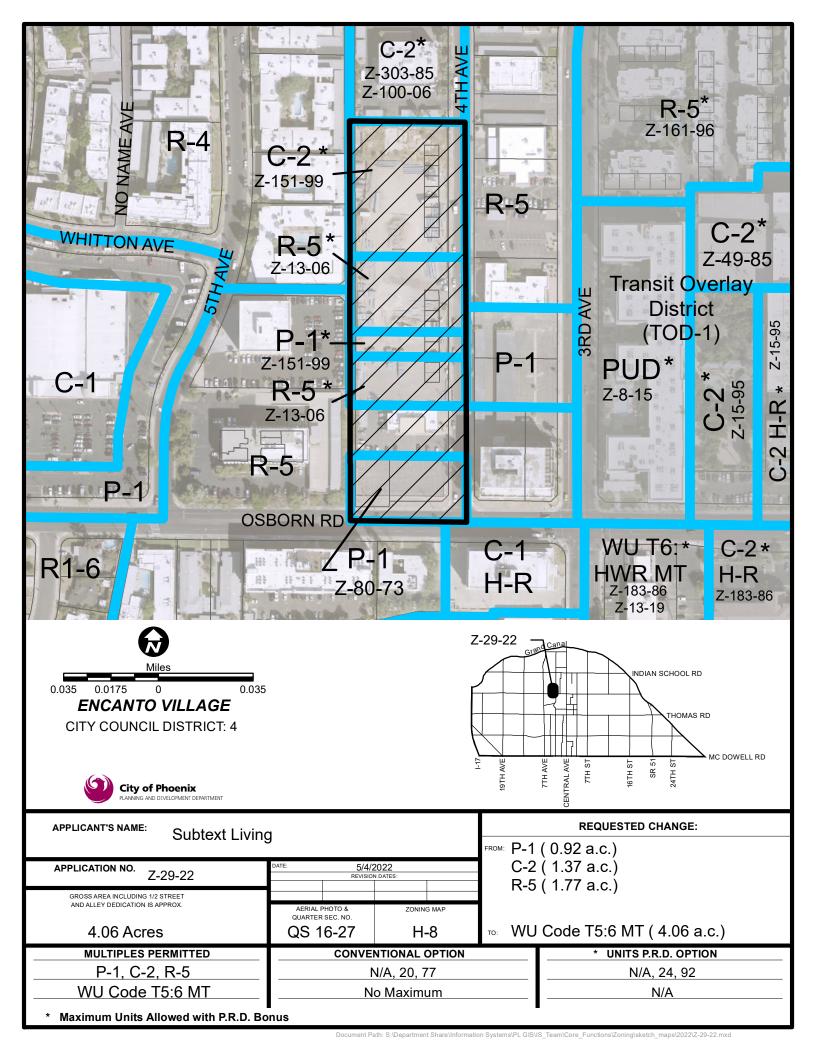
Team Leader

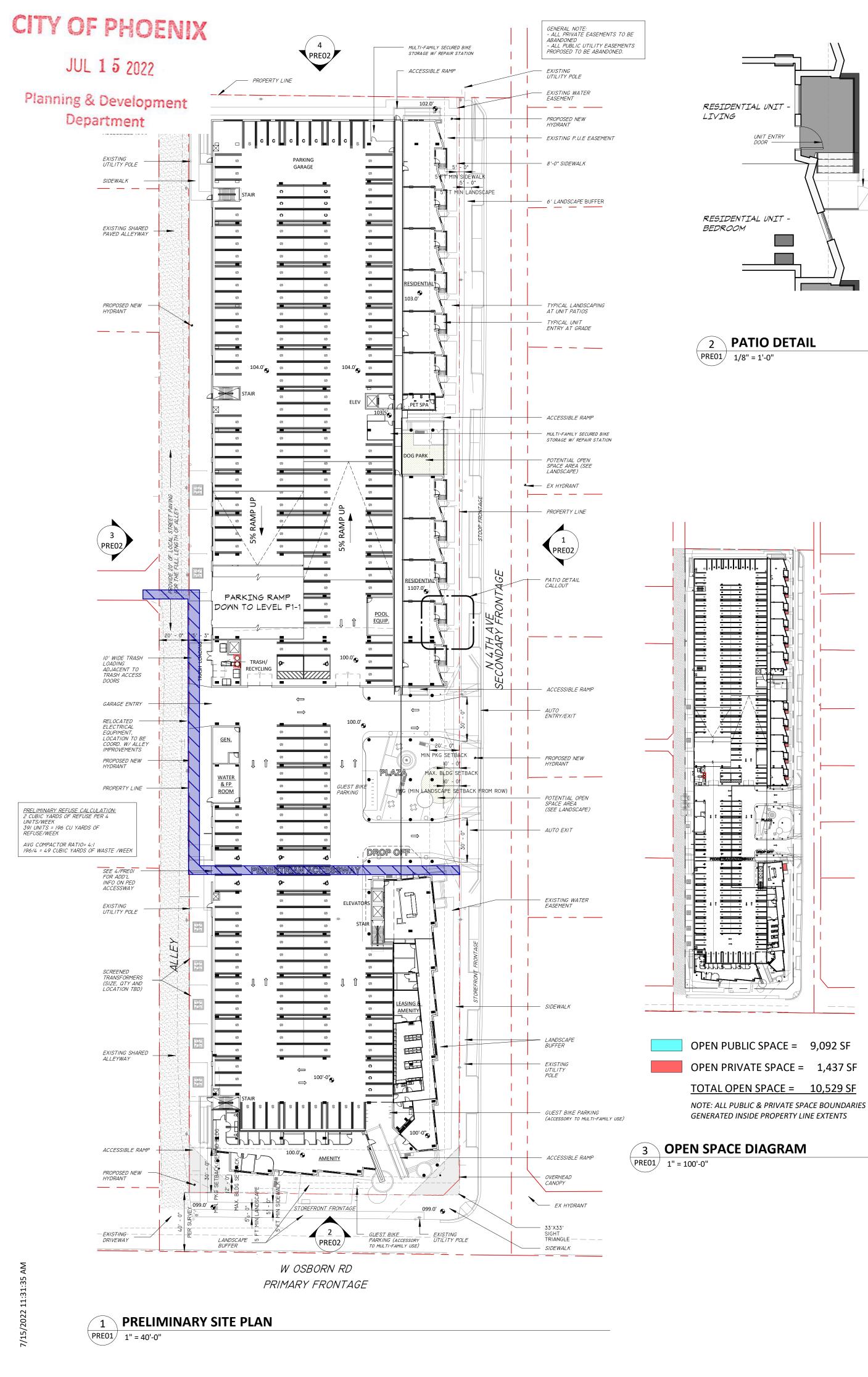
Racelle Escolar

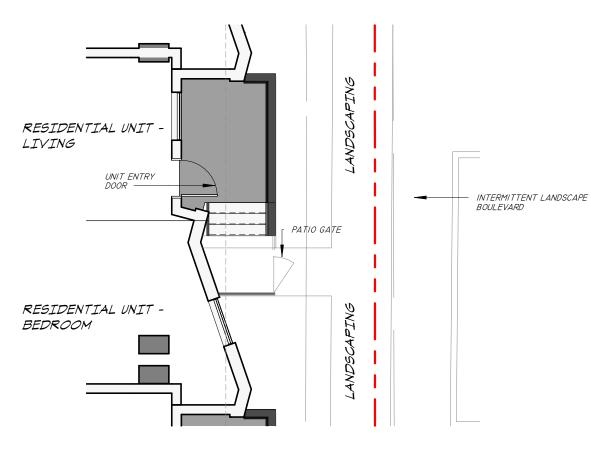
Exhibits

Zoning sketch map
Aerial sketch map
Conceptual Site Plan date stamped July 15, 2022
Conceptual Building Elevations date stamped July 15, 2022
Conceptual Renderings date stamped July 15, 2022
4th Avenue TOD Retrofit exhibit date stamped June 21, 2022
North Central Employment Center Profile (2 pages)
Community Correspondence (1 page)

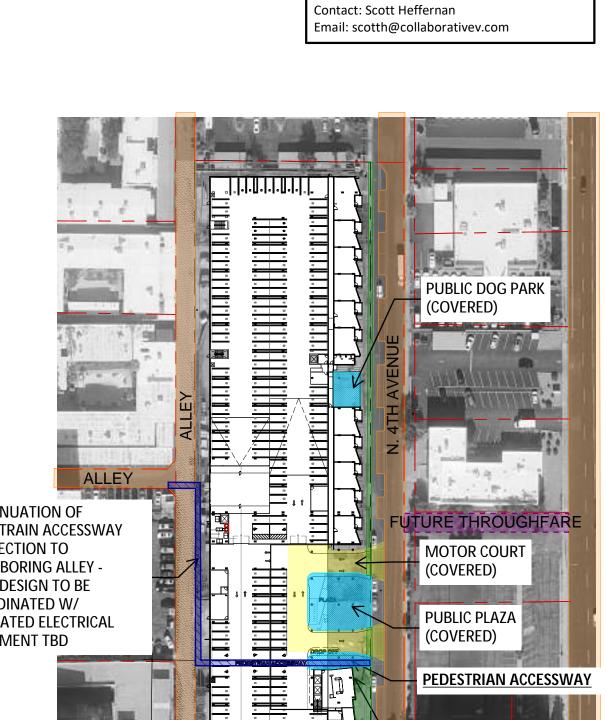








PATIO DETAIL



LEGAL (APPLICANT):

One Arizona Center

Phoenix, AZ 85004

Ph: 602-382-6824

DEVELOPER:

Subtext Living

3000 Locust Street

Ph: 314-396-2835

ARCHITECT:

St. Louis, MO 63103

Contact: Ryan Bumb

Minneapolis, MN 55415

Contact: Maria Ambrose

Ph: 612-339-5508 Fx: 612-339-5382

CIVIL ENGINEER:

Mesa, AZ 85210

Ph: 480-892-3313

Hubbard Engineering

Contact: Shawn Hanrahan

LANDSCAPE ARCHITECT:

Scottsdale, AZ 85251

Ph: 480-347-0590

Collaborative V Design Studio Inc.

7116 East 1st Ave., Suite 103

Contact: Noel Griemsmann

400 E Van Buren Street, Suite 1900

Email: ngriemsmann@swlaw.com

Email: rbumb@subtextliving.com

Elness Swenson Graham Architects, Inc.

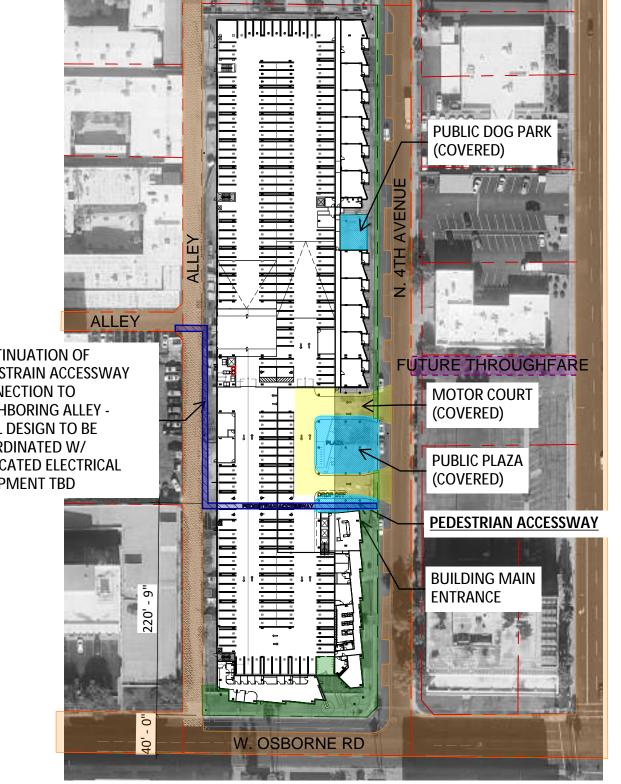
500 Washington Ave. South, Suite 1080

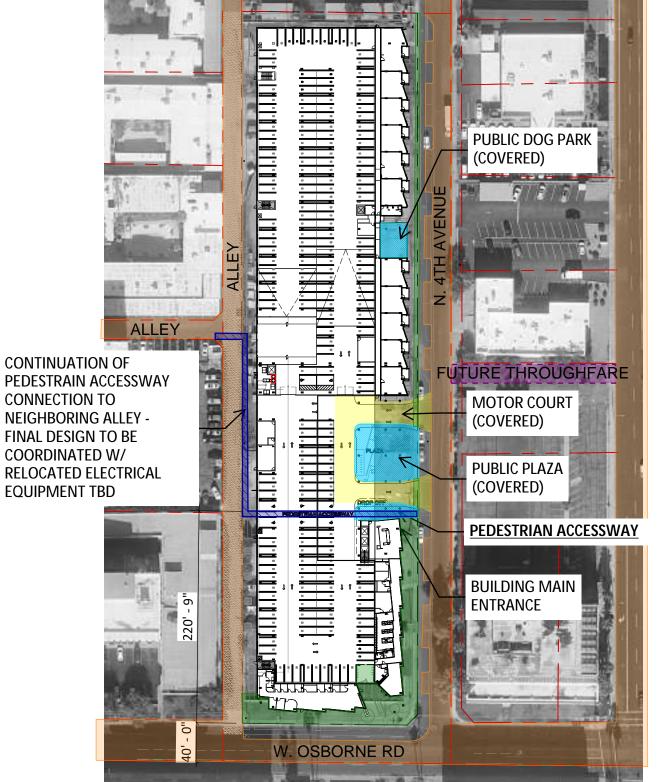
Email: maria.ambrose@esgarch.com

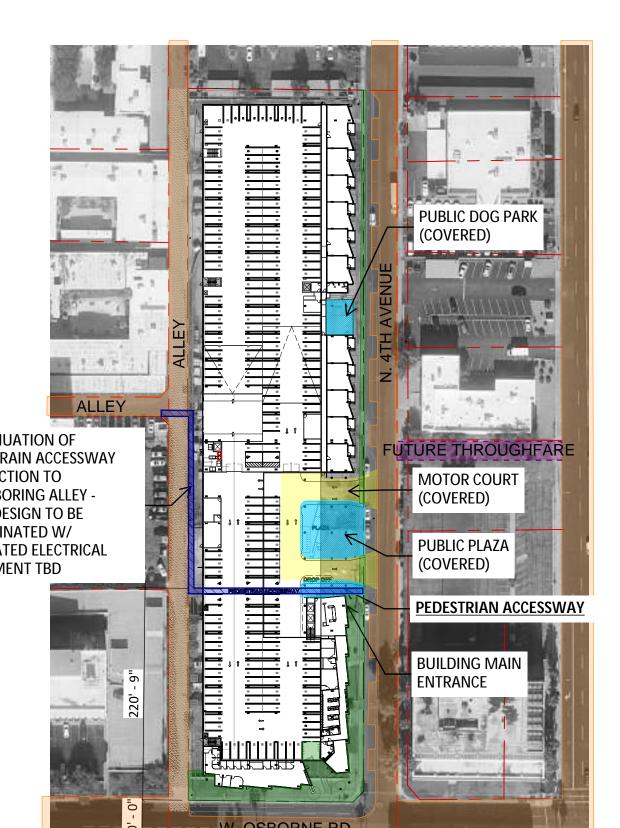
1201 South Alma School Road, Suite 12000

Email: shanrahan@hubbardengineering.com

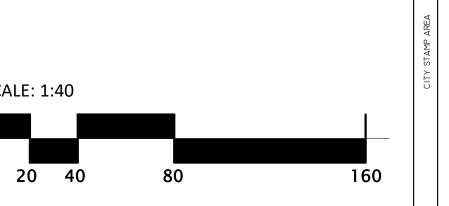
Snell & Wilmer







4 PEDESTRIAN ACCESSWAY DIAGRAM



NOTE: SITE AREA, OPEN SPACE, GSF AND SETBACKS SUBJECT TO CHANGE DUE TO PENDING REVIEW/APPROVAL OF THE PROJECT'S SUBDIVISION

ADDRESSES, EXISTING & ADJ. ZONING

3500 N 4th Ave: Zoned: C-2* (Intermediate Commercial) Zoned: R-5* (Multi-Family Res 43.50 Dwellings/Acre-Base D.) Zoned: P-1* (Parking - Open) Zoned: R-5* (Multi-Family Res 43.50 Dwellings/Acre-Base D.)

Village: Encanto (for all)

3410 N 4th Ave7: Zoned: R-5 (Multi-Family Res 43.50 Dwellings/Acre-Base D.) Village: Encanto

3404 N 4th Ave: - Zoned P-1 (Parking - Open) Village: Encanto

402 W Osborn Rd: - Zoned P-1 (Parking - Open) Village: Encanto

Overall Project Data

Address:

TBD - N 4th Ave & W Osborn Rd Phoenix, AZ 85013

APNs: 118-30-012 3410 N 4th Ave 118-30-288 3500 N 4th Ave 118-30-013 402 W Osborn Rd 118-30-014A 3404 N 4th Ave

Multi-family residential Proposed use: Site Area (Net): 3.113 acres / 135,609 SF Site Area (Gross): 3.911 acres / 170,360 SF **Existing Zoning:** C-1/C-2/R-5/P-1

Walkable Urban Code, T5:6 **Proposed Zoning:** Overlay District: TOD District - Midtown

Building Construction Type Type I-A Levels P2-1 Type III-A Levels 2-6

Dwelling Units

Efficiency 89 units 1 Bedroom 200 units 2 Bedroom 96 units 3 Bedroom 6 units Total Provided: 391 units

Density Provided: 125.60 DUs/acre (net site)

Lot Coverage Allowed: 80% max. (net site) = 0.8 x 135,609 = 108,487 SF Provided: 86.4% (117,193 SF) = 117,193 / 135,609 = .8641

Open Space (site exceeds 600 FT in length) Required: 5% min. (gross site) = 0.05 x 170,360 = 8,518 SF Provided (Open Public Space): 9,092 SF Provided (Open Private Space): 1,437 SF Total Provided: 10,529 SF (Refer to Open Space Diagram)

Building Height Allowed: 80 FT max. (T5:6; to T.O. flat roof surface) Provided: 80 FT max., 6 stories (Refer to

Conceptual Building Elevations) **Building Stepbacks** not required in T5:6* Parking Structure: n/a* *not adjacent to a single-family nor historic district

Parking -- Resident (unreserved) 599 SF or Less 1 per unit (of unit sz 599 SF or less)

> Efficiency 1.3 per 89 units = 115.7 = 116 spaces 1 Bedroom 1.5 per 200 units = 300 spaces 2 Bedroom 1.5 per 96 units = 144 spaces 3 Bedroom 2 per 6 units = 12 spaces Base Required: 572 spaces Transit Reduction: 58 spaces (10%) Total Required: 514 spaces Total Provided: 591 spaces

Bike Parking Total Required - Multi Family: .25 per residential unit or 50 max = .25 x 391 = 97.75 = 98 (50 max required) Total Required - Guest:

 $= .05 \times 391 = 19.55 = 20 (50 \text{ max required})$ Total Provided: 70 **Refuse Calculation**

2 cubic yards per 4 units per week Total: 391 units = 196 cubic yards or refuse per week Average compactor ratio = 4:1

Total: 196/4 = 49 cubic yards of waste per week

Building Frontages

Primary Required: 70% min. (Primary Frontage - Osborn) Secondary Required: 50% min. (Secondary Frontage - 4th)

Glazing (residential projects to use T4 standards, below) Osborn ROW: Ground Floor: min. 25% at 3-8 FT above grade* *Storefront Frontage Ground Floor: min. 75% of ground floor Second Floor: min. 25% at 3-8 FT above grade

Upper Floors: n/a 4th ROW: Ground Floor: min. 25% at 3-8 FT above grade** **Storefront Frontage Ground Floor: min. 50% of ground floor Second Floor: min. 10% at 3-8 FT above grade

Upper Floors: n/a Alley (Side): n/a, not street ROW North (Rear): n/a, not street ROW

Setbacks (Bldg) Osborn (Primary): min. N/A, 12 FT max. 4th (Secondary): min. N/A, 10 FT max. Alley (Side): 0 FT min., max. N/A North (Rear): 0 FT min., max. N/A

Setbacks (Parking) Osborn (Primary): 30 FT min. or behind bldg 4th (Secondary): 20 FT min., 10 FT landscape setback from street ROW

Alley (Side): 0 FT min. North (Rear): 0 FT min.

Setbacks (Streetscape & Landscape) Osborn (Collector): min. 5 FT sidewalk Osborn (Collector): min. 5 FT landscape width 4th (Collector): min. 5 FT sidewalk 4th (Collector): min. 5 FT landscape width under the laws of the State of Arizona

Signature

Typed or Printed Name

License # Date

ARCHITECTURE & DESIGN

500 Washington Avenue South, Suite 1080

Minneapolis, MN 55415

p 612.339.5508 | f 612.339.5382

www.esgarch.com

I hereby certify that this plan, specification, or

report was prepared by me or under my direct

supervision and that I am a duly licensed architect

LOCAL PHOENIX

3404 N 4th Ave,

Phoenix, AZ 85013

ORIGINAL ISSUE: 01/27/22

REVISIONS

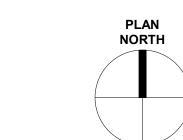
Description

Date

222506

PROJECT NUMBER Author Checker DRAWN BY CHECKED BY

KEY PLAN



LOCAL PHOENIX

REZONING APP SITE PLAN

PRE01

SCALE: 1:40 0 20 40

PLAT THROUGH CITY OF PHOENIX.

KIVA PROJECT #: 22-648 FACT: 2201073 ZONING: Z-29-22-4 Q.S. #: 16-27 SDEV #: 2200084

GENERAL ELEVATION NOTES:

BUILDING HEIGHT:

ALLOWED: 80 FT MAX (T5:6; T.O. FLAT ROOF SURFACE)
 BUILDING HEIGHT TAKEN FROM TOP OF CURB AT W. OSBORN ROAD TO TOP OF ROOF SURFACE

CITY OF PHOENIX

JUL 1 5 2022

Planning & Development Department





BUILDING ELEVATION - OVERALL SOUTH

PRE02 1" = 30'-0"

PRE02 1" = 30'-0"

1 BUILDING ELEVATION - OVERALL EAST
1" = 30'-0"





BUILDING ELEVATION - OVERALL WEST

1" = 30'-0"

LOCAL PHOENIX

3404 N 4th Ave, Phoenix, AZ 85013



500 Washington Avenue South, Suite 1080 Minneapolis, MN 55415 p 612.339.5508 | f 612.339.5382 www.esgarch.com

I hereby certify that this plan, specification, or

supervision and that I am a duly licensed architect

report was prepared by me or under my direct

under the laws of the State of Arizona

Signature

Typed or Printed Name

License # Date

NOT FOR LUCTION

ORIGINAL ISSUE: 03/15/22

Date

REVISIONS

No. Description

Checker

CHECKED BY

222506 PROJECT NUMBER

Author DRAWN BY

KEY PLAN

LOCAL PHOENIX

BUILDING ELEVATIONS

PRE02

CITY OF PHOENIX

Planning & Development Department



SW CORNER VIEW AT OSBORN & 4TH



AERIAL VIEW ALONG ALLEY



AERIAL VIEW ALONG 4TH AT MOTOR COURT & LEVEL 2 AMENITIES



VIEW ALONG 4TH LOOKING NW



VIEW ALONG 4TH AT DOG PARK



NE CORNER VIEW ALONG 4TH

LOCAL PHOENIX

3404 N 4th Ave, Phoenix, AZ 85013



500 Washington Avenue South, Suite 1080 Minneapolis, MN 55415 p 612.339.5508 | f 612.339.5382 www.esgarch.com

I hereby certify that this plan, specification, or

report was prepared by me or under my direct

supervision and that I am a duly licensed architect under the laws of the State of Arizona

Typed or Printed Name

ORIGINAL ISSUE: 03/30/22 **REVISIONS**

Description

222506 PROJECT NUMBER

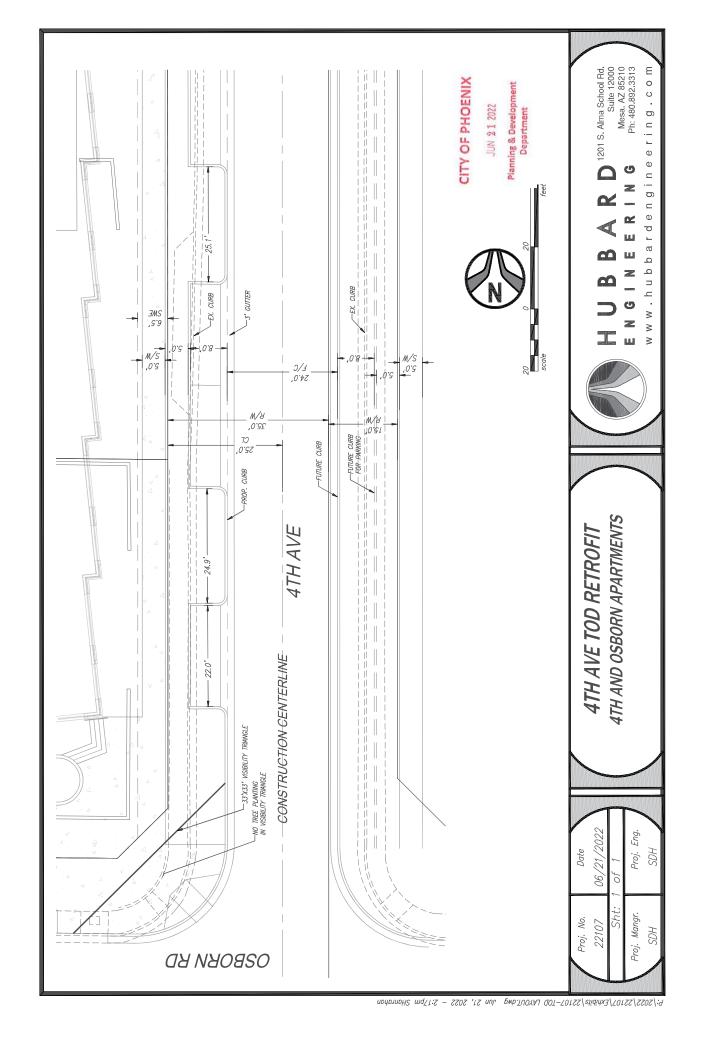
Checker CHECKED BY

KEY PLAN

LOCAL PHOENIX

RENDERINGS

PRE03





City of Phoenix Employment Center Profile

NORTH CENTRAL

The North Central employment center offers an exceptional location in one of the city's premier office corridors.

This employment center extends from McDowell Road north to Camelback Road between Seventh Street and Seventh Avenue. The North Central area includes high-rise office and residential buildings surrounded by historic single family neighborhoods, parks and cultural amenities.



- Access to a large executive and professional workforce
- Advanced telecommunications infrastructure
- Large inventory of office space
- Competitive lease rates
- Superior accessibility to key business and financial services

Labor Force Accessibility and Skills

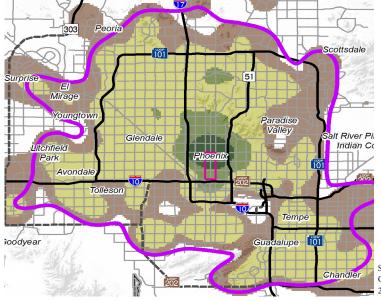
The North Central employment center offers excellent access to a large portion of the metro area's 1.7 million workers. Approximately 770,000 young, well-educated workers reside within a 30 minute drive time. High concentrations of service and health care workers live within 10 to 20 minutes. In addition, about 16 percent of the workforce living within a 20 minute drive time is made up of executives, managers and technical professionals.

Projected growth for this area will result in close to 170,000 new residents within a 30 minute drive time by 2020, providing a continually expanding labor pool.³

1, 2, 3 Claritas, 2015.

Employment by Occupation						
Workforce	10 Min. Drive		20 Min. Drive		30 Min. Drive	
	Number	%	Number	%	Number	%
Management	7,416	7	57,595	8	131,498	9
Engineering & Science	2,224	2	16,777	2	36,046	3
Healthcare & Education	11,089	10	82,493	11	170,387	12
Service	16,173	15	109,119	15	195,911	14
Sales	10,112	9	81,075	11	167,369	12
Clerical & Admin. Support	15,143	14	117,524	16	219,346	16
Construction	8,978	8	48,001	6	71,611	5
Production	6,210	6	39,874	5	64,441	5
Trans./Material Mover	6,373	6	46,614	6	76,283	5
Total	83,718		599,072		1,132,892	
Source: Claritas, 2015.						

Commute Shed



Commuters who travel to Employment Corridor per Square Mile

4 to 10 10 to 25

25 to 50

More than 50

Phoenix North Central Job Center

Phoenix North Central Job Center Catchment Area

Source: Maricopa Association of Governments, TRP Reduction Database, 2013

Equal Opportunity Employer/Program. Auxiliary Aids and services are available upon request to individuals with disabilities. Products and services made available through Federal Funding provided by the Workforce Investment Act.

Sites and Buildings

The North Central employment center offers a large inventory of office and commercial space mixed with a variety of hotel and residential developments. From high-rise office buildings and condominiums to palm tree-lined streets of historic single-family neighborhoods, diversity enhances the appeal of this conveniently located area.

The area has about 14.5 million square feet of existing office space in close proximity to downtown. For companies that require build-tosuit space, there are prime commercial high-rise parcels available.4

The map to the right highlights the type of community real estate in the North Central area. Our team can provide more detail, custom information based on your requirements.

4 CoStar Realty Information Inc., 2015

Connectivity

The North Central employment center features modern, reliable telecommunications infrastructure that is supported by multiple providers. These providers are able to offer specialized capabilities such as complete digital infrastructure, T-1 (DS1) lines, T-3 (DS3) lines, self-healing fiber ring architecture and highspeed data communications. Local exchange carriers with service in the North Central area include CenturyLink and Cox Communications.

Infrastracture

Abundant and reliable power sources are available from a highly advanced network system that provides redundant feeds from multiple sub-stations.

The North Central employment center enjoys easy access to a modern network of urban freeways and arterial streets. This employment center has excellent transit service and is located along the METRO light rail transit line that connects the area to downtown Phoenix, Phoenix Sky Harbor International Airport and surrounding cities.

For businesses that require convenient air access, Phoenix Sky Harbor International Airport is located just 15 minutes away. The airport is one of the busiest in the U.S. based on passenger traffic and offers more than 830 daily non-stop flights to nearly 80 domestic destinations and 13 international destinations.⁵

5 Phoenix Sky Harbor International Airport, 2015.

Existing and Planned Development

- 1. Century Link Tower 586,403 sq. ft. Office
- 2. Viad Tower Phase II 478,488 sq. ft. Office - Proposed
- 3. Phoenix Corporate Tower 445,811 sq. ft. Office
- 4. Phoenix Plaza Tower II 419.453 sa. ft. Office
- 5. Phoenix Plaza Tower I 418,613 sq. ft.
- 6. Younan Central Plaza 405.693 Office
- 7. 2800 Tower 364,533 sq. ft. Office
- 8. 3550 Tower 287,269 sq. ft.
- 9. Park Central Bldg 7 224,953 sq. ft. Office
- 10. Security Title Plaza 219,032 sq. ft. Office

Source: CoStar Realty Information Inc., 2015



Amenities and Attractions

The exciting **Phoenix Arts District** includes the Phoenix Art Museum and Theater, the Playhouse on the Park and the internationally renowned Heard Museum of Native American Art. Steele Indian School Park, located at the northeast corner of Central Avenue and Indian School Road, features an expansive 15-acre entry garden, several historical buildings depicting the history of Phoenix Indian School, an amphitheater with seating for 1,500, a 2.5-acre bird-shaped lake and waterfall and a 15-acre neighborhood park. Located in the heart of the North Central employment center, Park Central is a 500,000 square foot mixed-use redevelopment featuring offices, retail. restaurants and business-oriented hotels. In addition, there are a number of new luxury apartment developments in the area that provide a variety of housing options for workers and support continued office and retail development.

Major Area Employers

CenturyLink

Telecommunications

Deloitte LLP

Accounting and Management Consulting

Fennemore Craig Law Firm

SCF Arizona

Direct Property and Casuality Insurance - HQ

Viad Corporation

Business Services - HQ

PricewaterhouseCoopers

Accounting and Management Consulting Dignity Health

Hospital Administration

IBM Corporation

Administrative Operations

U-Haul International

Leasing Services - Corp. HQ

Xerox Corporation

Copiers and Office Products

BMO Harris Bank

Banking and Financial Services

Source: Maricopa Association of Governments, 2013





To:

Nick Klimek

Village Planner at City of Phoenix

July 22, 2022

From: Robert Meyers

Owner of Shorewood Apartments

3601 N. 5th Avenue

Phoenix, Arizona 85103

Nick

I am writing this letter in support of the proposed project at the Northwest Corner of 4th and Osborn Road in Phoenix, Arizona which consists of 387 units and 586 parking spaces. My property backs up to the proposed project and borders the alley that runs North to South intersecting Osborn Road.

I received a notification of proposed rezoning regarding the proposed project in April of this year. The proposal included repaying of the alley mentioned above. However, there is an alley that runs perpendicular (East/West) to the North/South alley from North 5th Avenue that intersects the North/South alley which is not part of the proposed project and therefore not part of the repaving scope of work. This alley borders the south side of the Shorewood apartments.

I contacted the project to discuss whether they would be willing to repave the alley running East/West. The proposed project will have an entrance to the parking garage off the North/South alley as well as access to all the trash bins. My concern was the East/West alley is in poor condition and not able to accommodate the potential additional traffic of 387 units and 586 parking spaces. Tenants of the new project may find it easier to enter the parking garage using the 5th Avenue alley rather than accessing the North/South alley off Osborn. Also, there is commercial shopping located off North 5th Avenue at the intersection of Osborn. Even if only 10% to 20% of the cars used the alley it could mean an additional 120 to 240 exits and entrances every day.

I called the project, to express my concerns, and was referred to one of the project representatives. She listened and advocated for me with project management. By July 1, she responded that the developer had agreed to repave the East/West alley at their expense.

I want to express my appreciation to the developer for listening to my concerns and be willing to modify their plans at considerable expense. I think this shows a genuine commitment to working for the benefit of the community. On a personal note, it will benefit my tenants at Shorewood and I believe will benefit the tenants of the proposed project.

If you would like to discuss further, my e-mail is rlmeyers1@cox.net and my telephone is (702)897-5577.

Thank You

Robert Meyers

Owner Shorewood Apartments