

## Staff Report: Z-33-16-1

July 11, 2016

Deer Valley Village Planning Committee Hearing Date:	July 21, 2016
Planning Commission Hearing Date:	August 4, 2016
Request From:	C-O (1.74 acres)
Request To:	C-1 (1.74 acres)
Proposed Use:	Auto Parts and Supplies, Retail
Location:	Approximately 435 feet north of the northwest corner of 19 <sup>th</sup> Avenue and Union Hills Drive
Owner:	Chitra and Nagesh Gidwani
Applicant's Representative:	Adam Baugh, Withey Morris PLC
Staff Recommendation:	Approval, subject to stipulations

General Plan Conformity					
General Plan Land Use Designation Commercial					
Street Map Classification	19 <sup>th</sup> Avenue	Major Arterial	65-foot west half street		
CONNECT PEOPLE	AND PLACES CO	ORE VALUE			
OPPORTUNITY SITES; LAND USE PRINCIPLE: Support reasonable levels of increased intensity, respectful of local conditions and surrounding neighborhoods.					
It is reasonable to support an increase to C-1 zoning at the subject site. The site has been designed to be respectful of the neighborhood to the north, and stipulations have been proposed to ensure that the site is developed with the proposed building and landscape setbacks, as well as increased landscape requirements along the north property line.					

### STRENGTHEN OUR LOCAL ECONOMY CORE VALUE

ENTREPRENEURS AND EMERGING ENTERPRISES; LAND USE PRINCIPLE: Encourage land uses that promote the growth of entrepreneurs or new businesses in Phoenix in appropriate locations.

The proposed zoning will allow the opportunity for a new business to locate in Phoenix, on the subject site.

### <u>CELEBRATE OUR DIVERSE COMMUNITIES AND NEIGHBORHOODS CORE</u> <u>VALUE</u>

CERTAINTY AND CHARACTER; LAND USE PRINCIPLE: New development and expansion or redevelopment of existing development in or near residential areas should be compatible with existing uses and consistent with adopted plans.

CERTAINTY AND CHARACTER; DESIGN PRINCIPLE: Create new development or redevelopment that is sensitive to the scale and character of the surrounding neighborhoods and incorporates adequate development standards to prevent negative impact(s) on the residential properties.

# CERTAINTY AND CHARACTER; DESIGN PRINCIPLE: Require appropriate transitions/buffers between neighborhoods and adjacent uses.

The proposed zoning will allow for the site to develop with a neighborhood retail use that is designed to be sensitive to the neighborhood to the north. Appropriate building and landscape setbacks have been proposed and stipulated. Additional landscaping beyond the standard requirements has also been recommended as a stipulation. A spiny cacti variety is recommended to be planted along the north property line to discourage any negative activities from occurring. The proposed new development will also contribute to ongoing enhancements that are occurring in the area.

Surrounding Land Uses/Zoning					
	Land Use	Zoning			
On Site	Vacant	C-0			
North	Single-family residential	R1-8			
South	Post office	PSC			
East Shopping center C-2		C-2			
WestSelf-storage facilityC-O (Approved C-2 SP)					

C-1 (Neighborhood Retail)					
<u>Standards</u>	Requirements	Proposed			
Building Setbacks					
Street	Minimum 20', Average 25'	Met – 103'			
Interior sides					
Norti	<u>1</u> 50'	Met – 64'			
South	10'	Met – 10'			
Wes	t 0'	Met – 188'			
Landscape Setbacks					
Street	Minimum 20', Average 25'	Met – 25'			
Interior sides					
Nortl	<u>1</u> 0'	Met – 10'			
South	10'	Met – 10'			
Wes	t 0'	Met – 10'			
Lot Coverage	Maximum 50%	Met – 16%			
Building Height	Maximum 30'	Met - 21'			
Parking	Minimum 23 spaces	Met – 43 spaces			

### Background/Issues/Analysis

- 1. This is a request to rezone a 1.74-acre site from C-O (Commercial Office) to C-1 (Neighborhood Retail) to allow for retail sales of auto parts and supplies.
- 2. The property has a General Plan Land Use Map designation of Commercial, as do properties to the south, east, and west. The adjacent properties to the north have a land use designation of Residential 3.5 to 5 dwelling units per acre. The



Staff Report: Z-33-16-1 July 11, 2016 Page 4 of 7

rezoning proposal is consistent with the current General Plan land use designation.

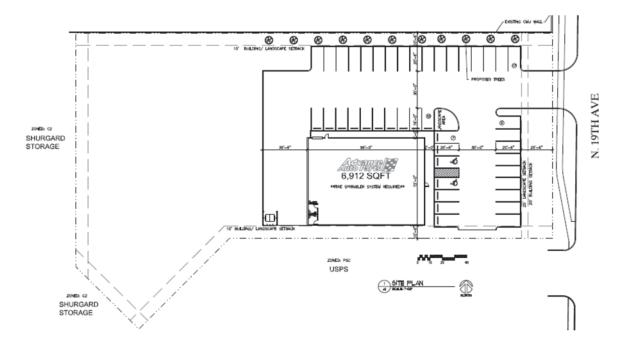
3. Currently, the subject site is vacant. The properties immediately to the north are singlefamily residences zoned R1-8 (Single-Family Residence District). Properties to the west. across 19<sup>th</sup> Avenue, are occupied by commercial uses and zoned C-2 (Intermediate Commercial). The commercial uses include general retail. convenience market and fuel station, child care, and restaurants. The



property to the south is a post office that is zoned PSC (Planned Shopping Center). The property to the west is a self-storage facility zoned C-O (Commercial Office), with approved C-2 SP (Intermediate Commercial, Special Permit) zoning specifically for a mini-storage facility.

- 4. The approval of Rezoning Case No. Z-156-80 established the C-O zoning on the site, subject to stipulations on July 7, 1980. The site never developed for commercial office use. Subsequently, a rezoning request to C-1 zoning was requested in 2003 through Rezoning Case No. Z-42-03-1. At the time, staff was not supportive of the request because C-O zoning is a more appropriate buffer adjacent to residential uses and there were adequate neighborhood and general commercial services in the vicinity. The rezoning case was ultimately withdrawn after the Planning Commission hearing. The site has still not developed and recently there has been more interest to develop and locate commercial uses in the area. Some of the newer developments and businesses in the area include Dunkin Donuts, and the rental car facility on the east side of 19<sup>th</sup> Avenue is seeking an expansion of their services. C-1 zoning is a neighborhood commercial zoning district and restrictions can be placed through stipulations to ensure that development occurring on the site will be compatible with the adjacent residential uses.
- 5. The proposed site plan depicts the addition of a 6,912-square foot building for retail sales of auto parts. The proposed building and landscape setbacks are both meeting and exceeding the minimum setback requirements. Parking is proposed on the north and east sides of the building. The refuse collection is

proposed on the south end of the site behind the proposed building. A large vacant area is proposed to remain on the west portion of the site. Part of this vacant area will be used for retention and landscaping. There may be an opportunity to develop another C-1 use on the vacant portion of the site. Sufficient building and landscape setbacks are proposed adjacent to the single-family residential development to the north, however additional stipulations have been recommended to ensure that adequate buffering is provided.



6. Staff is recommending stipulations to ensure that specific building and landscape setbacks are maintained. Since there is a possibility that the site may be developed in phases, a stipulation is recommend to require that all landscape improvements be provided at the first phase of development. Additionally, staff is recommending a stipulation to require that prickly pear cactus, or some other spiny cacti variety, be planted in a continuous row and semi continuous row along the north property line. This will provide additional screening and security for the residential properties north of the subject site.

Stipulations have not been recommended regarding the proposed building elevations (attached). The standard building design review requirements will apply.

- 7. The Street Transportation Department does not require any specific right-of-way dedications or improvements, however any improvements related to ADA accessibility standards shall be completed.
- 8. The Archaeology Office has stated that no archaeological work is necessary, however if any materials are encountered then ground-disturbing activities shall cease and the Archaeology Office must immediately be notified.

- 9. The Aviation Department has reviewed the rezoning application submittal and requests that the following item be completed prior to approval:
  - That the property owner record a Notice to Prospective Purchasers of Proximity to Airport in order to disclose the existence, and operational characteristics of Phoenix Deer Valley Airport to future owners or tenants of the property.

The form and content of such documents shall be according to the templates and instructions provided which have been reviewed and approved by the City Attorney.

- The City of Phoenix Floodplain Management division of the Street Transportation Department has determined that this parcel is not in a Special Flood Hazard Area (SFHA), but is located in a Shaded Zone X, on panel 1290 L of the Flood Insurance Rate Maps (FIRM) dated October 16, 2013.
- 11. The Water Services Department has noted that there are no water infrastructure concerns with the proposed zoning, however a sewer main extension shall be required.
- Development and use of the site is subject to all applicable codes and ordinances. Zoning approval does not negate other ordinance requirements. Other formal actions such as, but not limited to, zoning adjustments and abandonment may be required.

### **Findings**

- 1. The request is consistent with the General Plan Land Use Map designation of Commercial.
- 2. The proposed zoning, as stipulated, is consistent with the commercial development in the area and will allow for the site to develop with a neighborhood retail use that serves the surrounding community and is designed to be sensitive to the adjacent neighborhood.

### **Stipulations**

- 1. A minimum 60-foot building setback shall be provided from the single-family residential zoning district to the north for the building proposed on the site plan date stamped May 19, 2016.
- 2. A minimum 25-foot building and landscape setback shall be provided along the street side.
- 3. All perimeter landscaping within the rezoning area shall be installed in the first phase of development.

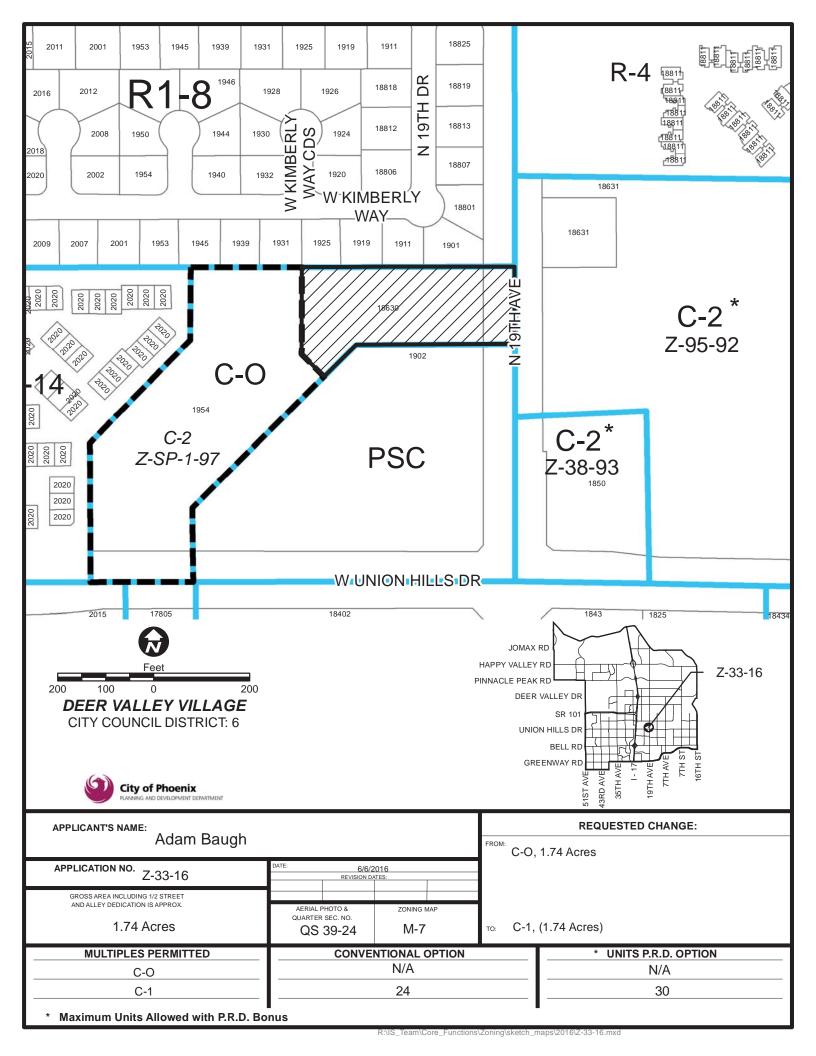
- 4. In addition to the required landscape material along the north side of the site, a variety of prickly pear cactus, or similar spiny cacti variety, as approved by the Planning and Development Department, shall be planted per the following specifications:
  - a. The west 200 feet of the north landscape setback shall include a variety of minimum 5 (five)-gallon prickly pear cactus, planted three (3) feet from the north wall and three (3) feet on center to grow into a continuous row at full maturity.
  - b. The remaining north landscape setback shall include a variety of minimum 5 (five)-gallon prickly pear cactus, planted three (3) feet from the north wall and 10 feet on center or equivalent groupings.
- 5. The developer shall construct all streets adjacent to the development with paving, curb, gutter, sidewalk, curb ramps, streetlights, landscaping and other incidentals as per plans approved by the Planning and Development Department. All improvements shall comply with all ADA accessibility standards.
- 6. The property owner shall record a Notice to Prospective Purchasers of Proximity to Airport in order to disclose the existence, and operational characteristics of Phoenix Deer Valley Airport to future owners or tenants of the property. The form and content of such documents shall be according to the templates and instructions provided which have been reviewed and approved by the City Attorney.

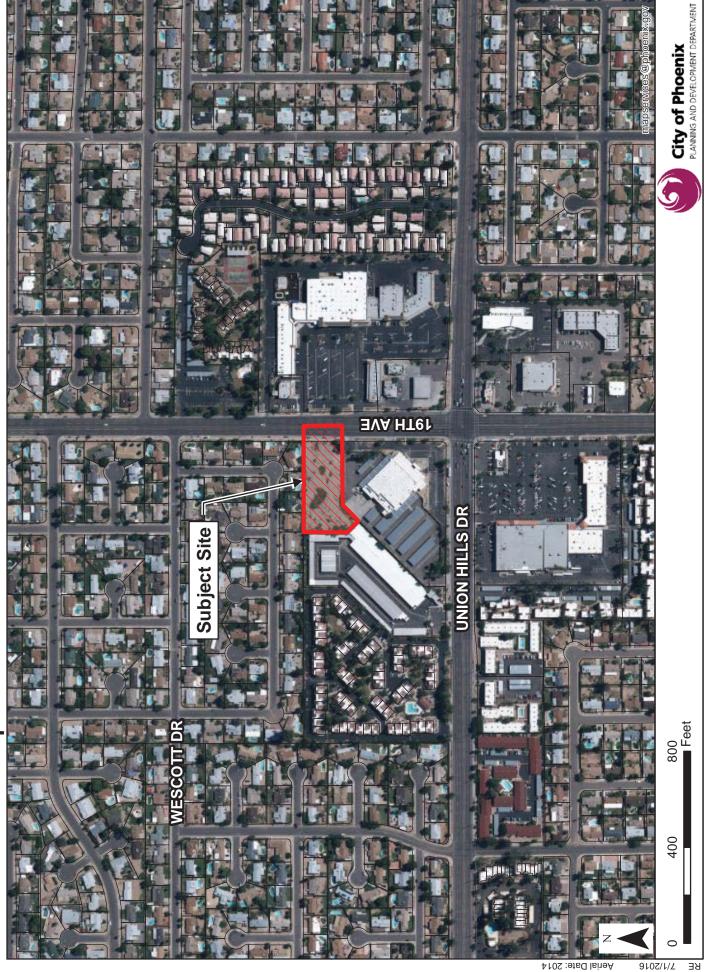
<u>Writer</u> Racelle Escolar 7/11/2016

<u>Team Leader</u> Joshua Bednarek

### **Attachments**

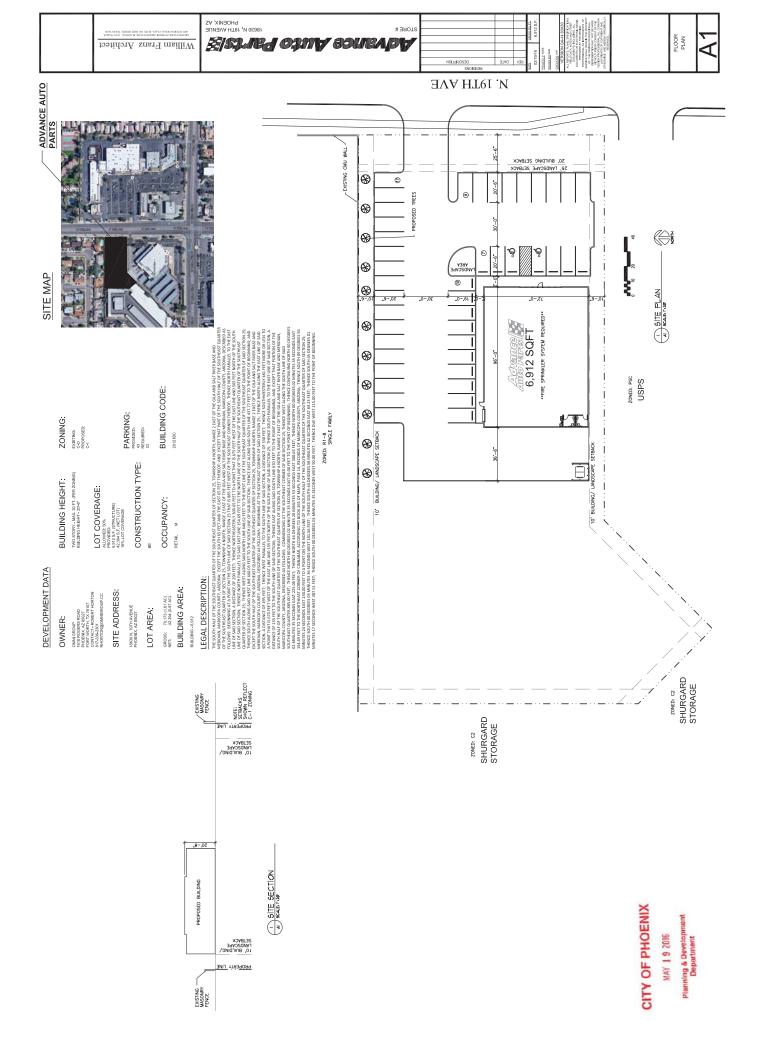
Sketch Map Aerial Site Plan date stamped May 19, 2016 Elevations date stamped May 19, 2016

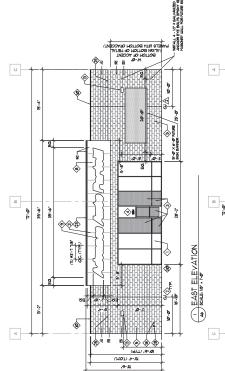




Z-33-16-1 Aerial Map

Aerial Date: 2014 9102/1/2



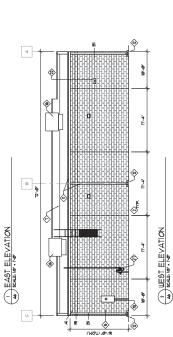



OF INCLUDE ADCLATE GLASS VOTAULLI SERVES FO 3000 7" x 4 1/1" HALLION FROTILE, CENTER SET EXPERSENT INVESTIBLA CLASS FORMENT INSTEIL HILLI OF LEARLING AL 468, STOREPROFT INVESTIBLA CLASS FORMENT INSTEIL INTO CLASS, PAILATED CALASS, STOREPROFT INVESTIG, PAIL CLASS FORMENT, PAILANT, REPLANT CALASS, HATREX FOR ADDITIONLI, INOPRIATION IN SEGLART CALASS, HATREX FOR ADDITIONLI, INOPRIATION IN SEGLART CALASS, PAIL CLASS FORMENT, INOPRIATION IN SEGLART CALASS, HATREX FOR ADDITIONLI, INOPRIATION IN SEGLART CALASS, PAIL CLASS FOR ADDITIONLI, INOPRIATION IN DELIGIAL PAIL CLASS FOR ADDITIONLI, INOPRIATION IN DELIGIAL PAIL CLASS FOR ADDITIONLI, INOPRIATION IN DELIGIA PAIL CLASS FOR ADDITIONLI PAIL CLASS FOR ADDITIONLI PAIL FOR ADDITI

XTERIOR ELEVATION KEY NOTES.

2) MASONEY CONTROL JONT, 20'-0' MAX 1 10'-0' COMBNED MAX AT CORNER

R, OVER THT PROJECTS, E RED PANELS I AND FEEVELS LATION OF THE





# CITY OF PHOENIX

	nent
0107 E	Developi
I INA	ing & l Depa
	Plann



10F ACCENT 10F ACCENT 14'-&' 14'-&' 14'-&'

۲

Ś

<del>36</del>'-0'

S

4 B

NELS 1) BURGACE PREPARATION, REPORE ANY DIRT, MLD, DEBRIS, AND CONTAMMA APPLYING ANY CONTINGN APPLYING ANY CONTRACT AND A DATA OF ANY	T, MID, DEBRIN, AND CO	ATAMMANTS MACH THE SURFACE TO BE I	er. 1. Device freemaantich, rettore, and time that and contrativation from the barace to be playted. That ever barace and the freed to 1. Device and and contration. In the second	_
2) PREMIS CARL INTERFERENCE - FUNCTION FUNCTION FORMER MEDIA (1994) - COURT PREMISSION FOR SECTION CONTRICT AND ADDRESS CARLOW REPORT OF CONTRACT AND ADDRESS AND ADDRESS CARLOW REPORT OF CONTRACT AND ADDRESS REPORT OF CONTRACT ADDRESS AND ADDRESS AND ADDRESS AND ADDRESS REPORT COLORATION RELATION FOR ADDRESS AND ADDRESS REPORT ADDRESS AND ADDRESS REPORT COLORATION RELATION FOR ADDRESS AND ADDRESS REPORT ADDRESS REPORT ADDRESS REPORT ADDRESS REPORT ADDRESS AND ADDRESS AND ADDRESS REPORT ADDRESS REPORT ADDRESS REPORT ADDRESS AND ADDRESS REPORT ADDRESS REPORT ADDRESS REPORT ADDRESS REPORT ADDRESS AND ADDRESS REPORT ADDRESS REPORT ADDRESS REPORT ADDRESS REPORT ADDRESS AND ADDRESS REPORT ADDRESS REPORT ADDRESS REPORT ADDRESS REPORT ADDRESS AND ADDRESS REPORT ADDRESS REPORT ADDRESS REPORT ADDRESS REPORT ADDRESS AND ADDRESS REPORT ADDRESS REPORT ADDRESS REPORT ADDRESS REPORT ADDRESS REPORT ADDRESS REPORT ADDRESS REPORT ADDRESS REPORT ADDRESS REPORT ADDRESS REPORT ADDRESS REPORT ADDRESS	EXTERIOR SATIN FILE TO PROVIDE LA COMUNICACIÓN DE L	REALEN SPLICATION TO PEET THE REGUREPEN 2. A PNACLE-PREE SURACE. AAP-25 SAND MOTP: REFER TO FINISH (	ା ୧୦୦୫ ଜଣ ମସ୍ତା ମାନସମାନଙ୍କ ଅନ୍ୟ କଳା ମହା ସମୟ ମହା ହାଇ ଅନ୍ୟାର ମହା ଅନ୍ଥା କାରଣାଙ୍କକାର ଜୀ ଲା ମହାରେ ମଧ୍ୟ ହାଲା । ଜ୍ୟା ମ ୨୦୦୫ - ୧୦୦୫ ଜଣ ଅନ୍ୟାର ମହାରେ ମୋକସମ୍ଭର ଜଣ କାରଣା ମହା ହାଇ ନାକସମ୍ଭାର ହୋଇ ଅନ୍ୟାର ୨୦୦୫ ୧୦୦୫ ଜଣ ଅନ୍ୟାରଣ ଅନ୍ୟାର ନାରୀ କାରଣ ଭଣ୍ଡା ଅନ୍ୟାର ସହାର ସମଧ୍ୟ ହାଇ ଅନ୍ୟାର ଅନ୍ୟାର ନାରଣା ହାଇ ମାନସମ୍ଭର ହୋଇ ହାଇ ହାଇ	
A STE VOIT IS TO BE PERCORPED BY A PPG PANT REPE THE RESPONSIBILITY MATRIX FOR CONTACT INDRAVATION:	PG PANT REPRESENTAT NFORMATION**	ne Pror to Filler or Priver 499	- A NIT VAT IS TO BE PERGORED BY A PPA PAMIT REPRESENTATIVE PROR TO FILLER OR PROFER APPLICATION AD AFTER FINISH TO NALEE SOLID APPLICATION REPERTO THE REPORTED IT VALUES FOR CONTACT NORVATION*	9
FREADALY FLATED. 1. 1944년 FREATAINON OR COFFLETED SAFE AS JEONE AGUI 1. 1944년 FREATAINON OR COFFLETED SAFE AGUID 1. 1944년 - 1. CAMIN FREATAIN FREATAINE ALMENT AGUIDA ANN FUSAL 1. 1944년 - 1. CAMIN FREATAINE - ALMENT CAREAR ANN FUSAL FREATAINE 1. 1944	d Safe as Above Meu 11-21 Acrilic Profer Exterior Satin Push , Ber Aap-Bi Castle Po	) (EALER APP.LG.NON TO YEET THE REGURDER OK OR AAP-BS 6440 MOTEI REFER TO	анком у макто. Накода градиала, отде случитар мак да корал кош. Конска градиалара, отде случатар макто и случатар жазалевира от не персир лик неш и и чили от тек ком. Конска ком накодалевия дина случа коми по ток на комото прет у жазалевира от не персир лик неш и и чили от тек ко Колска и ракодале и ракодалевия дина случа комото прет накодалевира от не персир лик неш и и чили от тек коми	SNOIS
A SITE VAIT IS TO BE FERGORYED BY A PPG PAINT REPORT THE RESPONSEDLITY MATRIX FOR CONTACT INCORTATION.	PG PANT REPRESENTAT	NE PROR TO FILLER OR PRIMER APPL	- A NTE VAIT IS TO BE PERFORMED BY A PPG PAUR REPRESENTATIVE PRORE TO FILLER OR PRESENTATION AND AFTER PAURH TO NAME SOAND APPLICATION REPER TO THE REPROSEDUITY PATTERY FOR CONTACT ROOMATION-	
ID PETAL HANDRALS				_
NOTE: MININUM APPLICATION TEMPERATURE OF 45 DEGREES FOR ALL METAL FINISHES	ALL DEGREES FOR ALL	HETAL FINISHES		_
Userand registrations, service that is the cluster of the holes occurring from the service of the cluster control without the service of the service of the the service of the service of the service of the service of the cluster service of the service of the service of the service of the cluster of the service of the	CLEAN DRY AND N 60 O ENGINE ADROLATE A AS CLEAR MAGIC OR 51 EAS UTH PPG 6-32 RUS RYLIC GLOBE ENAPEL. > LABEL FOR SPECFIC	and control fourt was to report check which that to read for the areas and rever horologit. Y t nabitive frenter.	Instant rementions react rule calls, for each score control restance by endored, or called for LLG and the "Control rule and a strain a strain and a strain a strain and a strain a strain and a strain an strain and a strain a strain and a strain a strain and a strain a strain and a strain a strain a strain and a strain a strain a strain and a strain a	4
Is parcial Lot Boll 4503, Maydated Safety requirements	CURRENTS			â
1) BURKACE PREPARATION SURVACE PUBLIC On-BR CONTAPARTION TO BRAVER ADEGAMIT CLEAVER / DISINGLASER SOCIALS CLEAR PLAC CLEAVER / DISINGLASER SOCIALS CLEAR AR 2) PRPPE, AN REEDED, SPOT PROPE DARG AR OTHER BURKACES.	CLEAR, DRY AND N 50 E ADHENON UNDA A MIN AC OR SHOLE GAERN A ALC OR SHOLE GAERN A EAS WITH PPG 6-32 RUS	AND CONDITION FOURT WAGH F VIEIDER MITH OF 2000 F51 WATER ELAST, DO N ND RIVER THOROUGH, T, AND ALLIOU TO T NATERITIVE FOR FOR FOR METAL SURVIX	Descriptions and the second second Second second second Second second second Second second	
3/FNISH: PPG PTT-TECH 1533 SAFETY YELLOU GLOBS ACRYLIC ENAMEL.	IN GLOBS ACRYLIC ENAP	Е.		R
**REFER TO PRODUCT DATA TIMES	SHEETS AND	LABEL FOR SPECIFIC	INFERER TO PRODUCT DATA SHEETS AND LABEL FOR SPECIFIC APPLICATION INSTRUCTIONS AND DRY TIMES	o eg
		VATEDIA		
				8 8
	MATERIAL:	EXTERIOR PANTI	LOCATION:	
	:	14 614	And a state of the	_

EXTERIOR PANT
AAP-AI, BEACHCOMBER 2011 56-062
AAP-BI, CASTLE ROCK IØTT 41/063
AAP-E2, 5.4ND MOTE 00YY 38/23
AAP-RI, ADVANCE AUTO PARTS RED
aap-ro, advance auto Parts red
BLACK
SAFETY YELLOW

Польти и противания и пр	4. comections are et electrica. 14. fondria: Johns, unh Total, coarse egan to 19.	TIG - NEW CONSTRUCTION & CONSTRUCTIO		исе вне циенса в поновый и регитира и рабона. ВРА:	овя выт, тели, солгания и со И солгания и с	E	נוסא בויסאר ווייודיו פוורכסי ובנייד ססטג נוסא בויסאר ווייודין פוורכסי ובנייד ססטג	EL SORENAD EX. BLOCK WILLS	1000 MILLS 1 10000 MILLS 10000 MILLS 100000 MILLS 10000 MILLS 100000 MILLS 1000000 MILLS 1000000 MILLS 100000 MILLS 1000000 MILLS 100000 MILLS 1000000 MILLS 1000000 MILLS 100000000000 MILLS 100000000000000000000000000000000000
Under the second		IRRALIA. CATTORS FOR ADVANCE AUTO PARTS CATTORS FOR ADVANCE AUTO PARTS STREMMENDER OF ADVANCE AUTO PARTS PARTS FOR ADVANCE AUTO PARTS PARTS FOR ADVANCE AUTO PARTS PARTS FOR ADVANCE AUTO PARTS PARTS FOR ADVANCE AUTO PARTS AUTO PARTS FOR ADVANCE AUTO PARTS AUTO P	околст техникована и пълк ка переканта. Соколст техникована и пълк ка переканта. К. А. Абраб. К.	A PARTICIPAL CARLON CAR	им или или или или или или или или или и	MATERIAL Enterore Partin Enterore Partin Becacionater ann Becacionater ann Enterore Martin Becacionater ann Becacionater anno Becacionater ann Becacionater ann	B2 (ALT) AAP-EX, EXTERIOR B 4 AND MOTE STORE	(礼下) AAN-DX AND POTF のの11 34123 AAP-RQ AN-RQ AND AET	(ALT) AAP-FG/F SAVD FG/F SAVD FG/F SAVD FG/F FG/F PAVANCE ALTO PAVANCE ALTO PAVANCE ALTO PAVANCE ALTO PAVANCE ALTO PAVANCE ALTO

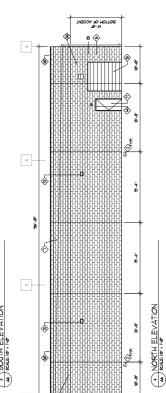
O GAS HETER - PAINT TO MATCH EXISTING ADJACENT WALL REFER TO PECHANICAL SHEETS FOR ADDITIONAL REPEATION.

20) MALL HYDRANT, REFER TO FLIMEING DRAWINGS FOR ADDITIONAL INFORMATION

ADDITIONAL NFORMATION

ADDRESS DETAIL





-1, (10M)

**A** 

