

To: City of Phoenix Planning Commission **Date:** November 3, 2022

From: Racelle Escolar, AICP

Principal Planner

Subject: ITEM NOS. 11 AND 12 (Z-47-22-1 AND Z-SP-5-22-1) – SOUTHWEST CORNER

OF THE 35TH AVENUE AND PARADISE LANE

The purpose of this is memo is to distribute the amended site plan and elevations received from the applicant, recommend modified and additional stipulations, and to convey additional correspondence that has been received regarding these rezoning requests.

Rezoning Case No. Z-47-22-1 is a request to rezone 1.56 acres from C-1 (Neighborhood Retail District) to C-2 (Intermediate Commercial District), to allow commercial use. The companion Rezoning Case No. Z-SP-5-22-1 is a request to rezone 1.56 acres from C-1 (Neighborhood Retail District), pending C-2 (Intermediate Commercial District) to C-2 SP (Intermediate Commercial District with a Special Permit) to allow self-service storage facility.

The Deer Valley Village Planning Committee heard these requests on October 13, 2022, and recommended approval, per the staff recommendation by a 7-2 vote.

The applicant has requested modified and additional stipulations to accommodate site plan changes and requests from the community. Of these requested stipulations, staff recommends the following:

- Modification of Stipulation No. 1 to reduce the maximum building height to 12 feet.
- Modification of Stipulation No. 2 to reduce the building setback on the west side of the site.
- Add Stipulation Nos. 17 through 20 regarding limitations on signage, vehicular access on Paradise Lane, and to require an eight-foot-high wall along the west side of the site.

Enclosed with this memo is one letter of opposition received after the publication of the Staff Report. The letter cites concerns with the proposed use, reduced property values, traffic increase, security, noise, lighting, vehicle accident, shelter seekers, and loss of aesthetics.

Staff recommends approval, subject to the stipulations below for both cases:

1. The maximum building height shall be **20 12** feet.

- 2. A minimum building setback of **28 25** feet shall be required along the west property line.
- 3. The primary customer parking area shall be located on the southeast quadrant of the site, as approved by the Planning and Development Department.
- 4. The applicant shall provide a 25-foot by 25-foot enhanced landscape area at the northeast corner of the site to include a minimum of two 4-inch caliper trees with five 5-gallon shrubs per tree and raised flower beds to compliment the landscape theme, as approved by the Planning and Development Department.
- 5. The developer shall construct a minimum 5-foot-wide detached sidewalk and minimum 11-foot-wide landscape strip located between the sidewalk and back of curb, along the west side of 35th Avenue, planted to the following standards and as approved by the Planning and Development Department.
 - a. Minimum 75 percent two-inch caliper single-trunk drought-tolerant shade trees and 25 percent three-inch caliper single-trunk drought-tolerant shade trees planted a minimum of 20 feet on center or in equivalent groupings and provide a minimum of 75 percent shade at maturity.
 - b. Drought tolerant vegetation to achieve 75 percent live coverage at maturity.

Where utility conflicts exist, the developer shall work with the Planning and Development Department on alternative design solutions consistent with a pedestrian environment.

- 6. The developer shall construct a minimum 5-foot-wide detached sidewalk and minimum 8-foot-wide landscape strip located between the sidewalk and back of curb, along the south side of Paradise Lane, planted to the following standards and as approved by the Planning and Development Department.
 - a. Minimum 75 percent two-inch caliper single-trunk drought-tolerant shade trees and 25 percent three-inch caliper single-trunk drought-tolerant trees planted a minimum of 20 feet on center or in equivalent groupings and provide a minimum of 75 percent shade at maturity.
 - b. Drought tolerant vegetation to achieve 75 percent live coverage at maturity.

Where utility conflicts exist, the developer shall work with the Planning and Development Department on alternative design solutions consistent with a pedestrian environment.

7. A 30-foot wide multi-use trail easement (MUTE) shall be dedicated along the south side of Paradise Lane and a minimum 10-foot wide multi-use trail (MUT) shall be constructed within the easement, in accordance with the MAG

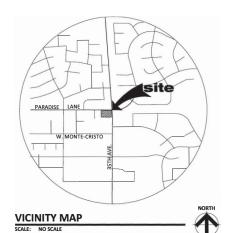
- supplemental detail indicated in Section 429 and as modified or approved by the Planning and Development Department.
- 8. Where pedestrian pathways cross a vehicular path, the pathway shall be constructed of decorative pavers, stamped or colored concrete, or other pavement treatments that visually contrasts with parking and drive aisle surfaces, as approved by the Planning and Development Department.
- 9. A minimum of 4 bicycle parking spaces shall be provided through Inverted U and/or artistic racks installed per the requirements of Section 1307.H. of the Phoenix Zoning Ordinance, or in a secure room, as approved by the Planning and Development Department.
- 10. The developer shall construct a bus stop pad along southbound 35th Avenue with right-of-way dedication as necessary. The design shall be according to City of Phoenix Standard Detail P1260 with a depth of 10 feet and located from the intersection of Paradise Lane according to City of Phoenix Standard Detail P1258.
- 11. The developer shall construct a modified P-1243-3 right-in / right-out and left-in only driveway along 35th Avenue, as approved by the Planning and Development Department and Street Transportation Department.
- 12. The developer shall dedicate minimum 30-feet of right-of-way for the south half of Paradise Lane, as approved by the Planning and Development Department.
- 13. The developer shall dedicate minimum 55-feet of right-of-way for the west half of 35th Avenue, as approved by the Planning and Development Department.
- 14. The developer shall construct all streets within and adjacent to the development with paving, curb, gutter, sidewalk, curb ramps, streetlights, median islands, landscaping and other incidentals, as per plans approved by the Planning and Development Department. All improvements shall comply with all ADA accessibility standards.
- 15. In the event archaeological materials are encountered during construction, the developer shall immediately cease all ground-disturbing activities within a 33-foot radius of the discovery, notify the City Archaeologist, and allow time for the Archaeology Office to properly assess the materials.
- 16. Prior to preliminary site plan approval, the landowner shall execute a Proposition 207 waiver of claims form. The waiver shall be recorded with the Maricopa County Recorder's Office and delivered to the City to be included in the rezoning application file for record.
- 17. NO SIGNAGE SHALL BE LOCATED ALONG PARADISE LANE, AS APPROVED BY THE PLANNING AND DEVELOPMENT DEPARTMENT.

Z-47-22-1 and Z-SP-5-22-1 Planning Commission Backup Memo November 3, 2022 Page 4 of 4

- 18. NO DIGITAL OR NEON SIGNAGE OR GRAPHICS SHALL BE ALLOWED.
- 19. ANY VEHICULAR ACCESS ALONG PARADISE LANE SHALL BE RESTRICTED TO EMERGENCY VEHICLE USE ONLY. THE GATE AND FENCE SHALL BE WROUGHT IRON WITH SLATS TO COMPLIMENT THE BUILDING AND ROOF MATERIALS, AS APPROVED BY THE PLANNING AND DEVELOPMENT DEPARTMENT.
- 20. A MINIMUM 8-FOOT-HIGH WALL SHALL BE PROVIDED ALONG THE WEST SIDE OF THE SITE, AS APPROVED BY THE PLANNING AND DEVELOPMENT DEPARTMENT. THIS WALL SHALL EITHER REPLACE THE EXISTING SHARED WALL OR A NEW WALL SHALL BE CONSTRUCTED ADJACENT TO THE EXISTING WALL.

Enclosures:

Conceptual Site Plan dated November 1, 2022 Conceptual Landscape Plan dated November 1, 2022 Conceptual Elevations dated November 2, 2022 (4 pages) Correspondence



SITE PLAN DATA

ADDRESS: TAX PARCEL ID: 16044 N 35THAVE 207-15-002 D

DESCRIPTION:

N 205F LOT 5 OR N 205F E2 NE4 SE4 SEC 3 EX 3 55F & EX N 305F & EX BEG
AT INT W LIN 5D E 55F WIS LIN OF 5D N 30F TH W ALG SD S LIN 18F TH SELY
TO PT IN 50 W LIN 18F 5 OF 5D INT TH N ALG SD W LIN TO POB

ZONING: LOT SIZE: OCCUPANCY: CONSTRUCTION: C1 48,089 S.F. / 1.1 AC TBD TBD STORAGE UNITS/ MINI-WAREHOUSES TENANT USE:

GROSS BUILDING AREA: BUILDING A: BUILDING B: BUILDING C: OFFICE: TOTAL: 2810 S.F. 9500 S.F. 3200 S.F. 400 S.F. 15,910 S.F

15910/48089=33.08% 1 PER 35 UNITS & 2 FOR OFFICE LOT COVERAGE: PARKING REQUIRED: =4 SPACES 4 SPACES 15'-0" MAX. HEIGHT PARKING PROVIDED: BUILDING HEIGHT:

*NOTES: -SECURITY LIGHTING TO MEET DARK SKY ORDINANCE AND MOTION SENSORS BE DIRECTED SOUTH AND EAST -SIGN HEIGHT LIMITED TO 8'


CITY OF PHOENIX 11/1/2022

Planning & Development Department



THE TANK TO BE THE TOTAL TOTAL

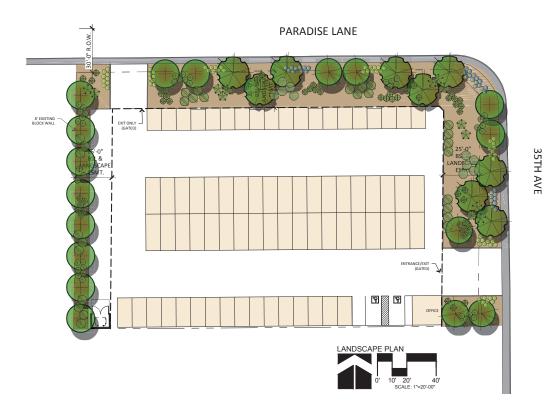




35TH AVE STORAGE 16044 N 35TH AVE PHOENIX, AZ 85053 PRELIMINARY REFERENCE ONLY



SP-1 project #: 22192.00 DATE: 10-26-2022



LANDSCAPE LEGEND DESERT MUSEUM PALO VERDE 2" CALIP., 6.5T, 4.5'W PROSOPIS 'RIO-SALADO' HYBRID THORNLESS MESQUITE '2" CALIP., 6T, 3.5'W ACACIA SALICINA WILLOW ACACIA 1" CALIP. 6T, 3'W

TECOMA 'ORANGE JUBILEE' 0 ORANGE JUBILEE 5 GALLON

CAESALPINIA MEXICANA MEXICAN BIRD OF PARADISE 5 GALLON

EREMOPHILA MACULATA VALENTINE EMU BUSH 5 GALLON **(**

HESPERALOF PARVIELORA

HESPERALOE PARVIFLORA

YELLOW YUCCA 5 GALLON DASYLIRION WHEELERII

 DESERT SPOON 5 GALLON

LANTANA MONTEVIDENSIS 0 'GOLD MOUND' 1 GALLON

LANTANA MONTEVIDENSIS TRAILING PURPLE 1 GALLON

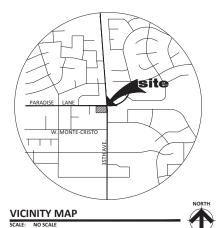
EREMOPHILA GLABRA 'MINGENEW GOLD' 5 GALLON

1/2" SCREENED ROCK PROS MAHOGANY DECOMPOSED GRANITE 2" DEPTH IN ALL LANDSCAPE AREAS

CITY OF PHOENIX

11/1/2022

Planning & Development Department



SITE PLAN DATA

16044 N 35THAVE 207-15-002 D

DESCRIPTION:

DESCRIPTION:
N 205F LOT 5 OR N 205F E2 NE4 SE4 SEC 3 EX 3 55F & EX N 305F & EX BEG
AT INT W LN 5D E 55F WI 5 LN OF 5D N 30F TH W ALG 5D 5 LN 18F TH SELY
TO PT IN 5D W LN 18F S OF 5D INT TH N ALG 5D W LN TO POB

ZONING: LOT SIZE: C1 48,089 S.F. / 1.1 AC OCCUPANCY: CONSTRUCTION: TENANT USE: TBD TBD TBD STORAGE UNITS/ MINI-WAREHOUSES

GROSS BUILDING AREA : BUILDING A: BUILDING B: 2810 S.F. 9500 S.F. 3200 S.F. BUILDING C: OFFICE: 400 S.F. TOTAL: 15,910 S.F

LOT COVERAGE: PARKING REQUIRED: 15910/48089=33.08% 1 PER 35 UNITS & 2 FOR OFFICE =4 SPACES 4 SPACES 15'-0" MAX. HEIGHT PARKING PROVIDED:

"NOTES:
-SECURITY LIGHTING TO MEET DARK SKY ORDINANCE AND MOTION
SENSORS BE DIRECTED SOUTH AND EAST
-SIGN HEIGHT LIMITED TO 8"



T.J. McQUEEN & ASSOCIATES, INC. LANDSCAPE ARCHITECTURE URBAN DESIGN SITE PLANNING 10450 N. 74th Street , Suite 120 Scottsdale, Arizona 85258 P.(602)265-0320



T.J. MAGUEEN & ARROC. INC. LANDRICAPE ARCHITECTURE (T.M.A.) EXPRESSLY RESERVES ITS COMMON LAW COPYRIGHT A COMMON PROPERTY INSURT IN THE PLANS. THESE IS ALAND ARE SOLD TO BE REPROCUCED, CAMADISO OR COPIED IN CONTINUOUS OF THE EXPRESSION WRITTEN PERMISSION & COPIED IN THE EXPRESSION OF THE EXPRESSION WRITTEN PERMISSION & COPIED IN THE EXPRESSION OF THE EXPRESSION WRITTEN PERMISSION OF THE EXPRESSION OF

La.01




SOUTH ELEVATION SCALE: 1/8" = 1"



EAST ELEVATION SCALE: 1/8" = 1'



WEST ELEVATION
SCALE: 1/8" = 1'



NORTH ELEVATION

SCALE: 1/8" = 1'

MATERIAL AND COLORS





CITYOF PHOENIX

11/2/2022

Planning & Development Department



35TH AVE STORAGE


16044 N 35TH AVE PHOENIX, AZ 85053 DATE: 10-24-2022 (PRELIMINARY) EL-1

RKAA# 22192.00



SOUTH ELEVATION

SCALE: 1/8" = 1'



EAST ELEVATION

SCALE: 1/8" = 1'



WEST ELEVATION


CALE: 1/8" = 1



NORTH ELEVATION

SCALE: 1/8" = 1'

MATERIAL AND COLORS





35TH AVE STORAGE

16044 N 35TH AVE PHOENIX, AZ 85053 DATE: 10-24-2022 (PRELIMINARY)

CITY OF PHOENIX

11/2/2022

Planning & Development Department



EL-2

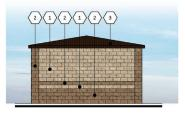
RKAA# 22192.00

PROPERTY OF REP ARCHITECTS, IN C. AN M. A.Y. N. O. T. B. DUPLICATED, USED O DISCLOSED WITHOU WRITTEN PERMISSIO OF THE ARCHITEC



NORTH ELEVATION

SCALE: 3/16" = 1'



EAST ELEVATION
SCALE: 3/16" = 1'



WEST ELEVATION

SCALE: 3/16" = 1'

CITY OF PHOENIX

11/2/2022

Planning & Development Department



SOUTH ELEVATION

SCALE: 3/16" = 1'

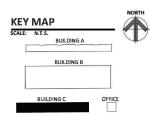
MATERIAL AND COLORS



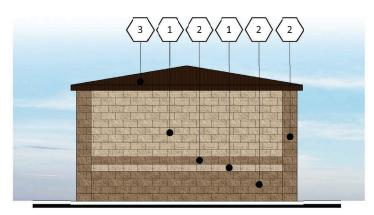


35TH AVE STORAGE

16044 N 35TH AVE PHOENIX, AZ 85053 DATE: 10-24-2022 (PRELIMINARY)







EAST ELEVATION
SCALE: 3/8" = 1'

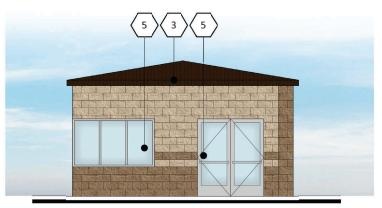


NORTH ELEVATION

SCALE: 3/8" = 1'

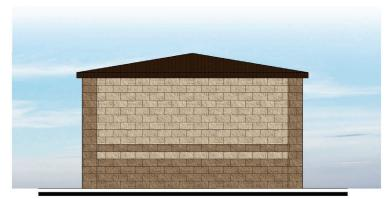
MATERIAL AND COLORS

| CMU: | | STANDING SEAM METAL ROOF: | | | ALUMINUM/GLASS STOREFRONT: | | |
|-------------------|--|---------------------------|-----------|-----|----------------------------|---------------------------|--|
| MFG: COLOR: | SPLIT FACE ECHELON MISSION WHITE | COLO SPEC: | | - O | MFG: FINISH: | KAWNEER ANODIZED CLEAR | |
| 2 CMU: FIN;SH: | SPLIT FACE | 4 ROLL MFG: | UP DOORS: | _ | | | |



WEST ELEVATION

SCALE: 3/8" = 1'



SOUTH ELEVATION

SCALE: 3/8" = 1'

CITY OF PHOENIX

11/2/2022

Planning & Development Department



35TH AVE STORAGE

16044 N 35TH AVE PHOENIX, AZ 85053 DATE: 10-24-2022 (PRELIMINARY)



RKAA# 22192.00





Application no: Z-47-22-1

Rose/Arley Bindschadler 3510 W Paradise Ln. Phoenix, AZ 85053

Mr. David Richert,

This letter is in reference to the rezoning of property located at 35th Avenue and Paradise Ln. Phoenix for the purpose of constructing a self-storage facility.

We are very concerned and totally opposed to this rezoning and construction of this facility. We moved here decades ago and have enjoyed our neighborhood. We do not want to be concerned with property values going down, traffic increase, which has already happened, security, noise, lighting, vehicle accidents, shelter seekers, lose of aesthetics, etc.

You also need to have a conference number that is valid.

Sincerely,

Rose/Arley Bindschadler Rose Bendschadler

10-06-22

Cc Ellas Valencia

City of Phoenix Planning and Development Department

Sunrise I, LLC

CITY OF PHOENIX

OCT 12 2022

Planning Collopment Department