

Staff Report Z-49-22-1-2 August 9, 2022

Deer Valley Village Planning Committee August 11, 2022

Meeting Date:

Planning Commission Hearing Date: September 1, 2022

Request From: A-1 SP DVAO (Light Industrial

District, Special Permit, Deer Valley Airport Overlay District) (2.20 acres)

A-1 DVAO (Light Industrial District, Deer Valley Airport Overlay District)

(5.16 acres)

Request To: <u>A-1 DVAO (Light Industrial District,</u>

Deer Valley Airport Overlay District)

(7.36 acres)

Proposed Use: Removal of Special Permit to allow

light industrial uses

Location: Southwest corner of 7th Street and

Pinnacle Peak Road

Owner: William Cox, Park View Lane 5, LLC

Applicant: Hawkeye Development, LLC

Representative: Clark Diepholz

Staff Recommendation: Approval

General Plan Conformity				
General Plan Land Use Map Designation		Industrial		
Street Map Classification	7th Street	Major Arterial	65-foot west half street	
	Pinnacle Peak Road	Arterial	40-foot south half street	
	Airport Drive	Local	25-foot north half street	

August 9, 2022 Page 2 of 10

General Plan Conformity

STRENGTHEN OUR LOCAL ECONOMY CORE VALUE; MANUFACTURING AND INDUSTRIAL DEVELOPMENT; LAND USE PRINCIPLE: Support the expansion of industrial zoning in targeted industrial areas.

The proposal will remove a special permit and allow all underlying A-1 uses on the subject property, which is surrounded by industrial uses, within the Deer Valley Major Employment Center, and is designated for industrial use on the General Plan Land Use Map.

CONNECT PEOPLE AND PLACES CORE VALUE; OPPORTUNITY SITES; LAND USE PRINCIPLE: Support reasonable levels of increased intensity, respectful of local conditions and surrounding neighborhoods.

The proposal to remove a special permit and allow all underlying A-1 uses will allow redevelopment of a vacant opportunity site for industrial development that is consistent with the character of the surrounding area.

CELEBRATE OUR DIVERSE COMMUNITIES AND NEIGHBORHOODS CORE VALUE; CERTAINTY AND CHARACTER; LAND USE PRINCIPLE: Locate land uses with the greatest height and most intense uses within limits based on village character, land use needs, infrastructure and transportation system capacity.

The proposal would allow industrial uses at the subject site, located in a portion of the Deer Valley Village near the Deer Valley Airport that serves as the industrial, job intensive portion of the village. The subject site has access to a major arterial and an arterial street, providing adequate transportation capacity for the proposed industrial uses.

Applicable Plans, Overlays, and Initiatives

Deer Valley Major Employment Center: See Background Item No. 7.

Complete Streets Guiding Principles: See Background Item No. 8.

Tree and Shade Master Plan: See Background Item No. 9.

Zero Waste PHX: See Background Item No. 10.

August 9, 2022 Page 3 of 10

Surrounding Land Uses/Zoning				
	Land Use	Zoning		
On Site	Vacant	A-1 SP DVAO, A-1 DVAO		
North (across Pinnacle Peak Road)	Vacant and landscape/hardscape material company	A-1 DVAO		
South (across Airport Drive)	Deer Valley Airport	A-1 SP DVAO, A-1 DVAO		
East (across 7th Street)	Vacant	A-1 SP DVAO		
West	Vacant	A-1 DVAO		

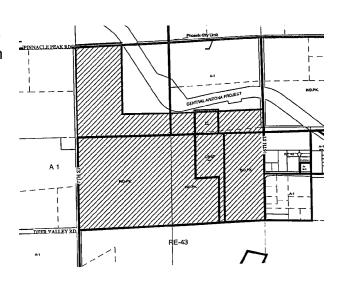
Background/Issues/Analysis

PROPOSAL

1. This request is to remove a Special Permit on a 7.36-acre site located on the southwest corner of 7th Street and Pinnacle Peak Road. The existing Special Permit, Z-SP-3-00, restricts uses on the site to mineral extraction and processing and a temporary concrete batch plant. The request to remove the Special Permit would allow all underlying A-1 DVAO (Light Industrial District, Deer Valley Airport Overlay District) uses.

SUBJECT SITE AND HISTORY

2. The approval of Rezoning Case No. Z-SP-3-00 established the A-1 Special Permit on the eastern portion of the site on October 4, 2000. The special permit rezoning case covered a large area, roughly between Pinnacle Peak Road to the north, Deer Valley Road to the south, 7th Street to the west, and 16th Street to the east. The special permit is no longer needed on the subject site, as it is now west of 7th Street, due to its realignment. The subject site does not contribute to the mining operation (extraction and processing of materials to remove hills and temporary concreate batch plant).



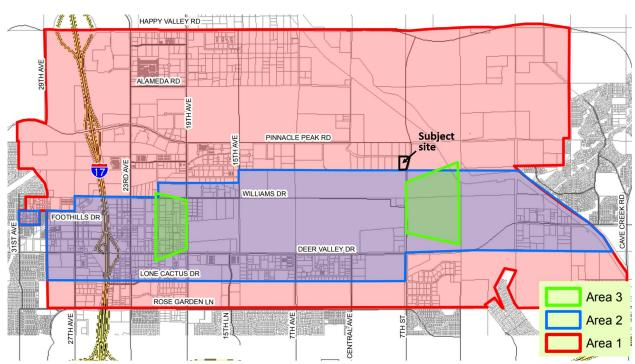
Z-SP-3-00 Sketch Map, Source: City of Phoenix Planning and Development Department

3. The site falls within the boundaries of the Deer Valley Ariport Overlay District (DVAO). The City Council adopted the DVAO in 2006 to protect the health, safety and welfare of

August 9, 2022 Page 4 of 10

persons and property in the vicinity of Deer Valley Airport (DVA) and to protect the long term viability of DVA as a general aviation facility by ensuring land use compatibility with airport operations, protecting navigable airspace from physical encroachment and requiring permanent notice of flight operations to property owners.

The DVAO establishes different regulatoary areas within its boundaries – Areas 1, 2 & 3. Area 1 of the DVAO places a restriction on residential development within A-1 zoned properties. Areas 2 & 3 have additional use restrictions and Area 3 has additional building height restrictions. The subject site falls within the boundaries of Area 1. Development on the subject site must comply with the requirement to record a Notice to Prospective Purchasers of Proximity to Airport. This is addressed in Stipulation No. 2.



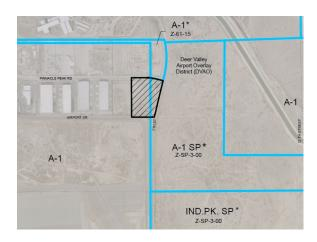
Deer Valley Airport Overlay Map, Source: City of Phoenix Planning and Development Department

August 9, 2022 Page 5 of 10

SURROUNDING LAND USES AND ZONING

4. The subject site and immediately surrounding properties to the north, east, and west are mostly vacant land with industrial zoning (A-1 and A-1 SP). Directly to the south of the subject site is the Deer Valley Airport. There are several industrial uses further west of the subject site along Pinnacle Peak Road.

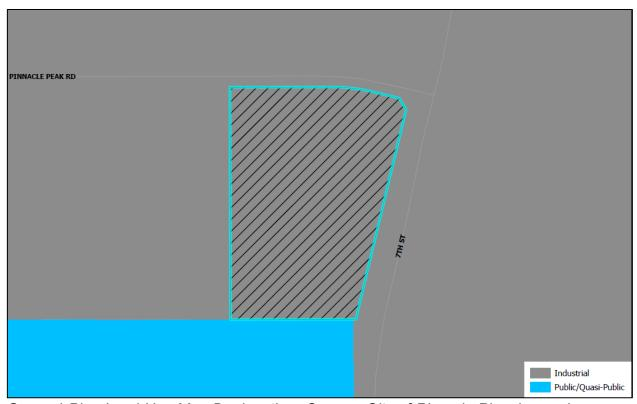
Aerial Zoning Map, Source: City of Phoenix Planning and Development Department



GENERAL PLAN LAND USE MAP DESIGNATIONS

5. The General Plan Land Use Map designation for the site and surrounding properties to the north, east, and west is Industrial. The Industrial land use category identifies areas where warehousing, manufacturing, and processing uses are appropriate. South of the subject site is the Deer Valley Airport, which is designated as Public/Quasi-Public on the General Plan Land Use Map. The proposal to remove the Special Permit and allow all underlying A-1 DVAO uses is consistent with the General Plan Land Use Map designation.

August 9, 2022 Page 6 of 10



General Plan Land Use Map Designation, Source: City of Phoenix Planning and Development Department

PROPOSAL

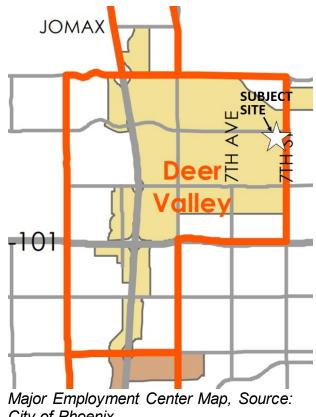
6. The proposal is to remove the Special Permit to allow for development of light industrial uses. The conceptual site plan, attached as an exhibit, depicts an approximately 61,000-square-foot building, divided into several suites for industrial users. Parking and drive aisles are located between the building and the street frontages while loading areas are located on the western elevation of the building.

August 9, 2022 Page 7 of 10

STUDIES AND POLICIES

7. **Deer Valley Major Employment Center**

The subject site is located within the MAG designated Deer Valley Major Employment Center and within the city designated Deer Valley Employment Center. The substantial size and diverse nature of the labor pool found in the Deer Valley area is a key factor contributing to the overall attractiveness of this employment center. Employers located within the area have access to nearly 450,000 workers within a 20-minute drive time, and within a 30minute drive the number of workers increases to more than 850,000. The size of the labor force will continue to increase as additional development occurs in this area. The Deer Valley employment center boasts about 9.3 million square feet of office space, 3.0 million square feet of flex space, and over 11.9 million square feet of industrial space. The proposal adds jobgenerating industrial uses that will contribute to the employment center.



City of Phoenix

Complete Streets Guiding Principles 8.

In 2014, the City of Phoenix City Council adopted the Complete Streets Guiding Principles. The principles are intended to promote improvements that provide an accessible, safe, connected transportation system to include all modes, such as bicycles, pedestrians, transit, and vehicles. The existing streetscape along each frontage is unbuilt and the developer will be required to construct streets to the City of Phoenix standards, including providing sidewalks where none exist today. Additionally, a multi-use trail will be required along Pinnacle Peak Road (Stipulation No. 1).

9. Tree and Shade Master Plan

The Tree and Shade Master Plan encourages treating the urban forest as infrastructure to ensure the trees are an integral part of the City's planning and development process. The proposed development will include landscape setbacks, consistent with A-1 development standards along arterial streets.

10. Zero Waste PHX

The City of Phoenix is committed to its waste diversion efforts and has set a goal to become a zero-waste city, as part of the city's overall 2050 Environmental Sustainability

August 9, 2022 Page 8 of 10

Goals. One of the ways Phoenix can achieve this is to improve and expand its recycling and other waste diversion programs. The application materials do not indicate a recycling plan for the proposed development.

COMMUNITY INPUT SUMMARY

11. At the time this staff report was written, staff has not received any community correspondence in support or opposition.

INTERDEPARTMENTAL COMMENTS

- 12. The City of Phoenix Water Services Department noted the property has existing water and sewer mains that can serve the site. However, the requirements and assurances for water and sewer service are determined during the site plan application review.
- 13. The Fire Department indicated there are no problems anticipated with the case and that the site and/or buildings shall comply with the Phoenix Fire Code. Further, the Department commented that they do not know the water supply at this site and noted that additional water supply may be required to meet the required fire flow per the Phoenix Fire Code.
- 14. The Parks and Recreation Department requires the dedication of a multi-use trail easement and construction of a multi-use trail along Pinnacle Peak Road, adjacent to this development. This is addressed in Stipulation No. 1.

OTHER

- 15. The site is located in a larger area identified as being archaeologically sensitive. If further review by the City of Phoenix Archaeology Office determines the site and immediate area to be archaeologically sensitive, and if no previous archaeological projects have been conducted within this project area, it is recommended that archaeological Phase I data testing of this area be conducted. Phase II archaeological data recovery excavations may be necessary based upon the results of the testing. A qualified archaeologist must make this determination in consultation with the City of Phoenix Archaeologist. In the event archaeological materials are encountered during construction, all ground disturbing activities must cease within a 33-foot radius of the discovery and the City of Phoenix Archaeology Office must be notified immediately and allowed time to properly assess the materials. This is addressed in Stipulation Nos. 3 through 5.
- 16. Staff has not received a completed form for the Waiver of Claims for Diminution in Value of Property under Proposition 207 (A.R.S. 12-1131 et seq.), as required by the rezoning application process. Therefore, a stipulation has been added to require the form be completed and submitted prior to preliminary site plan approval. This is addressed in Stipulation No. 6.

August 9, 2022 Page 9 of 10

17. Development and use of the site is subject to all applicable codes and ordinances. Zoning approval does not negate other ordinance requirements. Other formal actions such as, but not limited to, zoning adjustments and abandonments may be required.

Findings

- 1. The request is consistent with the General Plan Land Use Map designation and with the character of job intensive industrial uses in this general area.
- 2. The request does not create any land use conflicts, as the subject site is surrounded by vacant properties and nearby industrial uses.
- 3. The proposal will support the establishment of industrial businesses at an appropriate location, creating jobs and providing economic development for the surrounding area and for the city of Phoenix.

Stipulations

- 1. A 30-foot-wide multi-use trail easement (MUTE) shall be dedicated along the south side of Pinnacle Peak Road and a minimum 10-foot-wide multi-use trail (MUT) shall be constructed within the easement in accordance with the MAG supplemental detail and as approved by the Planning and Development Department. Where conflicts or restrictions exist, the developer shall work with the Site Planning Section on an alternative design through the technical appeal process.
- 2. The property owner shall record a Notice of Prospective Purchasers of Proximity to Airport in order to disclose the existence, and operational characteristics of Deer Valley Airport to future owners and tenants of the property. The form and contents of such documents shall be according to the templates and instructions provided which have been reviewed and approved by the City Attorney.
- 3. If determined necessary by the Phoenix Archaeology Office, the applicant shall conduct Phase I data testing and submit an archaeological survey report of the development area for review and approval by the City Archaeologist prior to clearing and grubbing, landscape salvage, and/or grading approval.
- 4. If Phase I data testing is required, and if, upon review of the results from the Phase I data testing, the City Archaeologist, in consultation with a qualified archaeologist, determines such data recovery excavations are necessary, the applicant shall conduct Phase II archaeological data recovery excavations.

August 9, 2022 Page 10 of 10

5. In the event archaeological materials are encountered during construction, the developer shall immediately cease all ground-disturbing activities within a 33-foot radius of the discovery, notify the City Archaeologist, and allow time for the Archaeology Office to properly assess the materials.

6. Prior to preliminary site plan approval, the landowner shall execute a Proposition 207 waiver of claims form. The waiver shall be recorded with the Maricopa County Recorder's Office and delivered to the City to be included in the rezoning application file for record.

Writer

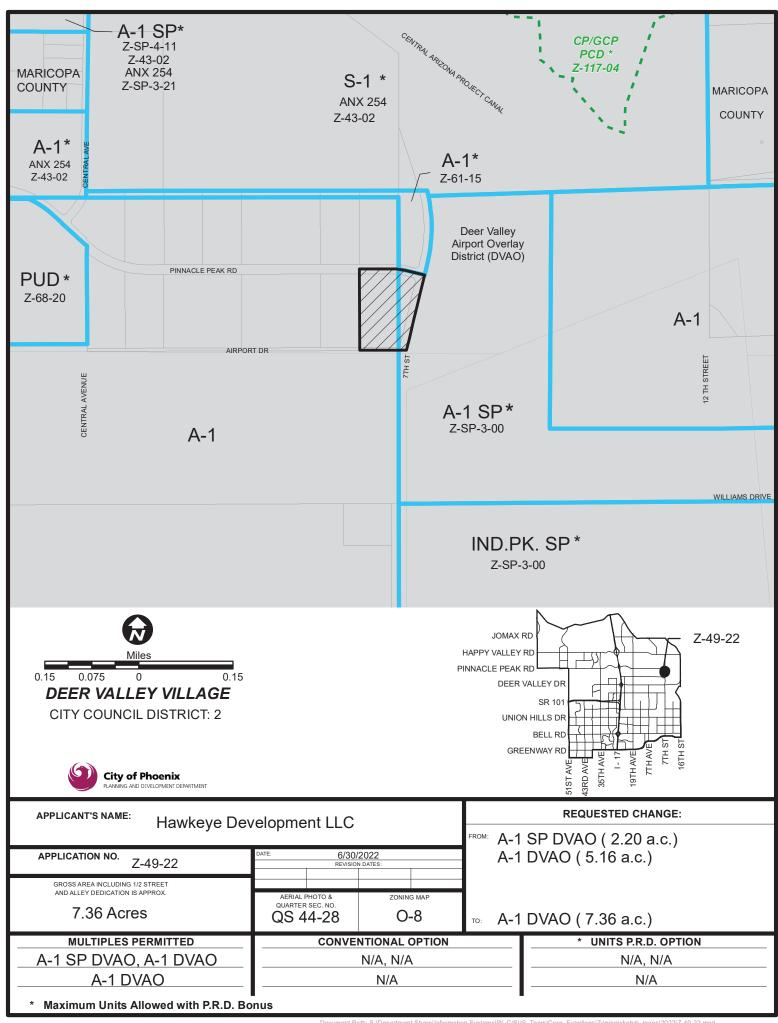
Anthony Grande August 9, 2022

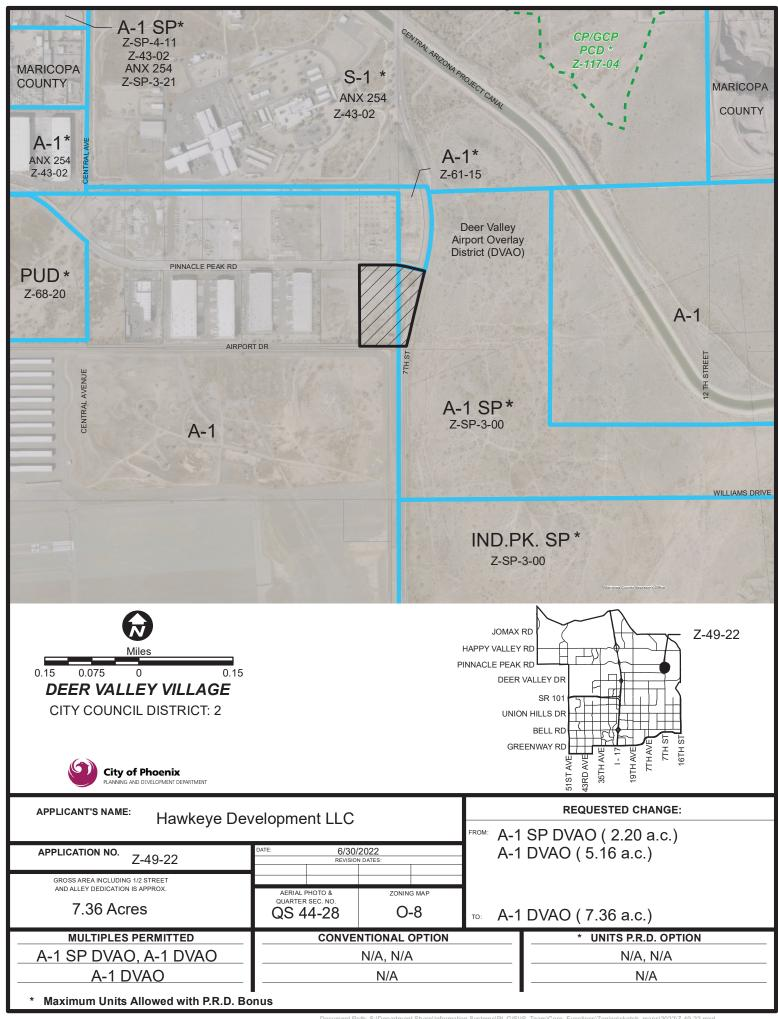
Team Leader

Racelle Escolar

Exhibits

Zoning Sketch Map Aerial Sketch Map Conceptual Site Plan date stamped June 17, 2022





Development Hawkeye

Tim Locher Clark Diepholz (913) 940-2937 (480) 290-2833 locher7@hotmail.com clark.diepholz@gmail.com

2929.COMI

чиояв зяитээтінэяа

AND CO. EAST INDIAN SCHOOL RD
PHOENIX, ARIZONA 85018
602-840-2929 P
602-840-6646 F

JAIRTSUGNI XRG

675 E. PINNACLE PEAK ROAD PHOENIX, AZ 85024

PROJECT NO: 18144
DRAWN BY:
CHK'D BY:
COPYRIGHT: DEUTSCH
ARCHITECTURE GROUP 20

OVERALL SITE Plan

SIGNATURE OF COPYRIGHT OWNER.
NAME OF COPYRIGHT OWNER: BERNIE

RELOCATED STREET LIGHT POLE LOCATION - SEE STREET LIGHT DRAWINGS, SEPARATE SUBMITTAL. P 1. COMPACTOR SHALL SUBBUT DOCUMENT TO LOCAL UTILLY SHARE TESTING SHAPINE SI BULDON MONTED. LUHT FRITINGS SHALL NOT EXEED 15-0" WITHIN 130 OF THE SHALL NOT EXEED 15-0" WITHIN 130 OF DESTRUCTS, SEE 12/65-170. TO SHALL SHAPINE WITH TENSIN FROM PROJOSHESE. EXISTING STREET LIGHT POLE LOCATIONS SITE TRIANGLE AREA 10'x20' PER COP. * 557 YAB A. IIAB.1.1 RFACE PARKING X. 0.5 — REQUIRED LANDSCAPE AREA \$3.535 SF X. 0.5 = 1918.75 SF COVIDED LANDSCAPE AREA = 2043 SF LANDSCAPE CALCS FIRE TRUCK LANE ACCESS OR DRIVE. EXISTING STREET LIGHT POLE TO BE RELOCATED - SEE STREET LIGHT DRAWINGS, SEPARATE SUBMITTAL **GENERAL NOTES** CITY OF PHOENIX VICINITY MAP Planning & Development Department KEYNOTES CITY BOX LEGEND EXISTING FIRE HYDRAN ACCESSIBLE ROUTE JUN 1 7 2022 NEW FIRE HYDRANT COMMANDE TO ANALYSE AND TO COMMAND TO COMMAND TO COMPAND THE PROPERTION OF COMPANDATOR TO MAND THE RESPECTOR OCCUPANDATOR TO MAND THE RESPECTOR SET OF MAND THE RESPECTOR SET OF THE RESPECTOR TO COMMAND TO COMPANDE TO COMPAND THE RESPECTOR SET OF THE SET OF THE RESPECTOR SET OF THE SET OF THE SET OF THE P. THE MEMORE LIDEL, MESURED AT THE PROPERTY LINE.
SHALL FOR TOERED SE OF (II 10) WHEN LIDESEED ON WAY
PROCEINES OF WHE DAMPHOLEN CONTINUE ACCOUNT.
A. MALE OF MEMORY RESERVENCY FOR THE SET OF THE SE FOR ANY OFFICE O 6. OWNERS OF PROPERTY ADJACENT TO PUBLIC REOTIS-OF-WAY
WILL LIME THE RESPONSABILITY FOR MAINTAINEN ALL LANGSCHING
APPROADED PLANS.
H. THE EDISTING STRUCTURES MIST COMPLY WITH THE CHANGE
OF OCCUPANITY PROVISIONS IN THE PHOENIX CONSTRUCTION CODE D. STRUCTURES AND LANDSCAPING WITHIN A TRIANGLE MEASURED BACK 10' FROM THE PROPERTY LINE AND 20' ALONG THE PROPERTY LINE ON EACH SIDE OF THE DRIVEWAY ENTRANCES WILL BE MANTANED AT A MAXAMUM HEIGHT OF 3'. L. EMPREST, RAZOR, OR CONCESTION, WIRE COR SUBLAY) SHALL SWIFE USED. ON ADJUGTH RESIDION, HE SITE WHERE VISIBLE FROM PABLO STREETS OR ADJUGTH RESIDION, AREAS, AS SPANGET ROTHER NOD PERMIT. N. ALL SHOWER, DAS AND COOR BAILSONS SHALL COMPLY WITH RESULATION IN GIT HE WARKCHOR, COMMITY ARF POLLUTION CONTROL MELTS. AND RESULATIONS. R. THE SWITKY SERRY COLLECTION SYSTEM WITHIN THE PROCEST HER, RE A PRINCE SYSTEM, OWN WITH AD SWITHWARD BY PREMIUR PRINCE AND A RECOMMING. HE SYSTEM WILL FERROMETHER IN WHICH SHE SYSTEM SYSTEM WILL BE THE PLANNING AND DRELIDANT SERVICES DEPARTMENT. S. ALL ON-FITE METER UNES SHALL BE PROVIE PLUMBING LINKS SIBECTT OF THE PROBENT PLUMBING CODE. PROJECT INFORMATION O. THE DISPOSAL OF ALL WISTE MATERIALS SHALL COMPLY WITH TITLE 9, CHAPTER 9, ARTICLES 18 AND 4 OF THE HAZARDOUS WASTE REQULATIONS AS ADOPTED BY THE ARIZONA HEALTH DEPARTMENT A DEPAILORMENT AND USE OF THIS SITE WILL CONFORM WITH ALL ACCUPAGE COORS AND ORGANIZATION CONFORMER SERVICES AREA AND NAW SEEN DESIGNATED AS HAWNO AN ASSURED WATER SUPPLY.

C. ALL NEW OR RELOCATED WITH SUPPLY. THE PROVIDE BY SENTENCE OF THE PROPES ARRIVED AND WARDLAND AREAS AND DISTRIBUTION TO UP IN FORM COMPANIES AND THE PROPER MEETS FOR SENTENCE AND THE PROPER AND THE PROPERTY OF THE E. STRUCTURES AND LANDSCAPING WITHIN A TRIANGLE MEASURINGS 33" ALONG THE PROPERTY LINES WILL BE MAINTAINED AT A MAXIMUM HEIGHT OF 3". I CONSENT TO THE REPRODUCTION OF THIS SITE PLAN FOR THE MODELOGY OF THE STEPPED OF THAT IF MODIFICATIONS ARE MADE. THE ARCHITECTS WHICH MADES SLICH MODIFICATIONS ARE MADE. THE REPROVISIOLITY AND LIMBILITY FOR THE PLAN. * PARKING REQUIREMENTS MAY CHANGE ONCE ACTUAL TENANT AND USE ARE DETERMINED PROJECT DESCRIPTION:
SHELL BULLING FOR FUTURE INDUSTRIAL WAREHOUT
OR INDUSTRIAL MANUFACTURER, CERTIFICATE OF
COMPLETION (C. OF. C) SUBMITTAL. ZONING * INCLUDES FUTURE OFFICE EXPANSION.

DIAGO DEER VALLEY ARPORT OVERLAY (CURRENT AND I
BUILDING HEBHT CITY OF PHOENIX | Machine | Mach 1 SP/ 1000 SF SITE NOTES PROPOSED USE: INDUSTRIAL WAREHOUSE OR 1-CONSTRUCTION TYPE: PROJECT ADDRESS: 675 W. PINNACLE PEAK RD. PHOENIX, ARIZONA 85027 GOVERNING MUNICIPALITY CITY OF PHOENIX

