

PUD Narrative for **ASLD Supplier Site B**

A +/- 131-acre master planned industrial hub located at the northeast corner of 7th Street and Alameda Road.

Case #: Z-58-20

CITY OF PHOENIX

FEB 0 1 2021

Planning & Development Department



RVi Planning + Landscape Architecture

120 S. Ash Avenue Tempe, Arizona, 85281



Bergin, Frakes, Smalley, Oberholtzer, PLLC

4343 E. Camelback Road, Suite 210, Phoenix, Arizona, 85018



WoodPatel

2051 W. Northern Avenue #100, Phoenix, AZ 85021



CivTech

10605 N. Hayden Road #140, Scottsdale, AZ 85260



PRINCIPALS AND DEVELOPMENT TEAM

APPLICANT: CITY OF PHOENIX PLANNING & DEVELOPMENT DEPARTMENT

Contact: Joshua Bednarek, LEED AP ND

200 W. Washington Street, 3rd Floor, Phoenix, AZ 85002

(602) 256-3555, joshua.bednarek@phoenix.gov

LAND OWNER: ARIZONA STATE LAND DEPARTMENT

Contact: Mark Edelman, AICP

1616 W. Adams Street, Phoenix, AZ 85007

(602) 542-6331, medelman@azland.gov

LAND PLANNER: RVI PLANNING & LANDSCAPE ARCHITECTURE

Contact: Alex Stedman

120 S. Ash Avenue, Tempe, Arizona 85281

(480) 994-0994, astedman@rviplanning.com

LAND USE ATTORNEY: BERGIN, FRAKES, SMALLEY, & OBERHOLTZER, PLLC

Contact: Carolyn Oberholtzer

4343 E. Camelback Road, Suite 210, Phoenix, Arizona, 85018

(602) 888-7860, coberholtzer@bfsolaw.com

CIVIL ENGINEER: WOODPATEL

Contact: Michael Young, PE, LEED AP

2051 W. Northern Avenue #100, Phoenix, AZ 85021

(602) 336-7966, myoung@woodpatel.com

TRAFFIC ENGINEER: CIVTECH

Contact: Dawn Cartier, PE

10605 N. Hayden Road #140, Scottsdale, AZ 85260

(480) 659-4250, dcartier@civtech.com

TABLE OF CONTENTS

1. Purpose & Intent	5
1a. The Arizona State Land Department (ASLD)	5
1b. Planned Unit Development	5
1c. Project Overview and Goals	6
1d. General Plan Amendment	6
2. Existing Site Conditions	7
3. Development Plan	7
4. Permitted Uses	8
5. Development Standards	9
5a. Development Standards Table	9
5b. Development Standards of General Applicability	12
6. Area Plan Conformance	15
6a. Conformance with the Deer Valley Character Plan (DVCP)	15
6b. Conformance with Deer Valley Airport Overlay	17
6c. Conformance with Complete Streets Guidelines	17
7. Design Guidelines	18
8. Sustainability	20
9. Site Infrastructure	21
9a. Stormwater and Drainage	21
9b. Water and Wastewater	21

LIST OF FIGURES

Figure 1: Regional Context Map

Figure 2: Current General Plan Land Use

Figure 3: Proposed General Plan Land Use

Figure 4: Existing Zoning

Figure 5: Proposed Zoning

Figure 6: Conceptual Land Use Plan

Figure 7: Conceptual Circulation Plan

Figure 8: Deer Valley Airport Overlay

APPENDIX

Appendix A: Legal Descriptions

Appendix B: Comparative Zoning Table

1. PURPOSE & INTENT

1a. The Arizona State Land Department (ASLD)

The Arizona State Land Department (ASLD) manages over 9.2 million acres of state trust land in Arizona. Since 1915, the ASLD's mission has been to manage the assets of a multigenerational perpetual trust in alignment with the interests of the Trust's 13 beneficiaries and Arizona's future. The mission statement of the ASLD is as follows:

"To manage State Trust lands and resources to enhance value and optimize economic return for the Trust beneficiaries, consistent with sound business management principles, prudent stewardship, and conservation needs supporting socio-economic goals for citizens here today and future generations. To act in the best interest of the Trust for the enrichment of the beneficiaries and preserve the long-term value of the State Trust lands."

State Trust land is often misunderstood in terms of both its character and management. Trust land is different from public land such as parks or National Forests. Trust lands are managed by the ASLD to generate revenue for K-12 schools and 13 additional institutional beneficiaries. The Trust accomplishes its mission through its sale and lease of Trust lands for grazing, municipal, residential, commercial, mining, and open space purposes.

The ASLD, serving as the fiduciary for the Trust, is required by the Arizona Constitution to receive maximum value for the sale or lease of Trust lands for the benefit of the Trust. Given this Constitutional mandate, it is incumbent upon ASLD to carefully plan these properties to maximize their ultimate value. Accordingly, the ASLD is in the process of re-evaluating the existing development plans for the Trust lands in the area and is working with the City of Phoenix to develop plans that are appropriate for the area and that will meet market demands.

1b. Planned Unit Development

The Planned Unit Development ("PUD") zoning district is authorized by Chapter 6, Section 671 of the Zoning Ordinance of the City of Phoenix ("Phoenix Zoning Ordinance"). A PUD is intended to be a stand-a-lone document that sets forth the regulatory framework, including permitted uses, development standards and design guidelines, for a particular project ("PUD Regulations"). The PUD may only modify provisions within the Phoenix Zoning Ordinance and does not modify other City of Phoenix codes, regulations or requirements. A PUD may include background information and narrative discussion, including purpose and intent statements,

which are intended to illustrate the overall character and vision for the development. Such statements are not regulatory and are not requirements to be enforced by the City of Phoenix.

The PUD regulations apply to all property within the PUD project boundary. The PUD regulations supersede and replace all applicable Phoenix Zoning Ordinance requirements. If there is a conflict between PUD regulations and the Phoenix Zoning Ordinance, including the design guidelines within the Phoenix Zoning Ordinance, the terms of this PUD shall apply. If a provision is not addressed by the PUD, then the Phoenix Zoning Ordinance controls.

1c. Project Overview and Goals

This PUD for ASLD Supplier Site B rezones approximately 109-acres of vacant State Trust land located within the Deer Valley Village. The Site is located at the northeast corner of 7th Street and Alameda Road. See **Figure 1: Regional Context Map**. In alignment with the City's General Plan land use designations for the subject property, as amended through a concurrent minor General Plan land use amendment, this application proposes development of an industrial supplier site tailored to support the employment development located within the North Phoenix 3,500 PUD (case # Z-37-20-1). The primary goal of this PUD request is to allow for the industrial development of the site to support major economic and employment drivers within the region.

Additional goals and objectives of the ASLD Supplier Site B PUD are to:

- Enhance the value of the State Trust land on behalf of the ASLD's beneficiaries.
- Establish entitlement flexibility to support needs of the industrial suppliers that will serve the major employment generators within the region and benefit the region and City as a whole.
- Establish development and design standards to ensure land use compatibility with surrounding uses to create an appropriately sited industrial development.

1d. General Plan Amendment

The Site currently has a General Plan land use designation of Commerce/Business Park as shown in **Figure 2: Current General Plan Land Use**. This PUD request is accompanied by a Minor General Plan Amendment request to modify the Site's land use designations to Mixed Use (Commerce/Business Park/Industrial) as shown in **Figure 3: Proposed General Plan Land Use**. This revised land use designation will support the industrial development planned for this Site and in the North Phoenix region.

The Site is also governed by the following additional land planning documents:

- Deer Valley Character Area Plan
- Deer Valley Airport Overlay

The ASLD Supplier Site B PUD will comply with the above-mentioned planning documents.

2. EXISTING SITE CONDITIONS

The ASLD Supplier Site B is approximately 109 gross acres in size and is located within the Deer Valley Village at the northeast corner of 7th Street and Alameda Road. The Site, which is generally flat and does not include significant topographical or natural features, is currently undeveloped. As shown in **Table 1: Surrounding** Uses, below, the Site is surrounding by other vacant lands with Industrial and Commerce/Business Park land use designations.

Table 1: Surrounding Uses				
Location	APN	General Plan	General Plan Zoning	
North	N/A	Commerce / Business Park, Future Parks/Open Space or S-1 1 du/ac		Vacant State Trust Land
West	N/A, 212-19- 003E	Commerce / Business Park, Floodplain	S-1	Vacant State Trust Land, Bureau of Reclamation, Landscaping, Trucking, Salvage
South	N/A	Industrial	CP/GCP PCD	Vacant State Trust Land, Bureau of Reclamation
East	N/A	Commerce / Business Park	County	Vacant State Trust Land

3. DEVELOPMENT PLAN

The ASLD Supplier Site B PUD provides the regulatory framework for development of an industrial supplier site to promote regional economic development. As shown on **Figure 4: Existing Zoning**, the Site is currently zoned S-1, and rezoning the Site to PUD will establish the necessary development standards and permitted uses to allow for the development of the property as an industrial supplier site while maintaining compatibility with surrounding uses. See **Figure 5: Proposed Zoning**.

The ASLD Supplier Site B PUD provides for a variety of industrial land use types that are consistent and compatible with adjacent properties. The flexibility and enhancement of site design standards proposed with this PUD offers a desirable improvement over conventional zoning standards and directly promotes the appropriate and efficient use of land and infrastructure. See **Figure 6: Conceptual Land Use Plan**.

4. LAND USES

Uses allowed within the ASLD Supplier Site B PUD include the following:

- All uses permitted in the A-2 Light Industrial District per Zoning Ordinance Section 628.B&C.
- All uses permitted in the Commerce Park District: General Commerce Park Option per Zoning Ordinance Section 626.F.

PROHIBITTED USES

Single family and multifamily residential development

5. DEVELOPMENT STANDARDS

5a. Development Standards Table

Development Standards are essential to maintaining land use compatibility between neighboring uses. This ASLD Supplier Site B PUD utilizes the A-2 Industrial District with a MR Mid-Rise District overlay as base zoning designations with modifications indicated below. Development standards within this PUD are generally in conformance with the standards of these districts with exceptions to promote enhanced perimeter buffering standards and allow for structure heights that facilitate the unique needs of the future industrial uses on the property. These standards are identified in **Table 2: Development Standards**.

Table 2: Development Standards			
Building Height:	Eighty (80) foot maximum height. In addition to the building height exceptions outlined in the Zoning Ordinance (Section 701.B), non-habitable mechanical equipment and structures that may include, but are not limited to, elements such air separators, exhaust pipes, storage tanks, and gas processing equipment are permitted up to one hundred fifty (150) feet in height.		
Open Space:	For any property development in excess of fifty-six (56) feet: A minimum of ten (10%) percent of the parcel's total net area shall be open space with appropriate landscaping and other employee-oriented amenities as identified within Section 7:Design Guidelines.		
Building setback adjacent to a collector / arterial street:	Min. fifty (50) feet		
Building setback adjacent to a non- collector / non-arterial street:	Min. twenty (20) feet		
Building setback not adjacent to a street:	Min. zero (0) feet		

Table 2: Development Standards (Continued)				
Screening				
Screening for Parking or Loading and Unloading Areas where within one hundred fifty (150) feet of a Residence District:	high if the parking area is located in a yard as specified in Section			
Screening for Open Storage Use:	Per A-2 Code - Any outside storage or use within one hundred (100) feet of a residential district or any public street shall be screened by a six (6) foot high solid fence or wall. Per A-2 Code - Height of Open Storage: Open storage shall be no higher than six (6) feet plus one (1) foot in height for every additional three (3) feet of setback from a property line. If the storage area is within one hundred fifty (150) feet of a public street, screening in the addition to the required six (6) foot high solid fence or wall shall include fifteen (15) gallon trees spaced no more than twenty-five (25) feet apart and with an adequate watering system.			
Screening for Open Storage Use:	Per A-2 Code - Except for vehicle parking areas, no outdoor uses, outdoor storage, or open buildings shall be within seventy-five feet of a public street.			
Screening for Surface Parking	Per MR Code - For any site development in excess of fifty-six (56) feet: all surface parking must be buffered by landscaping regardless of whether located in side yards or rear yards.			

Table 3: Landscape Development Standards				
Landscape setback adjacent to a collector / arterial street:	Min. fifty (50) feet			
Landscape setback adjacent to a non-collector / non-arterial street:	Min. twenty (20) feet			
Landscape setback not adjacent to a street:	Min. zero (0) feet			
STREETSCAPE, ALONG ARTERIAL A	ND COLLECTOR ROAD FRONTAGES			
Plant Type:	Minimum Planting Size			
Trees*	Min. 2-inch caliper (50% of required trees)			
	Min. 3-inch caliper or multi-trunk tree (25% of required trees)			
	Min. 4-inch caliper or multi-trunk tree (25% of required trees)			
Shrubs	Min. five (5) 5-gallon shrubs per tree			
Groundcover	roundcover Min. 60% live coverage			
DETACHED SIDEWALKS ALONG ARTERIAL AND COLLECTOR STREETS				
Detached Sidewalk****	Sidewalk Width: Minimum 6-feet			
	Landscape Strip: Minimum ten (10) feet			
PARKING LOT AREA				
Interior surface area (exclusive of perimeter landscaping and all required setbacks)	Min. 10%			
Landscaped planters	At ends of each row of parking & approximately every 110'			
Landscaped planters**, single row of parking	Min. 120 sq. ft.***			
Landscaped planters**, double row of parking	Min. 240 sq. ft.***			
Additional parking lot landscaping	As needed to meet 10% minimum requirement, evenly distributed throughout the entire parking lot. Min. interior dimension 5' (length and width).			
Plant Type:	Plant Type: Minimum Planting Size			
Trees	Min. 2-inch caliper (60% of required trees)			
	Min. 1-inch caliper (40% of required trees)			

Table 3: Landscape Development Standards (Continued)				
RETENTION BASINS	RETENTION BASINS			
Stormwater Management	Where conditions allow, retention basis shall be planted with a minimum of 60% live coverage of plants to serve as bioswales reducing urban runoff and promoting vegetation on the site			
Plant Type:	Minimum Planting Size			
Trees	Min. 2-inch caliper (40% of required trees) Min. 1-inch caliper (60% of required trees)			
Shrubs	Min. five (5) 5-gallon shrubs per tree			

^{*} Minimum double row of trees planted 20 feet on center or equivalent groupings.

- *** Not to exceed the length of a standard City of Phoenix parking stall. Modifications to the square footage may be approved by Planning and Development Department if the overall intent of the standard is being met.
- ****Standards shall only apply to new sidewalk construction and shall not affect any existing sidewalks along arterial and collector roads may remain in place.

5b. Development Standards of General Applicability

Development standards relating to the following elements within ASLD Supplier Site B shall adhere to City of Phoenix Zoning Ordinance standards except as modified through this PUD.

PARKING

The minimum number of required parking spaces shall be as set forth is Section 702 of the Phoenix Zoning Ordinance. This provision shall not limit the ability of the applicant or end user to apply for a zoning adjustment application to further modify any development standard or ordinance provision relating to parking.

FENCES AND WALLS

All screen walls and fences shall comply with the Phoenix Zoning Ordinance, Section 703: Landscaping, Fences and walls.

^{**} Measured from inside face of curb to inside face of curb.

SHADE

Shading of pedestrian spaces is necessary for summer comfort. Any plazas, courtyards, and sidewalks must contain spaces within them that are shaded in the summer months, but that allow for sun penetration in the winter months. The following shade provisions apply:

- Minimum 50% shading of all publicly accessible sidewalks and walkways by means of vegetation at maturity and/or shade structures.
- Minimum 75% shading of all publicly accessible sidewalks and paths along arterial and collector roadways by means of vegetation at maturity and/or shade structures.

LIGHTING

Exterior lighting throughout the site shall be in conformance with the provisions set forth in City of Phoenix Zoning Ordinance Section 507. Tab. A.II. A.8: Site Lighting and in Phoenix City Code Section 23-100: Outdoor Lighting.

SIGNS

Signs are allowed within ASLD Supplier Site B pursuant to City of Phoenix Zoning Ordinance Section 705. A comprehensive sign plan shall be processed for approval for all commercial uses in accordance with Section 705.E.2 of the Phoenix Zoning Ordinance.

PEDESTRIAN CIRCULATION

Pedestrian circulation and connectivity is required for ASLD Supplier Site B. See **Figure 7: Conceptual Circulation Plan**. The following provisions shall guide pedestrian connectivity across the site:

- A publicly accessible detached meandering sidewalk shall be provided along perimeter arterial and collector street frontages. This sidewalk shall be a minimum 75% shaded at maturity.
- Pedestrian accesses to the site from the sidewalk should be attractive and inviting and separated in distance from vehicular traffic to provide a design that accentuates and prioritizes the importance and care of patrons arriving to the site on foot.
- Generally, connect all public building entrances and exits, parking areas, and all
 public sidewalks utilizing the minimum possible distance and providing the most
 direct route.

- Building entrances should be identifiable at a pedestrian scale and directly accessible from a public sidewalk. The developer shall provide ADA compliant pedestrian access to and from the site, connecting the sidewalk / sidewalks and the main entrance of the building in the most direct route. At properties located in signalized intersections (or future signalized intersections), additional ADA complaint pedestrian paths shall be provided from the traffic signal (or future site of a traffic signal) to the entrances of the building in the most direct route.
- Appropriate street lighting shall be provided in accordance with City of Phoenix Standards.
- Sidewalks along the site perimeter shall be detached and shade shall be provided along both sides of the sidewalk with single-trunk trees. Single trunk trees should alternate with other vegetation within the landscape strip to discourage pedestrians from crossing mid-block.
- All cross access agreements within the development shall contain a pedestrian pathway.
- Enhanced surfacing materials, such as stamped or colored concrete or other
 pavement treatments, that visually contrast with the adjacent parking and drive aisle
 surfaces shall be provided to delineate all areas where pedestrian paths cross drive
 aisles.
- The Street Transporation Department has identified a multi-use trail bisecting the site from 7th Street to Alameda Road. New development along this trail corridor shall include the dedication of a multi-use trail easement (MUTE) and improvements of a landscaped multi-use trail (MUT).

BIKE INFRASTUCTURE

Bike lanes exist along both 19th Avenue and Pinnacle Peak Road. Development within ASLD Supplier Site A shall provide bike parking in accordance with City of Phoenix standards. Bike parking areas shall:

- be paved with a solid surface;
- include a ramp for access;
- be located within close proximity to building entries; and
- have a minimum 50% shade coverage.

6. AREA PLAN CONFORMANCE

The ASLD Supplier Site B is governed by a series of applicable area plans to ensure the site's regional compatibility. These plans include the Deer Valley Character Plan, Deer Valley Airport Overlay Plan, and the city's Complete Streets Guidelines. Below is a discussion of how the ASLD Supplier Site B will be in conformance with these above-mentioned area plans.

6a. Conformance with the Deer Valley Character Plan (DVCP)

The ASLD Supplier Site B is located within the Deer Valley Village and is governed by the Deer Valley Character Plan (DVCP). The Deer Valley Village is distinguished by its attraction for business, variety of housing types and density ranges, the Phoenix Deer Valley Airport, and easy access to the regional freeway system. The Deer Valley is also characterized by its considerable commerce and industrial land which is highly suitable to area employment and commerce needs. Below is a description of the ways in which the ASLD Supplier Site B is in conformance with relevant objectives of the DVCP.

LAND USE GOALS

- Support General Plan Land Use Map and zoning changes that will facilitate the location of employment generating uses in each of the designated employment centers (DVCP pg. 10).
- Encourage land uses that promote the growth of entrepreneurs or new businesses in Phoenix in appropriate locations (DVCP pg. 10).
- Discourage the location of incompatible uses near base industrial clusters (DVCP pg. 10).
- Maximize use of existing infrastructure and carrying capacity by encouraging redevelopment and infill (DVCP pg. 10).

Response: This PUD establishes the necessary conditions to support robust industrial development of this Site. This will be an employment generating use which will support regional employment centers including the North Phoenix 3,500 PUD employment hub. The rezoning of this site to PUD will facilitate new business investment within this industrial area of the DVCP. Given that this area is already home to several industrial/employment uses, this is an appropriate location for continued industrial development expansion capitalizing on existing infrastructure carrying capacity and land use compatibility.

DESIGN

- Pursue creative, innovative, and environmentally-sound methods to capture and use stormwater and urban runoff for beneficial purposes (DVCP pg. 13).
- Encourage construction plans that reflect a systematic and integrated approach to building design, civil engineering, and landscape architecture in order to maximize the potential for rainwater harvesting and stormwater retention for landscape watering (DVCP pg. 13).

Response: Detailed engineering will be provided during future phases of the development process identifying specifics of the grading and drainage plan to capture and manage onsite stormwater. A combination of retention basis and bioswales will reduce urban runoff and promote vegetation on the site. The ultimate construction plans will integrate the building design, civil engineering, and landscape design to maximize this stormwater management potential.

DESIGN PRINCIPLES

• Design industrial sites to be well screened from adjacent sensitive land uses such as residential (DVCP pg. 14).

Response: While the ASLD Supplier Site B is not located adjacent to sensitive land uses such as residential, appropriate screening measures will be implemented to promote an attractive streetscape and to ensure compatibility with adjacent uses. **Table 2: Development Standards** identifies enhanced building and landscape setback requirements for the site. Per the landscape design guidelines identified in **Section 5b**, a double row of shade trees is required along the site's arterial and collector street frontages and 60% live coverage of plant materials are required within the front yard area. Screen walls will be provided were appropriate and necessary.

OPPORTUNITIES FOR GROWTH & INVESTMENT

 Maintaining Shaded Streetscapes: Many parts of the village have a lack of walkable, shaded streetscapes, especially in areas with existing transit. Enhancements to the streetscape should be encouraged whenever possible (DVCP pg. 17).

Response: The ASLD Supplier Site B will be in conformance with the Complete Streets elements identified in **Section 6d** of this Narrative. These Complete Street elements include the provision of tree-lined detached sidewalks with 75% shading along arterial and collector roadways. These enhanced sidewalk improvements will support pedestrian circulation within the area.

6b. Conformance with Deer Valley Airport Overlay

Section 658 of the Phoenix Zoning Ordinance outlines regulations relating to the Deer Valley Airport Overlay. The Deer Valley Airport Overlay (DVAO) is intended to protect the health, safety and welfare of persons and property in the vicinity of the Deer Valley Airport and to protect the long term viability of the airport by ensuring land use compatibility with airport operations, projecting navigable airspace from physical encroachment, and requiring permanent notice of flight operations to property owners.

As shown on **Figure 8: Deer Valley Airport Overlay**, the ASLD Supplier Site B site is located within Area 1 of the Deer Valley Airport Overlay. This is the least restrictive portion of the DVAO. Per Area 1 of the DVAO, the underlying zoning shall establish the allowable height for a parcel. In this case, this the height standard identified within **Table 2: Development Standards** establishes the allowable height for the site. Note that all heights shall be measured from the existing natural grade of the site.

Per the DVAO Avigation Notice Requirement, the property owner shall provide a copy of the recorded avigation notification to the Planning and Development Department when applying for a building permit. This notice shall apply to the expansion of an existing building or new construction great than 2,000 square feet in size.

6c. Conformance with Complete Streets Guidelines

In 2018 the City of Phoenix adopted Complete Streets Design Guidelines with the goal promoting health and safety through active streetscapes. Streets within the ASLD Supplier Site B PUD shall conform to the following elements of the Complete Streets Design Guidelines:

- The unique character of the area shall be considered during the design of street projects.
- Streets shall be designed to promote safely for all users, particularly children, the elderly, those with disabilities, transit users and more vulnerable modes (walking, bicycling, transit).
- Shade shall be a primary technique to reduce ambient temperatures and to reduce direct sunlight exposure for pedestrians and cyclists.
- Streetscape designs shall include pedestrian infrastructure with pedestrian through zones free of impediments.
- Detached sidewalks will be provided along arterial and collector roadways. These
 detached sidewalks will be located between a double row of trees which will provide 75%
 shading at full maturity.

• A multi-use trail is planned to bisect the site from 7th Street to Alameda Road. A multi-use trail easement (MUTE) and landscaped multi-use trail (MUT) improvements will be required to be provided as the site develops.

7. DESIGN GUIDELINES

The ASLD Supplier Site B development plan will promote flexibility in uses and site design while providing consistent design standards and guidelines to direct development within the site. The design guidelines identified below serve as a tool to ensure ongoing compatibility across the site as the project develops. The ASLD Supplier Site B will adhere to the following PUD Design Expectations:

SUSTAINABILITY

Objective - Provide Thermal Comfort for all Users

- Minimum 50% shading of all publicly accessible sidewalks and walkways by means of vegetation at maturity and/or shade structures.
- Minimum 75% shading of all publicly accessible sidewalks and trails along arterial and collector roadways by means of vegetation at maturity and/or shade structures.

ARCHITECTURAL DESIGN

Objective – Visual interest with unified elements to establish a sense of place

- <u>Incorporating innovative textures, materials, colors:</u> Building facades facing arterial roadways shall incorporate a minimum of two (2) different materials.
- <u>Distinct Entry Features:</u> Public building entries are to be clearly identifiable and shall incorporate functional shade elements such as awnings and canopies to create a comfortable entry experience while addressing pedestrian scale.

OPEN SPACE DESIGN

Objective – Provide diversified amenities for optimum recreational use and gathering places for community interaction

Improved plazas, courtyards, break areas: A minimum of one (1) enhanced pedestrian plaza and/or promenade shall be provided within commercial parcels that exceed five (5) acres in size. The plaza and/or promenade shall be a minimum of 500 square feet and shall include shading and seating elements as well as landscaping elements including enhanced surfacing materials (e.g. stamped or colored concrete), specimen plantings, and lighting.

SITE DESIGN / DEVELOPMENT

Objective – Innovative design of access, circulation, privacy, security, shelter, and other factors to create a unique location that complements the surrounding context

- Mitigation of adverse effects (screening, landscape buffers, wall heights, etc.): Building
 and landscape setbacks are to be provided according to the standards identified in
 Table 2: Development Standards. Front setback areas to be enhanced by providing
 the following:
 - o Double row of trees
 - o 60% live coverage by landscape materials
 - Parking areas to be screened minimum 30-inch solid screen wall and associated landscaping.

LANDSCAPING ENHANCEMENTS

Objective – Provide shade and soften the look of the development to create a more natural environment

- <u>Maturity of trees:</u> Trees provided along arterial streets are to meet City of Phoenix minimum required caliper sizes in accordance with Section 507, Tab A.
- Xeriscaping: Drought tolerant plants identified on the Arizona Municipal Water Users
 Association (AMWUA) Low Water Plant List shall make up a minimum of 75% of any
 approved landscape palette.

8. SUSTAINABILITY

The following sustainability practices are encouraged throughout ASLD Supplier Site B. Development must incorporate a minimum of five (5) of the following sustainability principles as approved by the Planning and Development Department. Items shown in italics will be measurable and enforceable by the City.

- Incorporate LED and energy efficient lighting technology into all lighting constructed on the site, including parking lots and streets.
- Use roofing materials that specify a high Solar Reflectance Index for a minimum of 75% of the roof surface area.
- Provide landscape and stormwater management that seek to retain storm runoff where appropriate and allow it to provide water for landscaping and improve groundwater conditions.
- Utilize "Smart" irrigation control systems.
- Utilize efficient drip irrigation technology.
- All landscape lighting to be on timer controls.
- Shade surface parking spaces using vegetation, low-sloped structural shading with a minimum SRI of 29, or a similar material that achieved shading with high reflectivity.
- Building designs should respond to the southwest climate by incorporating materials and design methods suitable for the region.
- Select building materials and colors to reduce overall heat gain.
- Design to reduce energy loads by addressing passive design elements (i.e. daylight, natural ventilation, solar mass) and active design elements (i.e. environmental conditioning methods, radiant heating and cooling, shared building systems).
- Provide slope stabilizing plant material where appropriate to limit erosion.
- Where possible, locate shade trees along western building facades to reduce solar heat gain.

9. SITE INFRASTRUCTURE

9a. Stormwater and Drainage

The Site generally slopes from northeast to southwest at approximately one percent (1%) and is currently undeveloped native desert typical of the Sonoran Desert. The Central Arizona Project Canal (CAP) is immediately downstream and the Cave Buttes Dam is northeast of the Site. The Site receives offsite storm water from the northern hillside and mountainous desert terrain and has washes that either traverse or originate on the property. The Site is within a FEMA Zone X area and is not within a FEMA Special Flood Hazard Area.

The Site will be required to intercept upstream offsite storm water and convey it through or around the Site and discharge at the historical outfall location. Per the City of Phoenix development regulations, the Site will retain the 100-year, 2-hr storm runoff volume in surface or underground storage facilities.9b. Water and Wastewater

WATER

City of Phoenix (City) will be the potable water service provider for the Site. There are no existing water distribution mains near the Site and a new transmission main is required connecting Zone 5ED with Zone 5E to service the Site. Approximately 30,000 lineal feet of 20-inch transmission main shall extend from the intersection of Cave Creek Road and Desert Peak Parkway to north of the CAP canal at North Valley Parkway. In addition, the adjacent public roadways including 7th Street, Alameda Road and 11th Street will require a minimum 12-inch distribution main. Extension of these transmission and water distribution mains will be required to provide water service.

An internal looped water system off these distribution mains will provide potable water and fire flow. The water system will be designed and constructed in accordance with City of Phoenix Water Services Department Design Standards.

WASTEWATER

City of Phoenix (City) will be the wastewater service provider for the Site. According to City of Phoenix representatives, the City can provide service to the area; however downstream capacity is a dynamic condition and will be evaluated on a first serve basis. There are no existing wastewater collection mains near the Site. There are existing 24-inch dual force mains that traverse the north boundary of the Site; however these are not available to serve the Site. A 12-inch gravity wastewater main exists near 7th Street and Pinnacle Peak Road. To service the Site a wastewater line will need to extend to the intersection of 7th Street and Pinnacle

Peak Road to discharge to the gravity system. Extension of a gravity system or a lift station and force main will be required to discharge to the City's wastewater collection system. The City does not guarantee sewer capacity until either the preliminary site plan approval or building permit approval stage. If there is not adequate capacity the development will be required to upsize the downstream wastewater mains as necessary. The wastewater system will be designed and constructed in accordance with City of Phoenix Water Services Department Design Standards.

9c. Roadway Infrastructure

The following roadway infrastructure improvements are required:

- The developer shall dedicate 65-feet of right-of-way and construct the east half of 7th Street for the full limits of the project per Cross Section B standards identified on the City pf Phoenix Street Classification Map, as approved by the Planning and Development Department.
- Alameda Road east of 7th Street is a Maricopa County controlled Roadway, Roadway improvements and dedications along this stretch shall follow MCDOT standards per MCDOT permit and approvals.
- The developer shall construct all streets within and adjacent to the development with paving, curb, gutter, sidewalk, curb ramps, streetlights, median islands, landscaping and other incidentals as per plans approved by the Planning and Development Department. All improvements shall comply with all ADA accessibility standards.

APPENDIX A: LEGAL DESCRIPTION

Wood, Patel & Associates, Inc. 602.335.8500 www.woodpatel.com

November 18, 2020 WP# 205193.01 Page 1 of 3 See Exhibit "A"

LEGAL DESCRIPTION Supplier Site B Overall Boundary

A parcel of land lying within the west half of Section 9, Township 4 North, Range 3 East, of the Gila and Salt River Meridian, Maricopa County, Arizona, more particularly described as follows:

BEGINNING at the west quarter corner of said Section 9, a 3-inch Maricopa County Highway Department (MCHD) brass cap in handhole (BCH) 0.6' down no stamping, from which the northwest corner of said section, a 3-inch Maricopa County (MC) brass cap (BC) 0.2' up stamped T4N R3E S5 S4 S8 S9 LS 33307 2004, bears North 00°01'03" East (basis of bearing), a distance of 2638.84 feet;

THENCE along the west line of said section, North 00°01'03" East, a distance of 1319.42 feet, to the northwest corner of the south half of the northwest quarter of said section;

THENCE leaving said west line, along the north line of said south half, North 88°08'00" East, a distance of 2608.27 feet, to the northeast corner of the south half of the northwest quarter of said section:

THENCE leaving said north line, along the north-south mid-section line of said section, South 00°05'32" East, a distance of 1158.73 feet, to the centerline of Alameda Road per Arizona State Land Department (ASLD) right-of-way (R/W) Number 16-101308;

THENCE leaving said mid-section line, along said centerline, South 42°40'13" West, a distance of 45.60 feet;

THENCE South 46°06'51" West, a distance of 274.04 feet;

THENCE South 51°51'13" West, a distance of 203.20 feet;

THENCE South 53°46'53" West, a distance of 552.22 feet;

THENCE South 57°15'51" West, a distance of 219.92 feet;

THENCE South 67°23'20" West, a distance of 194.39 feet;

THENCE South 77°58'06" West, a distance of 124.90 feet;

THENCE South 87°07'06" West, a distance of 198.80 feet;

THENCE North 89°57'27" West, a distance of 1090.43 feet, to the west line of said section;

Legal Description Supplier Site B Overall Boundary November 18, 2020 WP# 205193.01 Page 2 of 3 See Exhibit "A"

THENCE leaving said centerline, along said west line, North 00°00'47" East, a distance of 658.53 feet, to the **POINT OF BEGINNING**.

Containing 4,768,879 square feet or 109.4784 acres, more or less.

Subject to existing right-of-ways and easements.

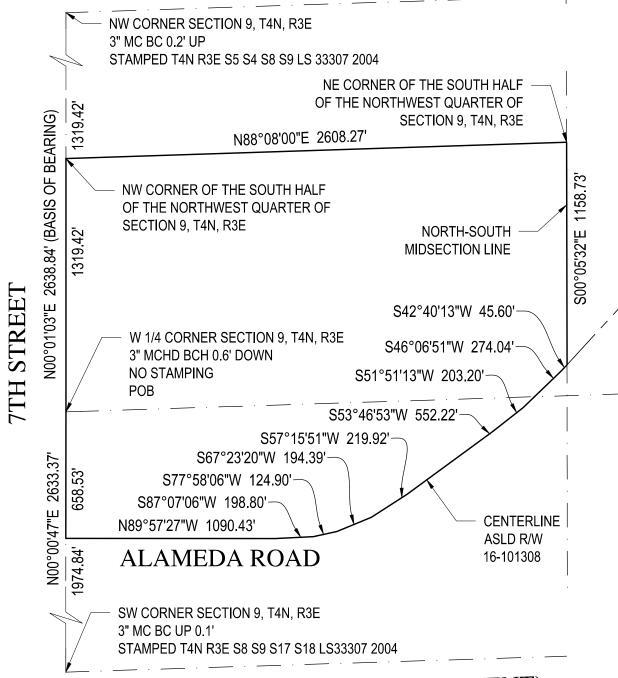
This Legal description was prepared without the benefit of survey fieldwork and is based on the Record of Survey of PLSS Subdivision Maricopa County Geodetic Densification and Cadastral Survey recorded in Book 704, page 32, Maricopa County Records and other client provided information. Any monumentation noted in this parcel description is based on said Record of Survey.

Y:\WP\Parcel Descriptions\2020\205193.01 Supplier Site B Overall Boundary L02 11-18-20.docx

EXPIRES 06-30-23

THOMAS R.

HAPPY VALLEY ROAD (ALIGNMENT)



PINNACLE PEAK ROAD (ALIGNMENT)







EXHIBIT "A"

SUPPLIER SITE B OVERALL BOUNDARY 11/18/2020 WP# 205193.01 PAGE 3 OF 3 NOT TO SCALE

Z:\2020\205193\Survey\Legal\5193-L02.dwg

EXPIRES 06-30-23

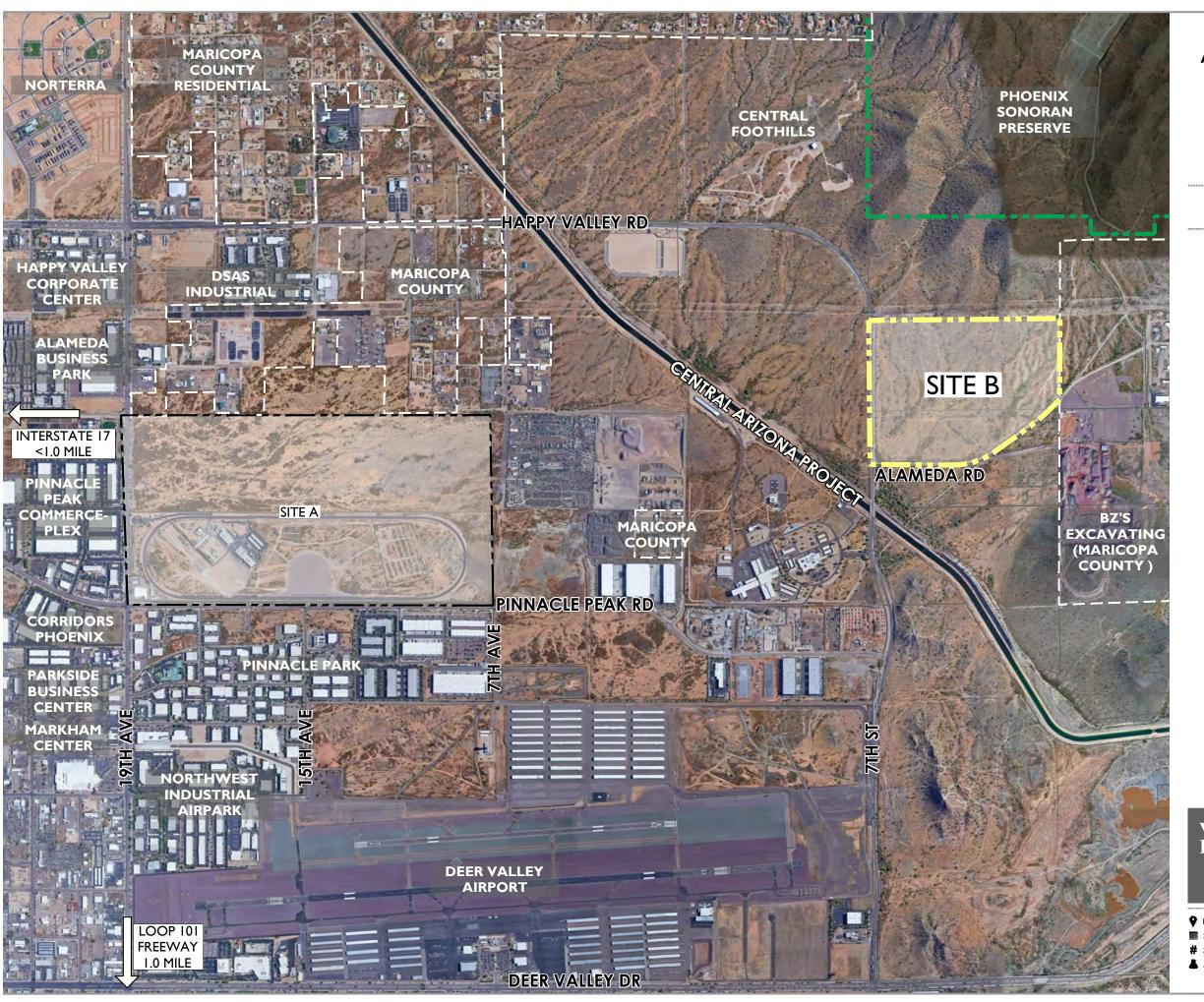
APPENDIX B: COMPARATIVE DEVELOPMENT STANDARDS TABLE

Table 2: Development Standards			
	A-2 District Development	MR District Development	Proposed ASLD Supplier Site
	Standards	Standards	A Development Standards
Building	Fifty-six-foot (56) maximum	No building shall exceed a	Eighty (80) foot
Height:	height; up to eighty (80) feet	height of one hundred	maximum height.
	allowable with a use permit	ninety (190) feet.	
	with a specific plan of		In addition to the
	development. Requests to		building height
	exceed this limit for a		exceptions outlined in
	warehouse up to a maximum		the Zoning Ordinance
	height of one hundred ten		(Section 701.B), non-
	(110) feet may be granted by		habitable mechanical
	the City Council upon		equipment and
	recommendation from the		structures that may
	Planning Commission in		include, but are not
	accordance with the		limited to, elements such
	standards and procedures of		air separators, exhaust
	Section 506 and upon a		pipes, storage tanks, and
	finding that such additional		gas processing
	height is not detrimental to		equipment are permitted
	adjacent property or the		up to one hundred fifty
	public welfare in general.		(150) feet in height.
Open Space:	n/a	For any site development	For any property
		in excess of fifty-six (56)	development in excess of
		feet: A minimum of thirty	fifty-six (56) feet: A
		(30%) percent of a	minimum of ten (10%)
		project's total net area	percent of the parcel's
		shall be open space with	total net area shall be
		appropriate landscaping	open space with
		and other pedestrian-	appropriate landscaping
		oriented amenities. This	and other employee-
		area shall be excusive of	oriented amenities as
		setbacks, areas open to	identified within Section
		vehicular traffic and	7:Design Guidelines.
		parking areas.	

Table 2: Development Standards (Continued)			
	A-2 District Development Standards	MR District Development Standards	Proposed ASLD Supplier Site A Development Standards
Setback Require	ments		
Front yard requirements:	Section 701.D.3 shall apply to yards on an arterial or collector street, adjacent to a canal right-of-way, and when any yard on a public street is on a block where either side of the street contains residential zoning.	For any site development not exceeding four (4) stories or fifty-six (56) feet, the yard and area requirements set forth in the district with which the M-R district is combined shall control. For any Site development in excess of four (4) stories or fifty-six (56) feet: There shall be a front yard having a depth as provided in Section 701 D.	Building & landscape setback adjacent to collector and arterial streets: Min. fifty (50) feet. Building & landscape setback adjacent to noncollector and non-arterial streets: Min. twenty (20) feet.
Side yard requirements:	For side and rear yards there shall be a thirty (30) foot setback where adjacent to a residential district for closed buildings and one hundred fifty feet for open buildings or use.	For any Site development in excess of four (4) stories or fifty-six (56) feet: There shall be a side yards having a width as provided in section 701.D, subject to the exceptions provided in Section 701.A.3.	Building & landscape setback adjacent to collector and arterial streets: Min. fifty (50) feet. Building & landscape setback adjacent to non- collector and non-arterial streets: Min. twenty (20) feet. Building and landscape setback not adjacent to streets: Min. zero (0) feet.
Rear yard requirements:	n/a	For any Site development in excess of four (4) stories or fifty-six (56) feet: There shall be a rear yard having a depth as provided in Section 701.D.	Building & landscape setback adjacent to non- collector and non-arterial streets: Min. twenty (20) feet. Building and landscape setback not adjacent to streets: Min. zero (0) feet.

Table 2: Development Standards (Continued)			
	A-2 District Development	MR District Development	Proposed ASLD Supplier Site A
	Standards	Standards	Development Standards
Screening			
Screening for	For employee and customer	n/a	Per A-2 Code - For employee
Parking or	parking a four (4) to six (6) foot		and customer parking a four
Loading and	wall or landscaped berm is		(4) to six (6) foot wall or
Unloading	required. The wall may be		landscaped berm is required.
Areas where	three (3) feet high if the parking		The wall may be three (3) feet
within one	area is located in a yard as		high if the parking area is
hundred fifty	specified in Section		located in a yard as specified in
(150) feet of a	628.E.2.b(1).		Section 628.E.2.b(1).
Residence	In areas used for truck parking,	n/a	Per A-2 Code - In areas used
District:	loading or unloading, an eight		for truck parking, loading or
	(8) foot high wall is required.		unloading, an eight (8) foot
	-		high wall is required.
Screening for	Any outside storage or use	n/a	Per A-2 Code - Any outside
Open Storage	within one hundred (100) feet		storage or use within one
Use:	of a residential district or any		hundred (100) feet of a
	public street shall be screened		residential district or any
	by a six (6) foot high solid fence		public street shall be screened
	or wall.		by a six (6) foot high solid fence
			or wall.
	Height of Open Storage:	n/a	Per A-2 Code - Height of
	Open storage shall be no		Open Storage:
	higher than six (6) feet plus one		Open storage shall be no
	(1) foot in height for every		higher than six (6) feet plus one
	additional three (3) feet		(1) foot in height for every
	of setback from a property		additional three (3) feet
	line. If the storage area is		of setback from a property
	within one hundred fifty (150)		line. If the storage area is
	feet of a public		within one hundred fifty (150)
	street, screening in the		feet of a public
	addition to the required six (6)		street, screening in the
	foot high solid fence or wall		addition to the required six (6)
	shall include fifteen (15) gallon		foot high solid fence or wall
	trees spaced no more than		shall include fifteen (15) gallon
	twenty-five (25) feet apart and		trees spaced no more than
	with an adequate watering		twenty-five (25) feet apart and
	system.		with an adequate watering
			system.

Table 2: Development Standards (Continued)			
	A-2 District Development Standards	MR District Development Standards	Proposed ASLD Supplier Site A Development Standards
Screening for Open Storage Use:	Except for vehicle parking areas, no outdoor uses, outdoor storage, or open buildings shall be within seventy-five feet of a public street.	n/a	Per A-2 Code - Except for vehicle parking areas, no outdoor uses, outdoor storage, or open buildings shall be within seventy-five feet of a public street.
Screening for Surface Parking	n/a	For any site development in excess of fifty-six (56) feet: all surface parking must be buffered by landscaping regardless of whether located in side yards or rear yards.	Per MR Code - For any site development in excess of fiftysix (56) feet: all surface parking must be buffered by landscaping regardless of whether located in side yards or rear yards.



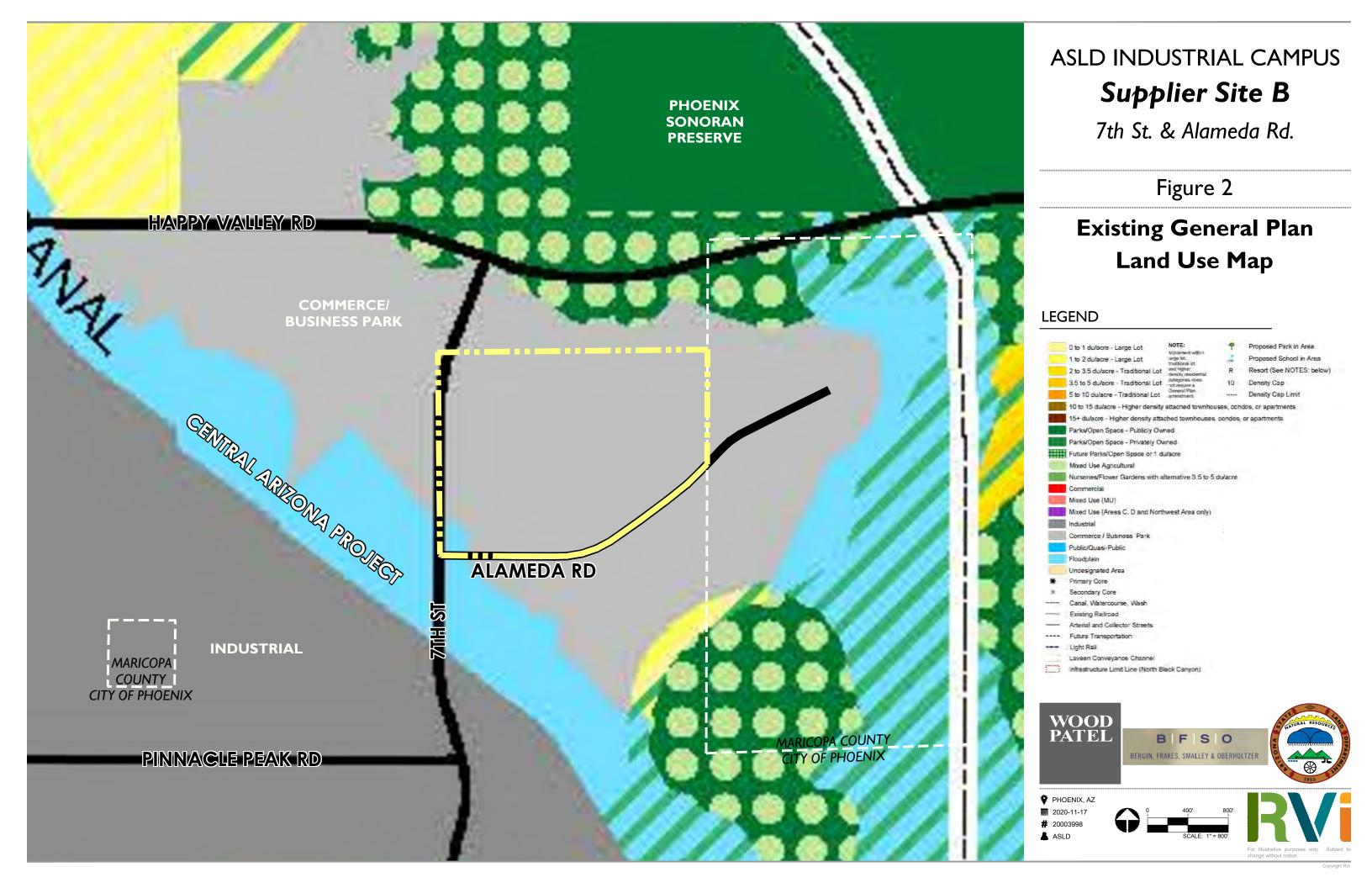
ASLD INDUSTRIAL CAMPUS Supplier Site B

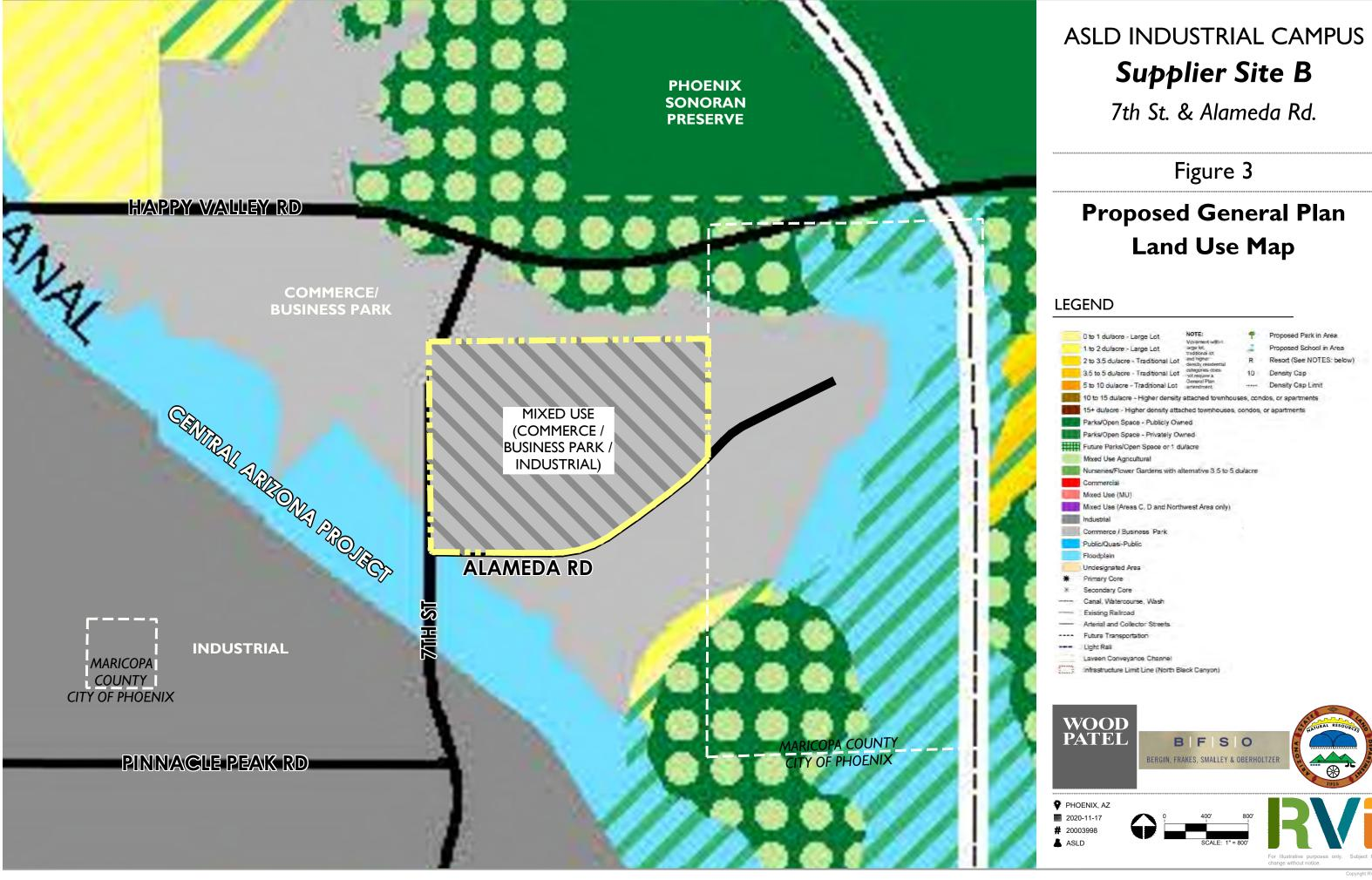
7th St. & Alameda Rd.

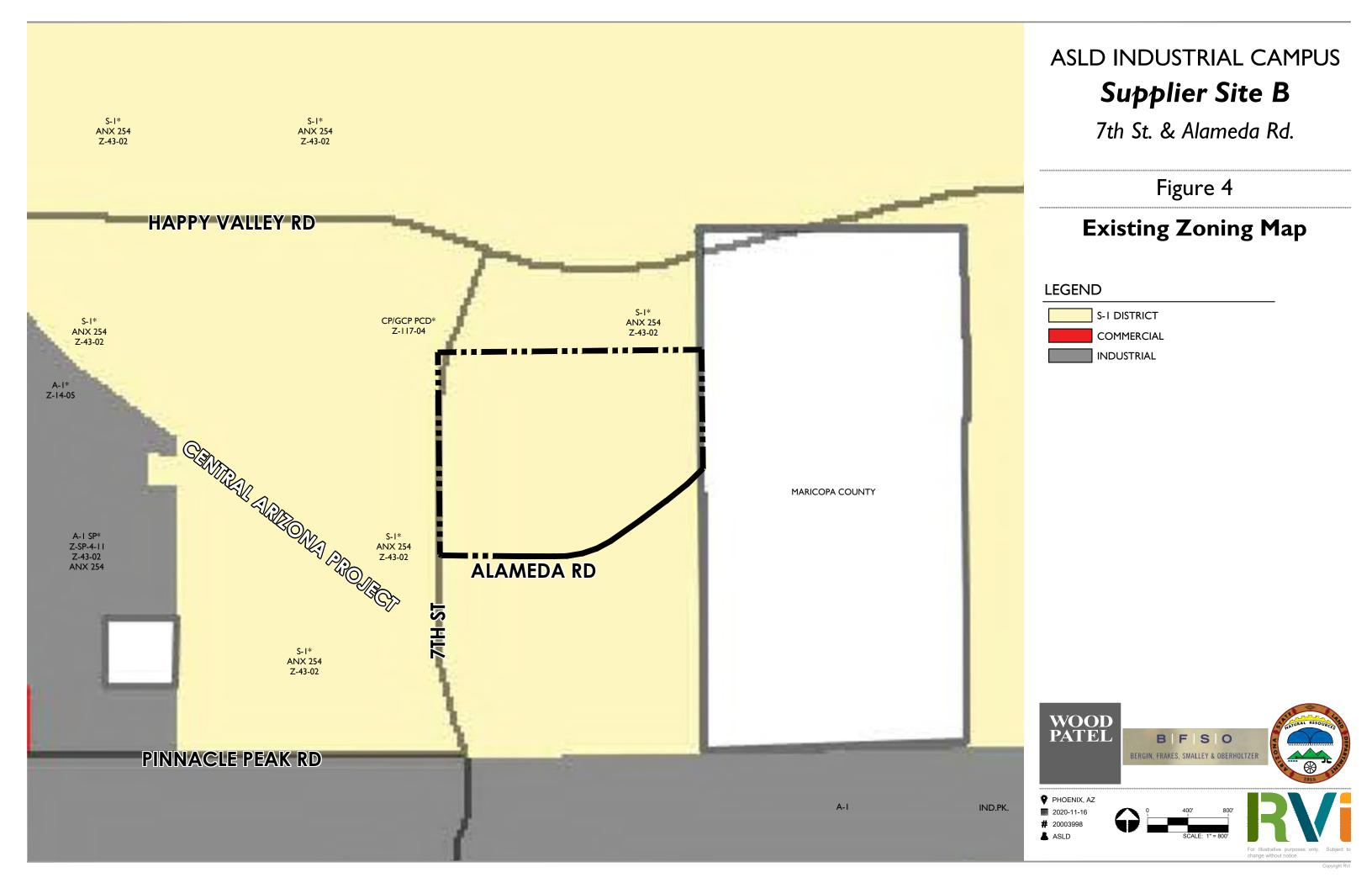
Figure I

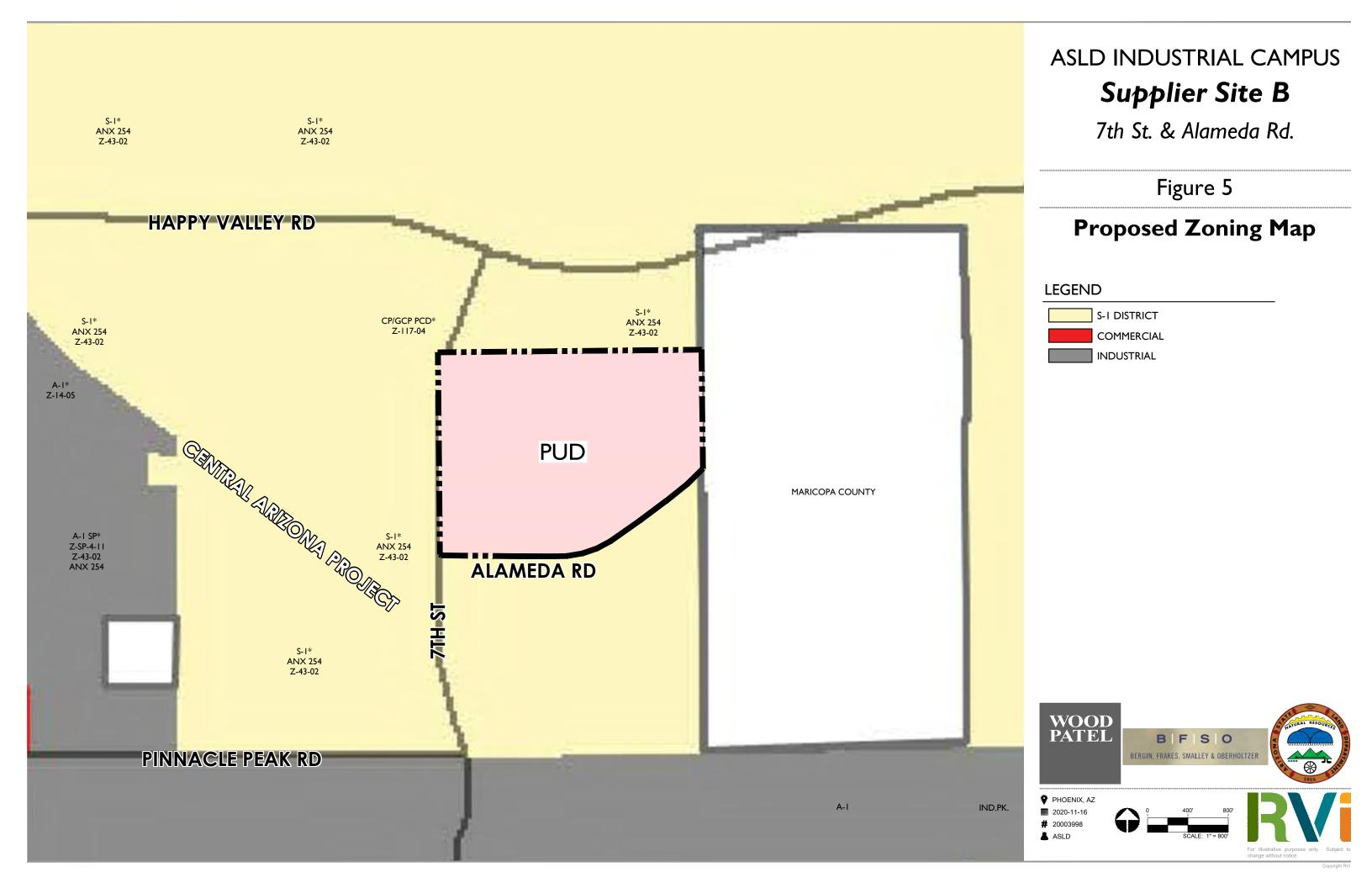
Regional Context Exhibit

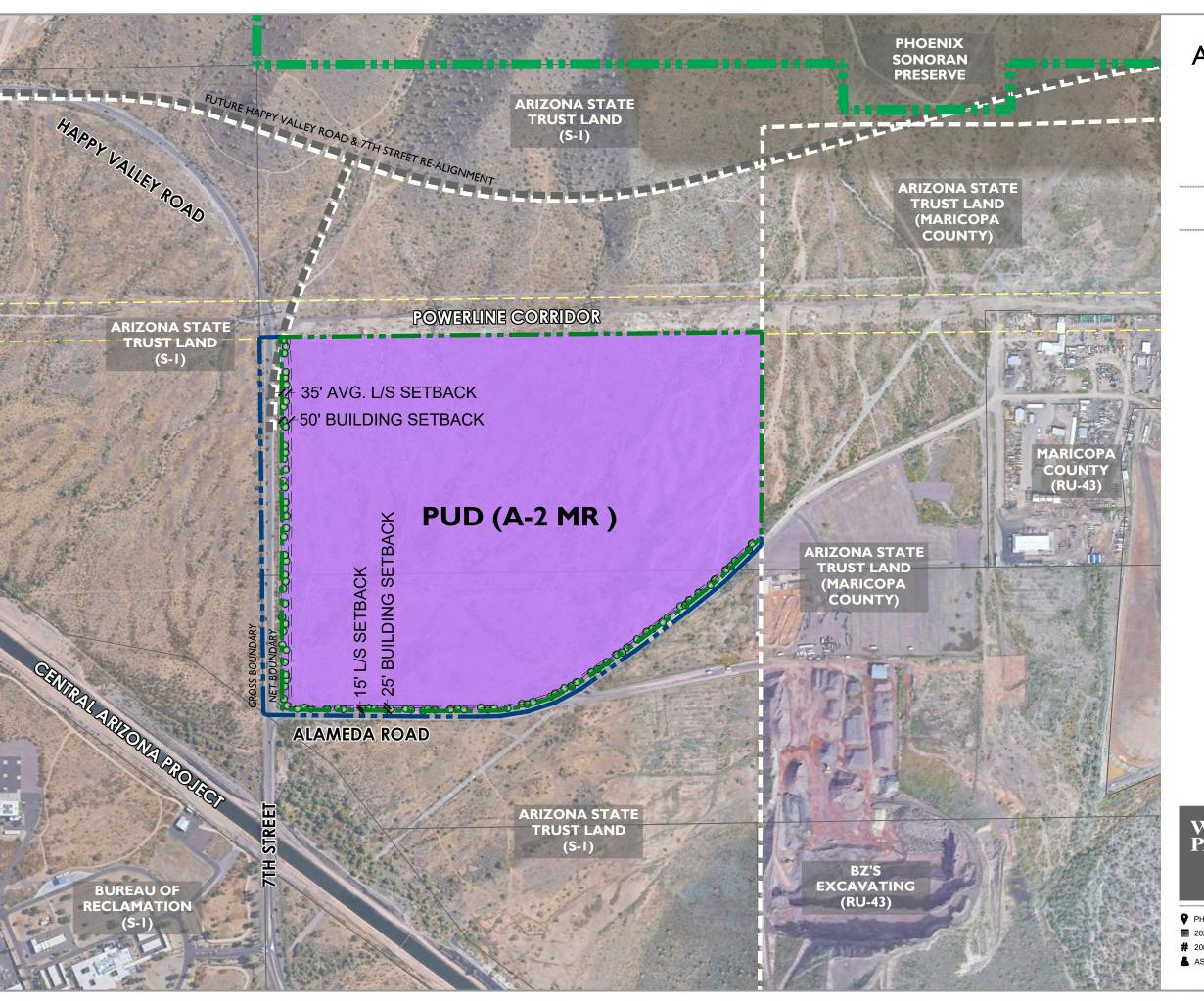













ASLD INDUSTRIAL CAMPUS Supplier Site B

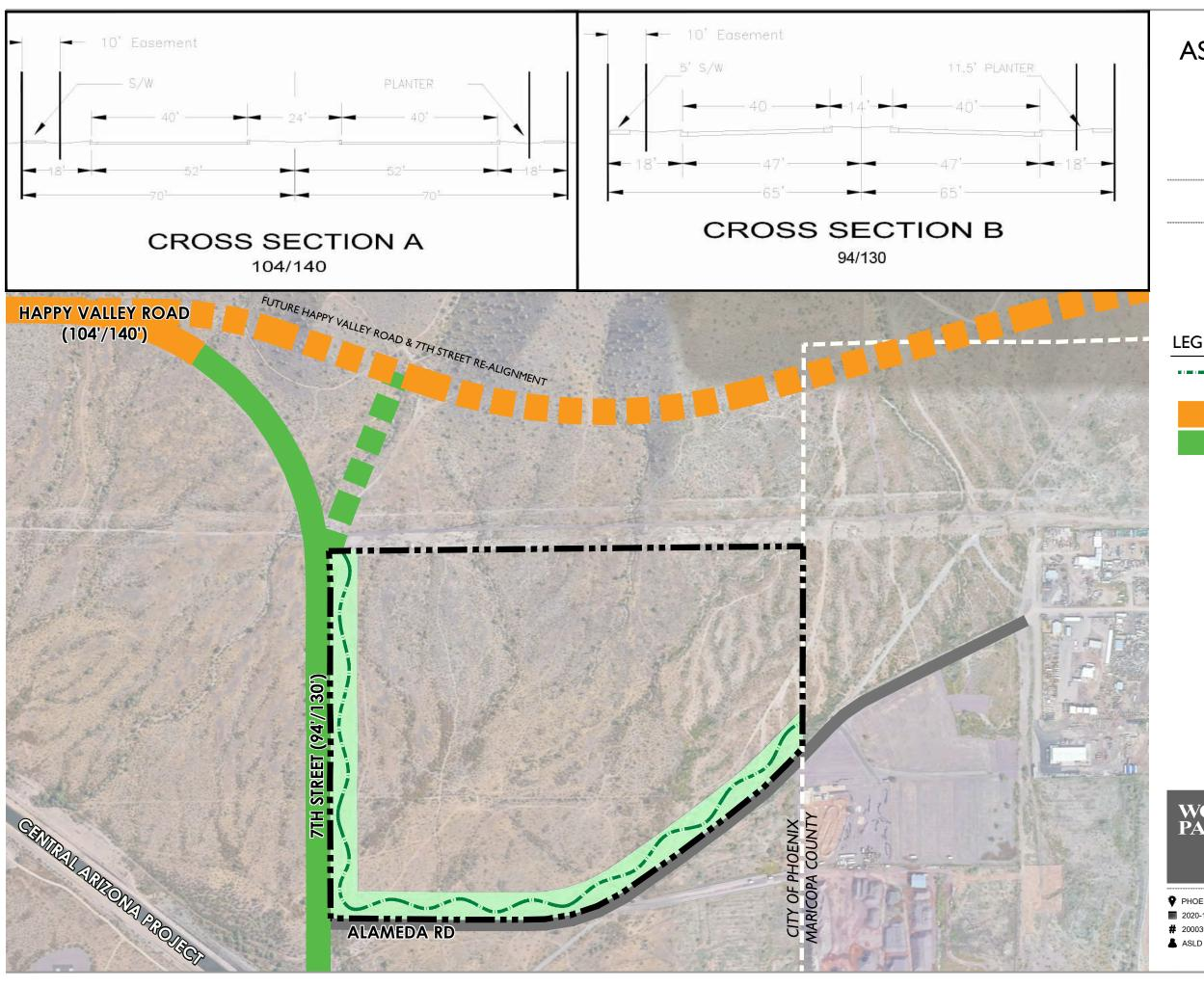
7th St. & Alameda Rd.

Figure 6

Conceptual

Development Plan





ASLD INDUSTRIAL CAMPUS Supplier Site B

7th St. & Alameda Rd.

Figure 7

Conceptual Circulation Plan

LEGEND

6' DETACHED MEANDERING SIDEWALK WITH SHADE TREES ON BOTH SIDES



CITY OF PHOENIX STREET CROSS SECTION A



CITY OF PHOENIX STREET CROSS SECTION B



SOURCE: CITY OF PHOENIX STREET CLASSIFICATION MAP MARCH 19, 2014





PHOENIX, AZ

2020-11-17

20003998





