

*REVISED Staff Report: Z-64-21-8 August 3, 2022

Camelback East Village Planning June 7, 2022

Committee Meeting Date

Planning Commission Hearing Date August 4, 2022

Request From: A-2 (Industrial District) (17.82 acres)

Request To: PUD (Planned Unit Development) (17.82 acres)

Proposed Use Multifamily residential

Location Southwest corner of 48th Street and

Washington Street

Owner Lincoln National Life Insurance Company

Applicant Odyssey Group Holdings, LLC

Representative Nick Wood, Esq., Snell & Wilmer, LLP

Staff Recommendation Approval, subject to stipulations

| General Plan Conformity | | | |
|---------------------------------------|-------------------|--|---|
| General Plan Land Use Map Designation | | Current: Commerce/Business Park and Industrial | |
| | | Proposed (GPA- | CE-2-21-8): Mixed Use |
| Street Map Classification | 48th Street | Collector | 33-foot west half street |
| | Washington Street | Major Arterial with Light Rail | Varies, 50 to 66.5-foot south half street |

CONNECT PEOPLE & PLACES CORE VALUE; TRANSIT ORIENTED DEVELOPMENT; LAND USE PRINCIPLE: Encourage high-density housing and high intensity employment uses to locate adjacent or close to transit stations per adopted transit district plans.

The proposed development will provide multifamily residential uses near an existing light rail station. This will promote alternative transportation for future residents and guests of this development.

August 3, 2022 Page 2 of 11

CONNECT PEOPLE AND PLACES CORE VALUE; COMPLETE STREETS; DESIGN PRINCIPLE: Plan and design communities and neighborhoods to be pedestrian friendly and walkable.

The proposed PUD incorporates numerous streetscape and frontage standards from the Walkable Urban (WU) Code, thus promoting a pedestrian friendly environment along adjacent street frontages.

CONNECT PEOPLE AND PLACES CORE VALUE; BICYCLES; DESIGN PRINCIPLE: Development should include convenient bicycle parking.

The subject site fronts a dedicated bicycle lane on Washington Street, and the proposed PUD narrative requires that secured bicycle parking spaces be provided for residents. The project will support tenants, employees and visitors who use all modes of transportation.

BUILD THE SUSTAINABLE DESERT CITY CORE VALUE; TREES AND SHADE; DESIGN PRINCIPLE: Integrate trees and shade into the design of new development and redevelopment projects throughout Phoenix.

The proposed development provides trees and shade on both street frontages which will reduce the urban heat island effect while also improving thermal comfort to site users and the surrounding neighborhood.

Applicable Plan, Overlays, and Initiatives

44th Street Corridor Specific Plan - See Background Item No. 9.

<u>Transit Oriented Development Strategic Policy Framework</u> – See Background Item No. 10.

Housing Phoenix Plan – See Background Item No. 11.

Tree and Shade Master Plan – See Background Item No. 12.

Complete Streets Guiding Principles – See Background Item No. 13.

Comprehensive Bicycle Master Plan – See Background Item No. 14.

Zero Waste PHX – See Background Item No. 15.

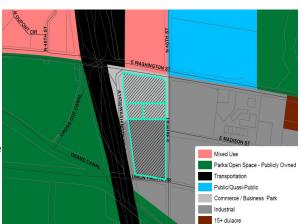
August 3, 2022 Page 3 of 11

| Surrounding Land Uses/Zoning | | | |
|---------------------------------------|---|------------------------|--|
| | Land Use Zoning | | |
| On Site | Vacant | A-2 | |
| North (Across Washington Street) | Office | A-2 (Approved C-2 M-R) | |
| South (across South Pacific Railroad) | Warehousing and distribution | A-2 | |
| East (Across 48th Street) | Various commercial uses and warehousing | A-2 | |
| West | SR-143 freeway A-2 | | |

Background/Issues/Analysis

SUBJECT SITE

- 1. This request is to rezone a 17.82-acre site located on the southwest corner of 48th Street and Washington Street from A-2 (Industrial District) to PUD (Planned Unit Development) to allow multifamily residential and other permitted uses as listed in the Walkable Urban Code Transect T5:5. The site is presently vacant and is located within a quarter mile of the 50th Street / Washington Street light rail station. Furthermore, the site is located adjacent to the SR-143 freeway.
- 2. The General Plan Land Use Map designation for the subject site is Industrial, thus the proposal is not consistent with this General Plan Land Use Map designation. A companion General Plan Amendment request (GPA-CE-2-21-8) proposes a Land Use Map designation of Mixed Use. The Mixed Use designation calls for multifamily residential and commercial land uses. If approved, the proposal would be consistent with the Mixed Use designation.



General Plan Land Use Map Source: City of Phoenix Planning and Development Department

The General Plan Land Use Map designation to the north and northwest, across Washington Street, is Mixed Use. South and east of the site, across the Union Pacific Railroad tracks and across 48th Street, is designated as Industrial. The designation along the SR-143 freeway is Transportation.

August 3, 2022 Page 4 of 11

EXISTING CONDITIONS & SURROUNDING ZONING

3. The site is zoned A-2 (Industrial District) and is currently vacant. Properties to the north and northwest of the site, across Washington Street, are zoned A-2 and PUD (Planned Unit Development). Office and multifamily uses are located on those parcels. Properties to the south, east and west of the site are zoned A-2. Land uses include office, restaurants, warehousing and the SR-143 freeway.

The proposal is consistent with the zoning in the surrounding area and with the scale of existing uses. Further, the proposed development standards in the PUD are consistent with the scale, character, and intensity of surrounding developments.



Zoning Map, Source: City of Phoenix Planning and Development Department

PROPOSAL

4. The proposal was developed utilizing the PUD zoning district. The Planned Unit Development (PUD) is intended to create a built environment that is superior to that produced by conventional zoning districts and design guidelines. Using a collaborative and comprehensive approach, an applicant authors and proposes standards and guidelines that are tailored to the context of a site on a case by case basis. Where the PUD Development Narrative is silent on a requirement, the applicable Zoning Ordinance provisions will be applied.

5. Land Use

The PUD proposes a multifamily residential development. The proposed development narrative lists all permitted uses in the T5:5 (Walkable Urban Code) transect district as permitted on the site.

August 3, 2022 Page 5 of 11

6. **Development Standards**

The PUD proposes development standards designed to accommodate multifamily residential buildings with a maximum building height of 56 with no density limit. However, the proposed building height is of 48 feet and 4 stories, with 515 dwelling units proposed.

The project site has two street frontages along its northern and eastern perimeters. The PUD proposes pedestrian-friendly design with most of the residential buildings facing the adjacent streets and several pedestrian connections are provided to these. All resident and guest parking will be distributed throughout the site.

Below is a summary of the key development standards set forth in the narrative.



Conceptual Site Plan, Source: Todd + Associates

| Development Standards | | | |
|-----------------------------|--------------------|--|--|
| <u>Standard</u> | Proposed | | |
| Density | No maximum | | |
| Building Height | 56 feet | | |
| Perimeter Building Setbacks | | | |
| Washington Street (Primary | Minimum: 20 feet | | |
| Frontage) | Maximum: 30 feet | | |
| 48th Street (Secondary | Minimum: 20 feet | | |
| Frontage) | Maximum: 30 feet | | |
| South | 0 feet | | |
| West | 5 feet | | |
| Interior Lot Lines | 0 feet | | |
| Maximum Lot Coverage | 80 percent maximum | | |
| Parking | | | |

August 3, 2022 Page 6 of 11

| Residents (Reserved and | |
|------------------------------|------------------------------------|
| Unreserved) | 901 spaces |
| Bicycle | Minimum 0.25 spaces per unit for a |
| | maximum of 50 spaces |
| Perimeter Landscape Setbacks | |
| Washington Street (Primary | |
| Frontage) | 20 feet minimum |
| 48th Street (Secondary | |
| Frontage) | 20 feet minimum |
| South | 0 feet |
| West | 5 feet |
| Open Space | 5 percent minimum |

7. Landscape Standards

The PUD sets forth standards to activate two street frontages (48th Street and Washington Street) with pedestrian-oriented design and street-facing residential units. It also sets forth requirements to maximize the landscaping along these street frontages. Minimum 2-inch and 3-inch caliper trees will be required, planted 20 feet on center or in equivalent groupings along street frontages. Additionally, five shrubs per tree will be provided, and live groundcover to provide 75 percent groundcover at maturity. Furthermore, interior property lines not adjacent to public right-of-way shall be landscaped with minimum 1.5-inch caliper trees planted 25 feet on center or in equivalent groupings, in addition to five shrubs per tree and achieve 50 percent groundcover at maturity.

8. **Design Guidelines**

The PUD proposes a development design that prioritizes the pedestrian. Specifically, it sets forth requirements for frontage types that will active the street frontages in addition to providing pedestrian connections between residential buildings, street frontages and open space areas, which will have a various amenities.

AREA PLANS, OVERLAY DISTRICTS, AND INITIATIVES

9. 44th Street Corridor Specific Plan

The site is located within the boundaries of the 44th Street Corridor Specific Plan. Completed in 1991, the 44th Street Corridor Specific Plan established a framework to provide compatibility of new development along 44th Street from McDonald Drive to Sky Harbor International Airport. The Land Use Plan within the Specific Plan designates the subject property for commerce park, which is not consistent with the request. However, the standards proposed in the PUD narrative are compatible with the streetscape, landscaping, and design considerations listed in the plan.

August 3, 2022 Page 7 of 11

10. Transit Oriented Development Strategic Policy Framework

The Transit Oriented Development Strategic Policy Framework, originally adopted in 2013, and later amended in 2016 and 2018, identifies policies and place types that are designed to shape walkable and mixed-use environments and focus redevelopment within a quarter mile of high capacity transit stations. The subject site is located less than quarter mile from the 50th Street / Washington Street light rail station, which is identified as a Minor Urban Center place type. A Minor Urban Center is a place type characterized by medium to low intensity uses, with building heights typically from two to five stories, with incentive heights of up to seven stories. Land uses may include entertainment, retail, mid-rise residences and low-rise office developements. The proposed project, with a focus on pedestian-oriented design, is consistent with the Minor Urban Center place type. Further, the utilization of the Walkable Urban Code for the framework for the PUD is consistent with the policies of the TOD Strategic Policy Framework.

11. Housing Phoenix Plan

In June 2020, the Phoenix City Council approved the Housing Phoenix Plan. This Plan contains policy initiatives for the development and preservation of housing with a vision of creating a stronger and more vibrant Phoenix through increased housing options for residents at all income levels and family sizes. Phoenix's rapid population growth and housing underproduction has led to a need for over 163,000 new housing units. Current shortages of housing supply relative to demand are a primary reason why housing costs are increasing. The proposed development supports the Plan's goal of preserving or creating 50,000 housing units by 2030 by providing an opportunity for multifamily residential development.

12. Tree and Shade Master Plan

The Tree and Shade Master Plan has a goal of treating the urban forest as infrastructure to ensure that trees are an integral part of the city's planning and development process. By investing in trees and the urban forest, the city can reduce its carbon footprint, decrease energy costs, reduce storm water runoff, increase biodiversity, address the urban heat island effect, clean the air, and increase property values. In addition, trees can help to create walkable streets and vibrant pedestrian places. The PUD includes standards for enhanced tree sizes along the street frontages, and a requirement for minimum 75 percent live groundcover will help reduce the urban heat island effect.

13. Complete Streets Guiding Principles

In 2014, the City of Phoenix City Council adopted the Complete Streets Guiding Principles. The principles are intended to promote improvements that provide an accessible, safe, connected transportation system to include all modes, such as bicycles, pedestrians, transit, and vehicles. The development will activate the street frontages, provide pedestrian connections to those frontages and provide enhanced landscaping and shade along the sidewalks.

August 3, 2022 Page 8 of 11

14. Comprehensive Bicycle Master Plan

The City of Phoenix adopted the Comprehensive Bicycle Master Plan in 2014 to guide the development of its bikeway system and supportive infrastructure. The Comprehensive Bicycle Master Plan supports options for both short- and long-term bicycle parking as a means of promoting bicyclist traffic to a variety of destinations. The proposal incorporates requirements for bicycle parking to encourage multimodal transportation.

15. Zero Waste PHX

The City of Phoenix is committed to its waste diversion efforts and has set a goal to become a zero waste city, as part of the city's overall 2050 Environmental Sustainability Goals. One of the ways Phoenix can achieve this is to improve and expand its recycling and other waste diversion programs. Section 716 of the Phoenix Zoning Ordinance establishes standards to encourage the provision of recycling containers for multifamily, commercial and mixed-use developments meeting certain criteria. The PUD narrative states that recycling containers will be provided on site.

COMMUNITY INPUT SUMMARY

16. At the time this staff report was written, staff did not receive any letters or correspondence regarding the project.

INTERDEPARTMENTAL COMMENTS

- 17. The Public Transit Department has requested that the developer provide maximum shade for sidewalks and pedestrian pathways. Furthermore, where pedestrian paths cross drive aisles, that they be constructed of materials that visually contrast with parking and drive aisle surfaces. These are addressed in the development narrative.
- 18. The Street Transportation Department has required that all streets be constructed with all required improvements and comply with current ADA standards. This is addressed in Stipulation No. 2.
- 19. The Floodplain Management division of the Public Works Department indicated that the site is in a Special Flood Hazard Area (SFHA) called Zone A, on panel 2230 M of the Flood Insurance Rate Maps (FIRM) dated September 18, 2020. Stipulation No. 3 addresses floodplain requirements.
- 20. This site is located within **CLOSE PROXIMITY TO** the noise contour area of Phoenix Sky Harbor International Airport (PHX). As such, staff is requesting that the developer provide notice to prospective purchasers or tenants regarding the existence and operational characteristics of this airport, that an aviation easement be granted and recorded for the City of Phoenix for the site, that noise mitigation is addressed through building construction, and that the developer provide a No Hazard determination from the FAA prior to construction permit approval. These

August 3, 2022 Page 9 of 11

requirements are addressed in the development narrative and Stipulation Nos. 4 through 6.

21. The Office of Environmental Programs commented that a construction and demolition landfill was once located on the site and ADJACENT TO the southern portion of the site was previously the location of the Olin Matheson Chemical Corporation and Arizona Agrochemical Corporation. The site was granted closure by the Arizona Department of Environmental Quality (ADEQ) based on a risk assessment of exposure to future construction workers and industrial employees, and that contaminated soil was reportedly removed from the site along with various other material including empty 55-gallon drums, underground storage tanks, and pesticide contaminated liquids. The Office of Environmental Programs commented RECOMMENDS CONSIDERATION that methane sampling should be completed in the area of any proposed buildings on this property, vapor barriers should be installed for any buildings on this property and if the existing wells are in the way of development, they should be abandoned following the proper Arizona Department of Water Resources regulations. The applicant will follow all EVIRONMENTAL requirements by ADEQ during the permitting and construction process.

OTHER

- 22. The site is located in an area identified as being archaeologically sensitive. In further review by the City of Phoenix Archaeology Office, it was determined that the Phase I testing conducted on the subject site by the applicant does not warrant additional archaeological testing. However, in the event archaeological materials are encountered during construction, all ground disturbing activities must cease within a 33-foot radius of the discovery and the City of Phoenix Archaeology Office must be notified immediately and allowed time to properly assess the materials. This is addressed in Stipulation No. 7.
- 23. Staff has not received a completed form for the Waiver of Claims for Diminution in Value of Property under Proposition 207 (A.R.S. 12-1131 et seq.), as required by the rezoning application process. Therefore, a stipulation has been added to require the form be completed and submitted prior to preliminary site plan approval. This is addressed in Stipulation No. 8.
- 24. Development and use of the site is subject to all applicable codes and ordinances. Zoning approval does not negate other ordinance requirements. Other formal actions such as, but not limited to, zoning adjustments and abandonments, may be required.

Findings

1. The proposal will develop a vacant site and provide additional housing options within proximity to a light rail station and employment uses. The proposed

August 3, 2022 Page 10 of 11

- development is also compatible in intensity, scale, and character with the surrounding area.
- 2. The project site is appropriately located along an arterial street and within a quarter mile of a light rail station.
- 3. The proposed PUD sets forth design and development standards that will facilitate pedestrian-oriented design and promote a safer walking environment.

Stipulations

- 1. An updated Development Narrative for the Banyan Residential 48th Street & Washington PUD reflecting the changes approved through this request shall be submitted to the Planning and Development Department within 30 days of City Council approval of this request. The updated Development Narrative shall be consistent with the Development Narrative date stamped May 23, 2022, as modified by the following stipulations:
 - a. Front cover: Revise the date information on the cover page to the following:

City Council Adopted: [Add Adoption Date]

- 2. The developer shall construct all streets within and adjacent to the development with paving, curb, gutter, sidewalk, curb ramps, streetlights, median islands, landscaping and other incidentals, as per plans approved by the Planning and Development Department. All improvements shall comply with all ADA accessibility standards.
- 3. This parcel is in a Special Flood Hazard Area (SFHA) called Zone A, on panel 2230 M of the Flood Insurance Rate Maps (FIRM) dated September 18, 2020. The following requirements shall apply, as approved by the Planning and Development Department:
 - a. The Architect/Engineer is required to show the floodplain boundary limits on the Grading and Drainage plan and ensure that impacts to the proposed facilities have been considered, following the National Flood Insurance Program (NFIP) Regulations (44 CFR Paragraph 60.3). This includes, but not limited to provisions in the latest versions of the Floodplain Ordinance of the Phoenix City Code.
 - b. A copy of the Grading and Drainage Plan shall be submitted to the Floodplain Management section of Public Works Department for review and approval of Floodplain requirements.

August 3, 2022 Page 11 of 11

- c. The developer shall provide a FEMA approved CLOMR-F or CLOMR prior to issuance of a Grading and Drainage permit.
- 4. The property owner shall record documents that disclose the existence, and operational characteristics of Phoenix Sky Harbor Airport to future owners or tenants of the property. The form and content of such documents shall be according to the templates and instructions provided which have been reviewed and approved by the City Attorney.
- 5. The developer shall provide a No Hazard Determination for the proposed development from the FAA pursuant to the FAA's Form-7460 obstruction analysis review process, prior to construction permit approval, as per plans approved by the Planning and Development Department.
- 6. The developer shall grant and record an avigation easement to the City of Phoenix for the site, per the content and form prescribed by the City Attorney prior to final site plan approval.
- 7. In the event archaeological materials are encountered during construction, the developer shall immediately cease all ground-disturbing activities within a 33- foot radius of the discovery, notify the City Archaeologist, and allow time for the Archaeology Office to properly assess the materials.
- 8. Prior to preliminary site plan approval, the landowner shall execute a Proposition 207 waiver of claims form. The waiver shall be recorded with the Maricopa County Recorder's Office and delivered to the City to be included in the rezoning application file for record.

Writer

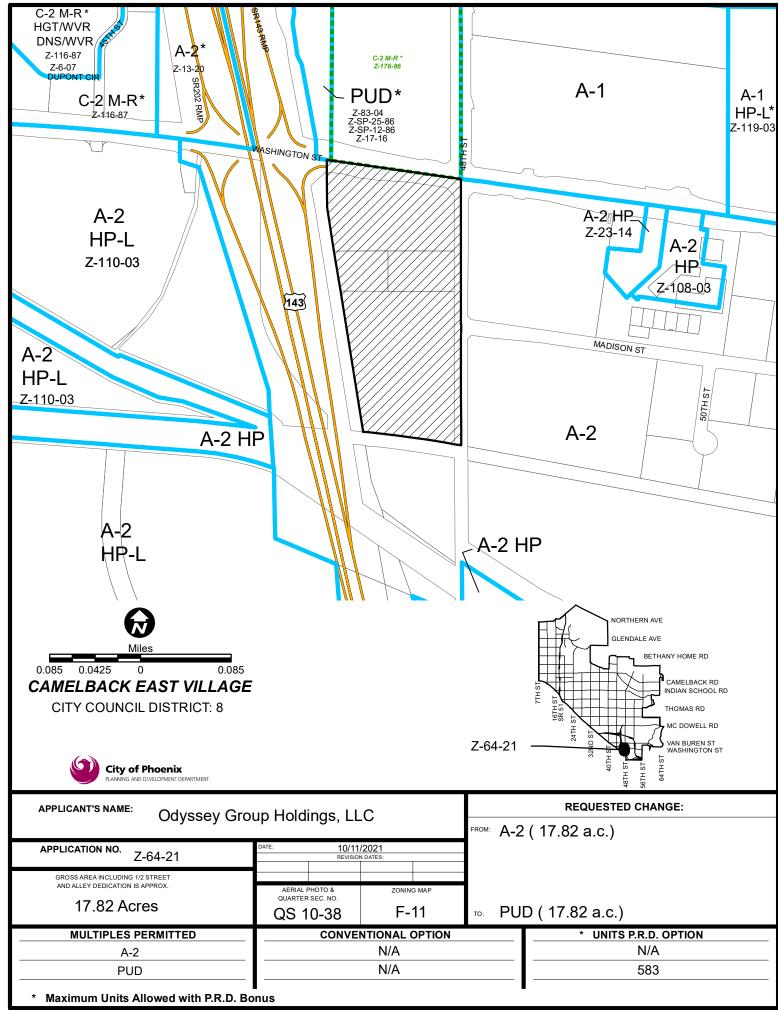
Sarah Stockham August 3, 2022

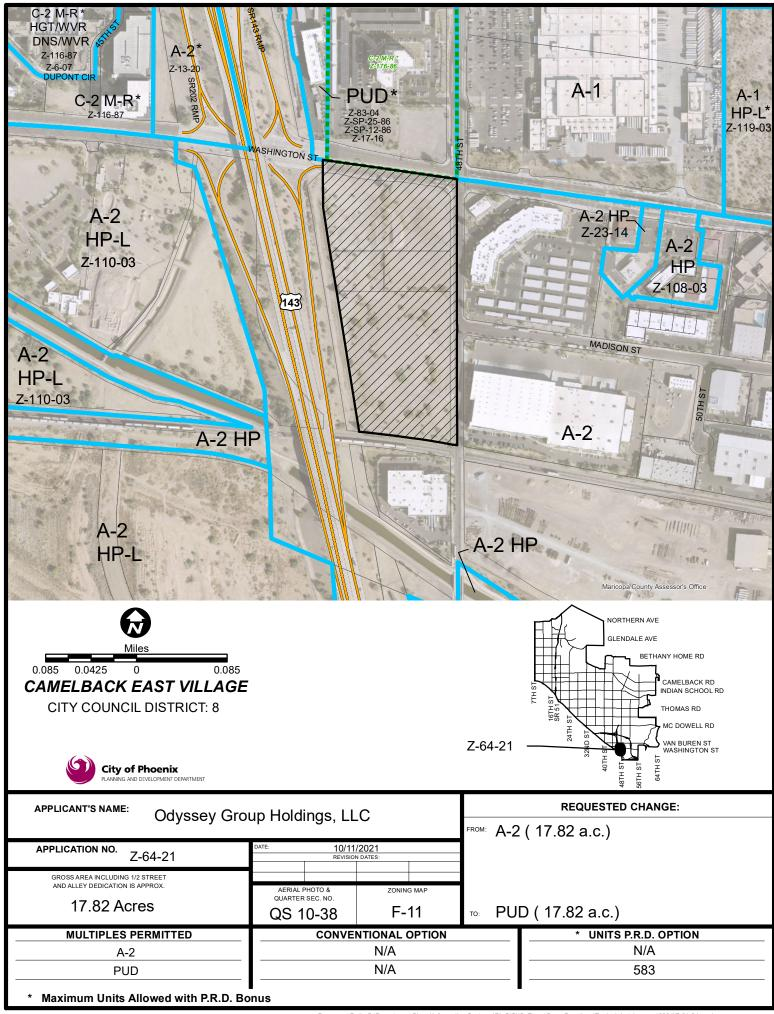
Team Leader

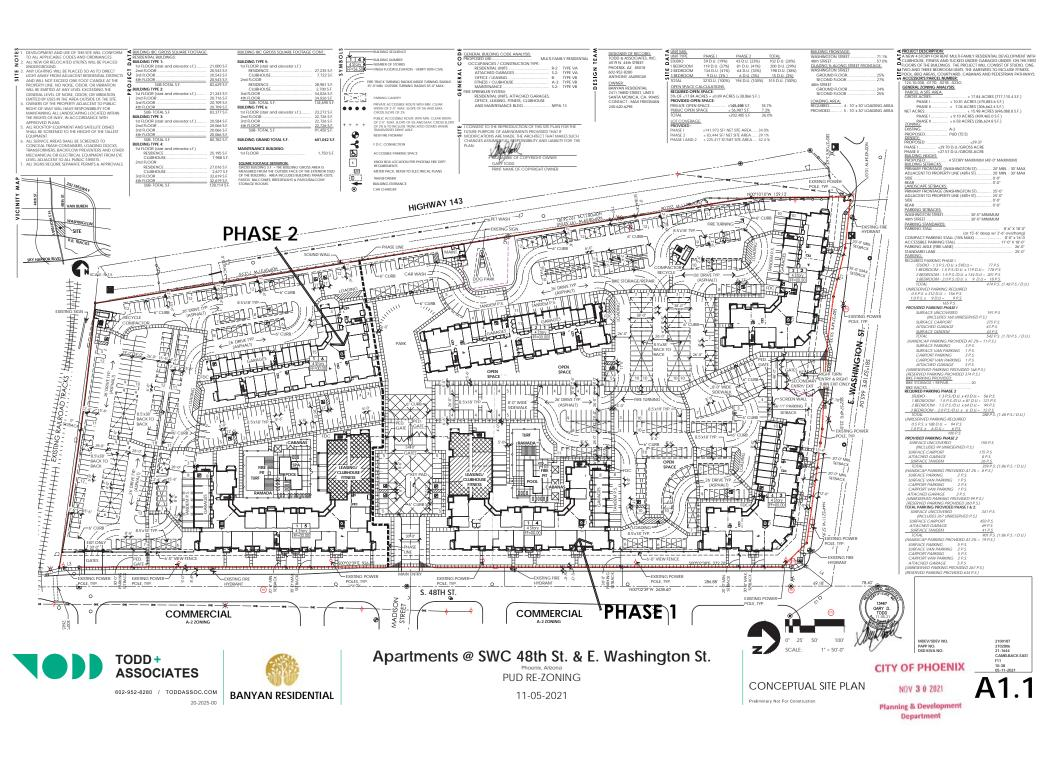
Racelle Escolar

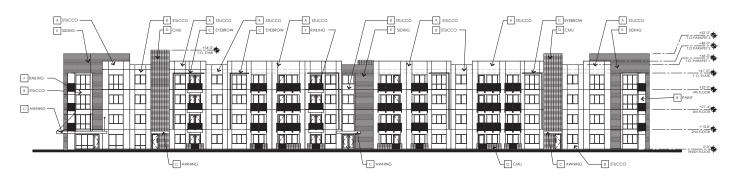
Exhibits

Sketch Map
Aerial Map
Conceptual Site Plan date stamped November 30, 2021
Conceptual Elevations date stamped November 30, 2021 (18 pages)
Banyan Residential PUD development narrative date stamped May 23, 2022

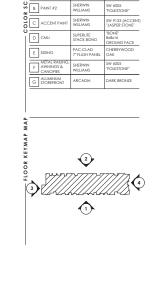


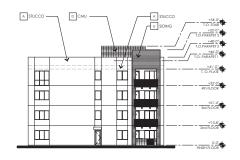


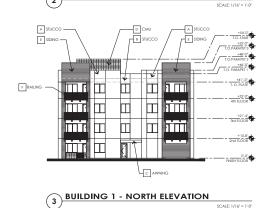
















(4) BUILDING 1 - SOUTH ELEVATION SCALE: 1/16" = 1'-0"

Apartments @ SWC 48th St. & E. Washington St.

PUD SUBMITTAL

06-23-2021 **CITY OF PHOENIX**

BUILDING 1 - EXTERIOR ELEVATIONS

SCALE: 1/16" = 1'-0"

A4.1.1

2100187 2102806 21-1644 CAMELBACK EAST





NOV 3 0 2021

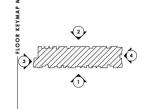














4 BUILDING 1 - SOUTH ELEVATION SCALE: 1/16" = 1'-0"



SCALE: 1/16" = 1'-0"









Apartments @ SWC 48th St. & E. Washington St.

PUD SUBMITTAL

CITY OF PHOENIX

06-23-2021

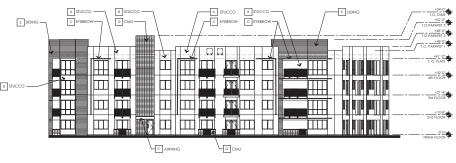
BUILDING 1 - EXTERIOR ELEVATIONS

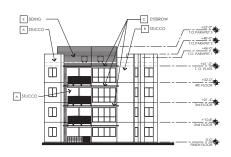
A4.1.1

NOV 3 0 2021




1 BUILDING 2 - NORTH ELEVATION





3 BUILDING 2 - EAST ELEVATION (2) BUILDING 2 - NORTHEAST ELEVATION SCALE: 1/16" = 1'-0"






5 BUILDING 2 - WEST ELEVATION

4 BUILDING 2 - NORTH ELEVATION









Apartments @ SWC 48th St. & E. Washington St.

PUD SUBMITTAL

CITY OF PHOENIX

06-23-2021

BUILDING 2 - EXTERIOR ELEVATIONS

A4.2.1

SW 6005 FOLKSTONE

UPERLITE TACK BONE

ARCADIA

SW 9133 (ACCENT "JASPER STONE"

NOV 3 0 2021







F RAILING -









4 BUILDING 2 - NORTH ELEVATION SCALE: 1/16" = 1'-0"







[] []

Apartments @ SWC 48th St. & E. Washington St.

PUD SUBMITTAL

CITY OF PHOENIX 06-23-2021

SCALE: 1/16" = 1'-0"

BUILDING 2 - EXTERIOR ELEVATIONS

A4.2.1

SW 6005 "FOLKSTONE"

SUPERLITE STACK BOND PAC-CLAD 7" FLUSH PAI

ARCADIA

G ALUMINUM STOREFRONT

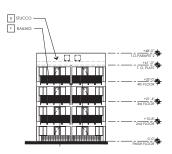
SW 9133 (ACCEN "JASPER STONE"





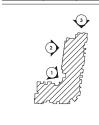
B STUCK

NOV 3 0 2021









| 4th FEG | OF THE OF |
|--|-----------|
| 32 30 AC | OR T |

BUILDING 2 - WEST ELEVATION

SCALE: 1/16" = 1'-0"



BUILDING 2 - SOUTH ELEVATION

SCALE 1/16 = 1.0"









Apartments @ SWC 48th St. & E. Washington St.

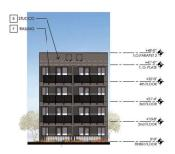
PUD SUBMITTAL

CITY OF PHOENIX

06-23-2021

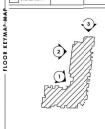
BUILDING 2 - EXTERIOR ELEVATIONS Preliminary Not For Construction A4.2.2

NOV 3 0 2021











BUILDING 2 - WEST ELEVATION

SCALE: 1/16" = 1-VG"



BUILDING 2 - SOUTH ELEVATION

SCALE: 1/16" = 1-0"









Apartments @ SWC 48th St. & E. Washington St.

PUD SUBMITTAL

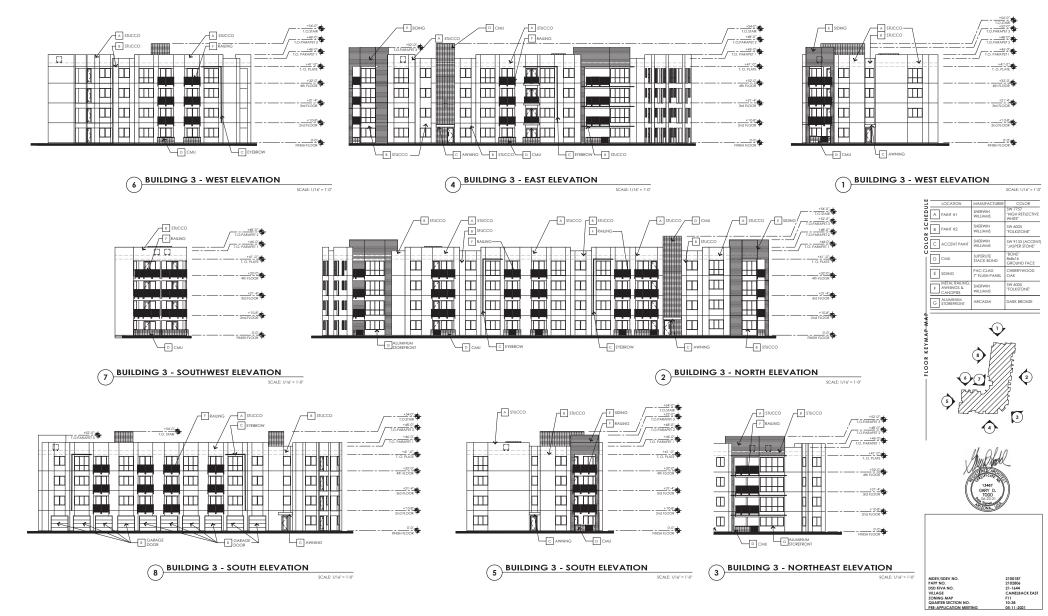
CITY OF PHOENIX

06-23-2021

BUILDING 2 - EXTERIOR ELEVATIONS

A4.2.2

NOV 3 0 2021







20-2025-00

Apartments @ SWC 48th St. & E. Washington St.

Phoenix, Arizona
PUD SUBMITTAL

CITY OF PHOENIX 06-23-2021

PHOLINIA

BUILDING 3 - EXTERIOR ELEVATIONS

A4.3.1

NOV 3 0 2021







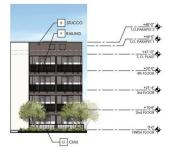
BUILDING 3 - WEST ELEVATION

SCALE: 1/16** 1'-0'

BUILDING 3 - EAST ELEVATION

SCALE: 1/16" = 1'-0"

BUILDING 3 - WEST ELEVATION





B PANT 92 SIFERINA SW 4005
C ACCENT PANT WILLIAMS SW 4005
D CMU SIFERINA WILLIAMS SW 9183 (ACCES)
D CMU SIFERINA SIMPLIFIES SW 9183 (ACCES)
D CMU SIFERINA SW 9184 (ACCES)
D CMU SITERIA SW 9184 (ACCES)
D CMU SIFERINA SW 9184 (ACCES)
D CMU SITERIA SW 9184 (ACCES)
D CMU SITERIA SW 9184 (ACCES)
D CMU SITERIA SW 9184 (ACCES)
D CMU

SCALE: 1/16" = 1'-0"

7 BUILDING 3 - SOUTHWEST ELEVATION

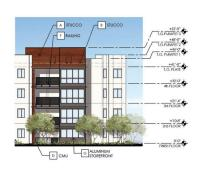
SCALE 1/6"=1

BUILDING 3 - NORTH ELEVATION

SCALE: 1/16" = 1-'0"







8 BUILDING 3 - SOUTH ELEVATION

5 BUILDING 3 - SOUTH ELEVATION

SCALE: 1716* = 1

BUILDING 3 - NORTHEAST ELEVATION

SCALE: 1/16" is

MORY/SDEV NO. 2100187
PAPP NO. 210286
DIS DIVA NO. 21-1444
TOWN AND. 21-1444
COMMENT NO. 10-38
PER-APPLICATION MERRING. 10-38
EST-APPLICATION MERRING.





Apartments @ SWC 48th St. & E. Washington St.

Phoenix, Arizona
PUD SUBMITTAL

CITY OF PHOENIX

06-23-2021

BUILDING 3 - EXTERIOR ELEVATIONS

A4.3.1

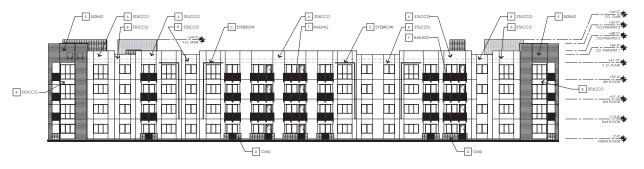
NOV 3 0 2021



1 BUILDING 4 - WEST ELEVATION



2 BUILDING 4 - NORTH ELEVATION



3 BUILDING 4 - EAST ELEVATION

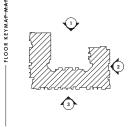
Apartments @ SWC 48th St. & E. Washington St.

PUD SUBMITTAL

06-23-2021

BUILDING 4 - EXTERIOR ELEVATIONS

ARCADIA











NOV 3 0 2021

A4.4.1



BUILDING 4 - WEST ELEVATION

SCALE: 1/16" = 1'-0'



BUILDING 4 - NORTH ELEVATION

SCALE: 1/16'= 1'-0'



3 BUILDING 4 - EAST ELEVATION

Apartments @ SWC 48th St. & E. Washington St.

PUD SUBMITTAL

CITY OF PHOENIX

06-23-2021

BUILDING 4 - EXTERIOR
ELEVATIONS
Preliminary Not For Construction

LOCATION MANUFACTURES COLOS

LOCATION SIRROWS STATES STATES

A PANT 81 WILLIAMS SWETCH STATES

B PANT 82 BERNYN SIRROWS

C ACCENT PANT WILLIAMS SW 903 ACCES

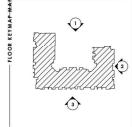
D CMJ SIRROWS STATES

LOCATION SIRROWS SWETCH STATES

F CANOPES SWETCH STATES

C ALUMINUM, ARCADIA DARK BRONZE

C ALUMINUM, ARCADIA DARK BRONZE









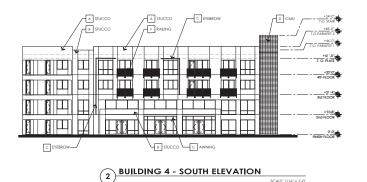


NOV 3 0 2021

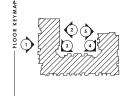
Planning & Development Department A4.4.1







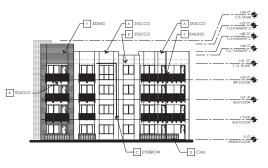




| BUILDING 4 - NORTHEAST ELEVATION | . 111 |
|----------------------------------|-------|

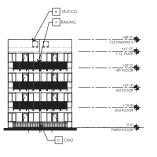
FRAILING

D CMU



5 BUILDING 4 - NORTH ELEVATION

SCALE: 1/16 = 1-0



BUILDING 4 - SOUTHEAST ELEVATION

SCAIP-1/1/6 = 1







Phoenix, Arizona
PUD SUBMITTAL

CITY OF PHOENIX

06-23-2021

BUILDING 4 - EXTERIOR ELEVATIONS

A4.4.2

ASSOCIATES

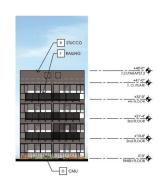
602-952-8280 / TODDASSOC.COM
20,2025-00

TODD+




NOV 3 0 2021

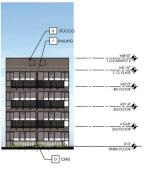


















(3) BUILDING 4 - NORTHEAST ELEVATION

| | A STUCCO A STUC | |
|--|--|--|
|--|--|--|

(5) BUILDING 4 - NORTH ELEVATION

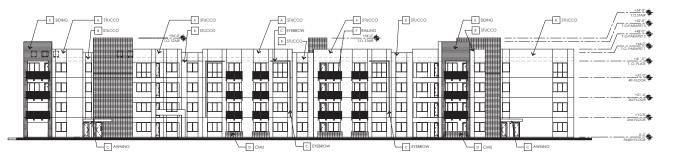
CITY OF PHOENIX

BUILDING 4 - EXTERIOR ELEVATIONS



A4.4.2

NOV 3 0 2021



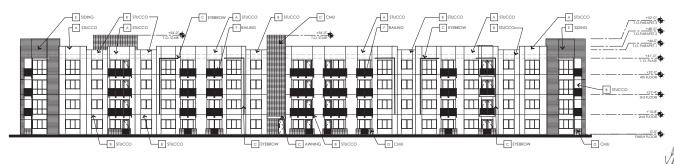
BUILDING 5 - WEST ELEVATION

SCALE 1/16" = 1-0"



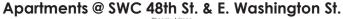
BUILDING 5 - NORTH ELEVATION

SCALE 1/16' = 1/4



BUILDING 5 - EAST ELEVATION

SCALE: 1/16 = 1

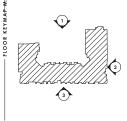


Phoenix, Arizona
PUD SUBMITTAL
06-23-2021

CITY OF PHOENIX

BUILDING 5 - EXTERIOR ELEVATIONS

| Щ — | LOCATION | MANUFACTURER | COLOR |
|-------|---|----------------------------|--------------------------------------|
| _ HED | PAINT #1 | SHERWIN WILLIAMS | SW 7757 "HIGH REFLECTIV WHITE" |
| S SC | PAINT #2 | SHERWIN WILLIAMS | SW 6005 "FOLKSTONE" |
| 010 | ACCENT PAINT | SHERWIN WILLIAMS | SW 9133 (ACCE "JASPER STONE" |
| i 🗈 | СМП | SUPERLITE STACK BOND | "BONE" 8x8x16 GROUND FACE |
| Е | SIDING | PAC-CLAD 7" FLUSH PANEL | CHERRYWOOD OAK |
| F | METAL RAILING, AWNINGS & CANOPIES | SHERWIN WILLIAMS | SW 6005 "FOLKSTONE" |
| G | ALUMINUM STOREFRONT | ARCADIA | DARK BRONZE |
| 1= | | | |





A4.5.1





NOV 3 0 2021







BUILDING 5 - EAST ELEVATION

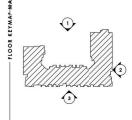
SCALE: 1/16" = 1'-0"




PUD SUBMITTAL

CITY OF PHOENIX

BUILDING 5 - EXTERIOR ELEVATIONS



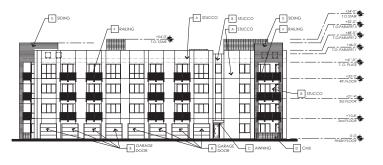


A4.5.1

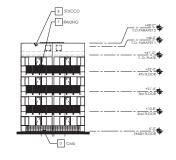


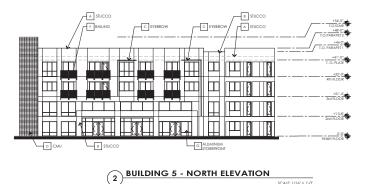


NOV 3 0 2021

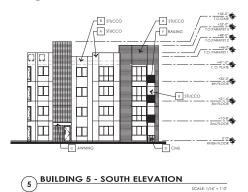


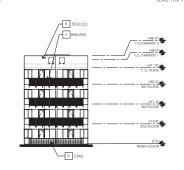
1 BUILDING 5 - SOUTH ELEVATION











4 BUILDING 5 - SOUTH ELEVATION SCALE: 1/16" = 1'-0"







Apartments @ SWC 48th St. & E. Washington St. PUD SUBMITTAL

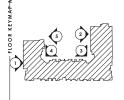
06-23-2021


CITY OF PHOENIX

SCALE: 1/16" = 1'-0"

BUILDING 5 - EXTERIOR ELEVATIONS

| | LOCATION | MANUFACTURER | COLOR |
|----------|----------------------|----------------------------|---------------------------------------|
| R SCHEDU | A PAINT#1 | SHERWIN WILLIAMS | SW 7757 "HIGH REFLECTIVE WHITE" |
| | B PAINT#2 | SHERWIN WILLIAMS | SW 6005 "FOLKSTONE" |
| - | C ACCENT PAINT | SHERWIN WILLIAMS | SW 9133 (ACCENT "JASPER STONE" |
| (| р сми | SUPERLITE STACK BOND | "BONE" 8x8x16 GROUND FACE |
| | E SIDING | PAC-CLAD 7" FLUSH PANEL | CHERRYWOOD OAK |
| | F AWNINGS & CANOPIES | SHERWIN WILLIAMS | SW 6005 "FOLKSTONE" |
| | G STOREFRONT | ARCADIA | DARK BRONZE |
| | | | |



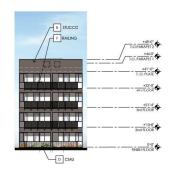


A4.5.2

NOV 3 0 2021

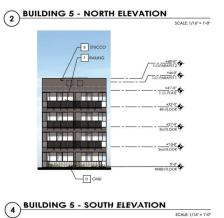




















5 BUILDING 5 - SOUTH ELEVATION

Apartments @ SWC 48th St. & E. Washington St.

PUD SUBMITTAL

06-23-2021

BUILDING 5 - EXTERIOR ELEVATIONS

SCALE: 1/16" = 1'-0"

NOV 3 0 2021

SCALE: 1/16" = 1'-0"

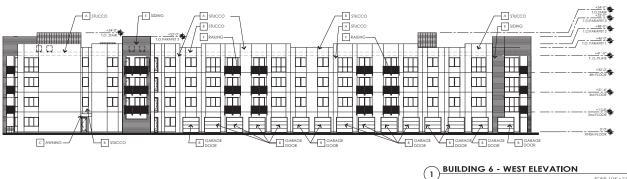
Planning & Development Department

CITY OF PHOENIX

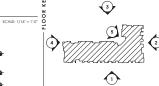
A4.5.2

SW 6005 "FOLKSTONE" SW 9133 (ACCENT "JASPER STONE"

ARCADIA



| | LOCATION | MANUFACTURER | COLOR |
|-----|---|----------------------------|---------------------------------------|
| HED | A PAINT#1 | SHERWIN WILLIAMS | SW 7757 "HIGH REFLECTIVE WHITE" |
| 0 | B PAINT #2 | SHERWIN WILLIAMS | SW 6005 "FOLKSTONE" |
| - | C ACCENT PAINT | SHERWIN WILLIAMS | SW 9133 (ACCENT) "JASPER STONE" |
| | D CMU | SUPERLITE STACK BOND | "BONE" 8x8x16 GROUND FACE |
| | E SIDING | PAC-CLAD 7" FLUSH PANEL | CHERRYWOOD OAK |
| | F METAL RAILING, AWNINGS & CANOPIES | SHERWIN WILLIAMS | SW 6005 "FOLKSTONE" |
| | G STOREFRONT | ARCADIA | DARK BRONZE |





BUILDING 6 - SOUTH ELEVATION

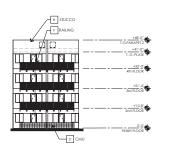
E SONG

A STUCCO
E PERROW

TO MARKET

TO MAR

2 BUILDING 6 - NORTH ELEVATION









5 BUILDING 6 - NORTHEAST ELEVATION





Apartments @ SWC 48th St. & E. Washington St.

Phoenix, Arizona
PUD SUBMITTAL
06-23-2021


CITY OF PHOENIX

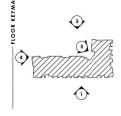
06-23-2021 IX BUILDING 6 - EXTERIOR
ELEVATIONS
Preliminary Not For Construction

A4.6.1

NOV 3 0 2021







1 BUILDING 6 - WEST ELEVATION



4 BUILDING 6 - SOUTH ELEVATION

FRAILING 1. O. PLATE Ш

> 2 BUILDING 6 - NORTH ELEVATION SCALE: 1/16" = 1'-0"

SCALE: 1/16" = 1'-0"

FRAILING D CMU





MDEV/SDEV NO.
PAPP NO.
DSD KIVA NO.
VILLAGE
ZONING MAP
QUARTER SECTION NO.
PRE-APPLICATION MEE

Apartments @ SWC 48th St. & E. Washington St.

SCALE: 1/16" = 1'-0"

PUD SUBMITTAL

06-23-2021

BUILDING 6 - EXTERIOR ELEVATIONS

3 BUILDING 6 - EAST ELEVATION

A4.6.1

TODD + **ASSOCIATES** 602-952-8280 / TCDDASSOC.COM 20-2025-00

(5) BUILDING 6 - NORTHEAST ELEVATION



NOV 3 0 2021

CITY OF PHOENIX