

North Gateway Village Planning February 10, 2022

Committee Meeting Date:

Planning Commission Hearing Date: March 3, 2022

Request From: <u>C-2 M-R NBCOD</u> (0.60 acres), <u>CP/GCP M-R</u>

PCD NBCOD (0.48 acres), CP/GCP M-R

NBCOD (0.18 acres)

Request To: <u>C-2 NBCOD</u> (1.26 acres)

Proposed Use: Automotive service facility

Location: Approximately 460 feet south of the southwest

corner of North Valley Parkway and Dove

Valley Road

Owner: Quick Quack Car Wash Holdings, LLC

Applicant Neil Feaser, RKAA Architects Inc.

Representative Greg Clark, KCAS II, LLC

Staff Recommendation: Approval, subject to stipulations

General Plan Conformity				
General Plan Land Use Map Designation		Primary Village Core, Mixed Use (Commercial/Commerce/Business Park)		
Street Map Classification	North Valley Parkway	Major arterial	70-foot west half street	
	Unnamed Street (South)	Not classified	30-foot north half street	

Page 2 of 14

CONNECT PEOPLE AND PLACES CORE VALUE; OPPORTUNITY SITES; LAND USE PRINCIPLE: Support reasonable levels of increased intensity, respectful of local conditions and surrounding neighborhoods.

The development proposes to maintain commercial zoning within a designated Village Core, with direct access to an arterial street. The proposed commercial development is consistent with the scale of other developments in the surrounding area and will maintain the character by removing the Mid-Rise Overlay designation on the site.

CELEBRATE OUR DIVERSE COMMUNITIES AND NEIGHBORHOODS CORE VALUE; CERTAINTY AND CHARACTER; DESIGN PRINCIPLE: Create new development or redevelopment that is sensitive to the scale and character of the surrounding neighborhoods and incorporates adequate development standards to prevent negative impact(s) on the residential properties.

Rezoning to C-2 (Intermediate Commercial) will maintain a commercial designation on the site, while allowing for increased commercial intensity that is sensitive to the scale of surrounding neighborhoods. Development standards, including the maximum building height, are appropriate at this location given that Village Core designation and similar development along Dove Valley Road.

BUILD THE SUSTAINABLE DESERT CITY CORE VALUE; TREE AND SHADE; DESIGN PRINCIPLE: Integrate trees and shade into the design of new development and redevelopment projects throughout Phoenix.

The development, as stipulated will add shade trees and landscaping along adjacent streets and incorporate shade within the site, including along street frontages. This will help reduce the heat island effect and increase thermal comfort for pedestrians to encourage walking and bicycling.

Applicable Plans, Overlays, and Initiatives

North Gateway Village Core Plan: See Background Item No. 6.

North Black Canyon Corridor Plan: See Background Item No. 7.

North Black Canyon Overlay District: See Background Item No. 8.

Tree and Shade Master Plan: See Background Item No. 12.

Complete Streets Guiding Principles: See Background Item No. 13.

Comprehensive Bicycle Master Plan: See Background Item No. 14.

Staff Report: Z-75-21-2 February 9, 2022 Page 3 of 14

Zero Waste PHX: See Background Item No. 15.

Surrounding Land Uses/Zoning				
	Land Use	Zoning		
On Site	Vacant	C-2 M-R NBCOD, CP/GCP M-R PCD NBCOD, CP/GCP M-R NBCOD		
North	Vacant	C-2 M-R NBCOD		
West	Vacant	C-2 MR NBCOD and CP/GCP M-R NBCOD		
East (across North Valley Parkway)	Multifamily residential	R-3A PCD NBCOD		
South	Vacant	CP/GCP M-R PCD NBCOD, CP/GCP M-R NBCOD		

C-2 (Intermediate Commercial) NBCOD – Village Core				
<u>Standards</u>	C-2 Requirements	Provisions on the Proposed Site Plan		
Gross Acreage	-	1.26 acres		
Maximum Lot Coverage	50%	16% (Met)		
Maximum Building Height	4 stories and 56 feet	1 story and 28 feet (Met)		
MINIMUM BUILDING SETBACKS				
Front yard (East – Adjacent to North Valley Parkway)	25 feet (May be reduced to 12 feet if parking is not located in the front yard and other provisions)	36 feet (Met)		
Side yard (North, and West – Adjacent to C-2 zoning)	0 feet	North: Not specified West: 20 feet (Met)		

Staff Report: Z-75-21-2 February 9, 2022 Page 4 of 14

<u>Standards</u>	C-2 Requirements	Provisions on the Proposed Site Plan		
Side yard (South – Adjacent to street)	10 feet	25 feet (Met)		
	MINIMUM LANDSCAPE SETB	ACKS		
Front yard (East – Adjacent to North Valley Parkway)	8 feet times the lot frontage between the property line abutting public right-of-way and the principal building or structure with a minimum 5-foot landscape strip between the property line and parking area	25 feet (Met)		
Side yard (North, and West – Adjacent to C-2 zoning)	0 feet	North: Not specified West: 0 feet (Met)		
Side yard (South – Adjacent to street)	0 feet	25 feet (Met)		
MINIMUM PARKING REQUIREMENTS				
Parking	16 spaces (2 spaces per service bay)	27 (Met)		

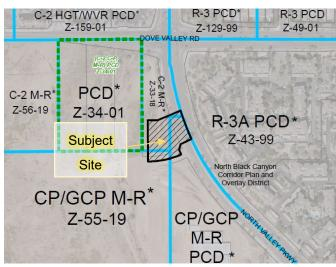
^{*}Variance or Site Plan modification needed.

Staff Report: Z-75-21-2 February 9, 2022 Page 5 of 14

Background/Issues/Analysis

REQUEST

This is a request to rezone a 1.26-gross acre site located approximately 460 feet south of the southwest corner of North Valley Parkway and Dove Valley Road from C-2 M-R NBCOD (Intermediate Commercial, Mid-Rise, North Black Canyon Overlay District), CP/GCP M-R PCD NBCOD (Commerce Park/General Commerce Park, Mid-Rise, Planned Community District, North Black Canyon Overlay District), and CP/GCP M-R NBCOD (Commerce Park/ General Commerce Park, Mid-Rise, North Black Canyon Overlay District) to C-2 NBCOD (Intermediate Commercial, North Black Canyon Overlay District) to allow an automotive service facility.



Zoning Map, Source: City of Phoenix Planning and Development Department

PRIOR ZONING AND MID-RISE OVERLAY

- 2. The site has three rezoning designations from prior rezoning cases. Rezoning Case No. Z-43-99, the Sonoran Foothills Planned Community District (PCD), established the CP/GCP M-R PCD NBCOD zoning on the southeast portion of the site. Rezoning Case No. Z-33-18 established the C-2 M-R NBCOD zoning on the north portion of the site. Rezoning Case No. Z-55-19 established the CP/GCP M-R NBCOD zoning on the southwest portion of the site.
- 3. The prior rezoning cases, Z-43-99, Z-33-18, and Z-55-19, all included the Mid-Rise (M-R) Overlay. The M-R designation was intended to promote high intensity development within the North Gateway Village Core. As recommended by staff, removal of the Mid-Rise Overlay is consistent with stipulated heights in the area and heights included with the proposal.

Page 6 of 14

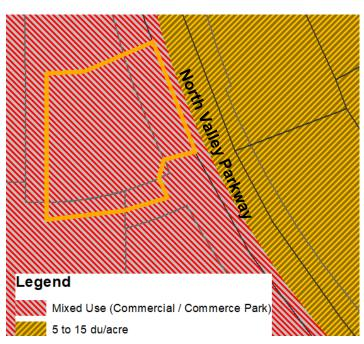
GENERAL PLAN LAND USE MAP DESIGNATION

4. The General Plan Land Use Map designation for the subject site is Mixed Use (Commercial/Commerce/Business Park). The area to the north, south, and west of the site is designated as Mixed Use (Commercial/Commerce/Business Park).

The area to the east, across North Valley Parkway is designated as Residential 5 to 15 dwelling units per acre.

The requested C-2 NBCOD zoning is consistent with the Mixed Use General Plan Land Use Map designation and compatible with existing and future land uses envisioned in the area.

The subject site is also within the North Gateway Village Core and further discussed in Background Item No. 6.



General Plan Land Use Map, Source: City of Phoenix Planning and Development Department

SURROUNDING USES AND ZONING

5. North of the site is vacant and zoned C-2 M-R NBCOD. The property is currently going through the development review process and planned to develop as a carwash. West of the site is vacant and zoned C-2 M-R NBCOD and PCD NBCOD (Approved C-2 or CP M-R PCD NBCOD). South of the site is vacant and zoned CP/GCP M-R PCD NBCOD, CP/GCP M-R NBCOD. East of the site, across North Valley Parkway, is a multifamily residential development zoned R-3A PCD NBCOD.

Staff Report: Z-75-21-2

February 9, 2022 Page 7 of 14

NORTH GATEWAY VILLAGE CORE

6. The subject site is within the North Gateway Village Core. Phoenix City Council adopted the North Gateway Village Core Plan in 2008 to provide guidance in creating a high density, urban environment with Skunk Creek Wash and Bronco Butte as major natural amenities.

This request aligns with the plan's principles of providing a mixture of uses, including commercial, in the Village Core. The North Gateway Village Core Plan envisioned the site as Commercial Center/Commerce Park, which accommodates the primary employment activity for the North Gateway Village Core – including commercial services, retail, entertainment, recreational, and mixed



North Gateway Core Map; Source: City of Phoenix Planning and Development North Gateway Village Core Plan

residential uses. The rezoning request proposes an automotive service facility in close proximity to future and existing commercial and employment opportunities.

NORTH BLACK CANYON CORRIDOR PLAN

- 7. The subject site is within the North Black Canyon Corridor Plan. The Phoenix City Council adopted the Corridor Plan in 1999 to guide growth and development within the planned area. The proposal is consistent with the intent of the following goals from the plan:
 - Goal 1: Promote the North Black Canyon Corridor as a regional employment center.

The proposed development is within a commercial node at the northwest and southwest corners of North Valley Parkway and Dove Valley Road. The area, which includes proposed and existing commercial uses, will act as a destination where residents can seek services.

Staff Report: Z-75-21-2 February 9, 2022 Page 8 of 14

> Goal 2: Achieve a balance between employment and housing. The proposed development enhances a mixture of uses within the area by locating a commercial service within close proximity to existing and future residential opportunities. The site is also located within the North Gateway Village Core, which is envisioned as a high-density, mixed use urban environment.

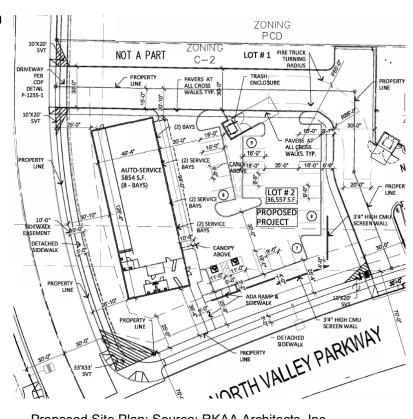
NORTH BLACK CANYON OVERLAY DISTRICT

The subject site is within the North Black Canyon Overlay District (NBCOD). The City Council adopted the NBCOD in 2001 in order to implement the designs and concepts of the North Black Canyon Corridor Plan. The NBCOD ensures development is compatible with the desert environment by providing comprehensive design guidelines. The development will be consistent with the NBCOD guidelines by developing buildings with a desert color palette, as depicted in the building elevations submitted by the applicant. Building design is further discussed in Background Item No. 10.

PROPOSAL

9. The conceptual site plan proposes one building on the site for an automotive service facility with eight service bays along the north façade. The conceptual site plan also depicts vehicular access from North Valley Parkway and the unnamed street to the south of the site. Additionally, landscape setbacks will be provided along public street frontages to help provide screening and shade.


> Staff is recommending Stipulation No. 1, regarding general conformance to the site plan to ensure the site is developed as proposed.



Proposed Site Plan; Source: RKAA Architects, Inc.


Page 9 of 14

10. The conceptual building elevations depict a single building with multiple colors and building materials, including masonry block, stucco, painted steel, and aluminum. The north and east elevations depict architectural interest with textural changes, glazing, variations in roof height, and overhangs. The conceptual building elevations depict a maximum height of one story and 24 feet to the top of the parapet.





Conceptual Building Elevations, North and East Elevations; Source: RKAA Architects, Inc.





Conceptual Building Elevations, South and West Elevations; Source: RKAA Architects, Inc.

Staff is not recommending general conformance to the conceptual building elevations provided by the applicant because the south and west elevations do not include the same level of finish as the north and east elevations. Staff recommends Stipulation No. 2, to ensure each side of the building contains a minimum of three building materials and contain building enhancements such as detailing or textural changes. Staff is also recommending Stipulation No. 3, to ensure colors and materials are in compliance with the NBCOD to promote consistency with other developments in the Village Core.

Staff Report: Z-75-21-2

February 9, 2022 Page 10 of 14

11. The conceptual landscape plan depicts various pedestrian connections throughout the development, including detached sidewalks along North Valley Parkway and the south side of the site. There are also sidewalks to the entrance of the building and adjacent to the site's driveways along the south and north. Stipulation No. 4 requires pedestrian pathways be connected using the most direct route for pedestrians. Stipulation No. 5 requires that alternative paving material be utilized where pedestrian paths



Proposed Landscape Plan; Source: RKAA Architects, Inc.

and vehicular drives intersect to promote pedestrian safety. Stipulation No. 6 requires walkways, including public sidewalks, be shaded a minimum of 75 percent to promote thermal comfort and walkability.

CITYWIDE STUDIES AND POLICIES

12. Tree and Shade Master Plan

The Tree and Shade Master Plan has a goal of treating the urban forest as infrastructure to ensure trees are an integral part of the City's planning and development process. Sidewalks on street frontages should be detached from the curbs to allow trees to be planted on both sides of the sidewalk to provide thermal comfort for pedestrians and to reduce the urban heat island effect. To contribute to future improvements of this site and the urban forest infrastructure, staff is recommending that a minimum of 75 percent of the pedestrian circulation be shaded by structures or landscaping, which is addressed in Stipulation No. 6.

13. Complete Streets Guiding Principles

In 2014, the City of Phoenix City Council adopted the Complete Streets Guiding Principles. The principles are intended to promote improvements that provide an accessible, safe, connected transportation system to include all modes, such as bicycles, pedestrians, transit, and vehicles. Staff recommends Stipulation No. 7 to require bicycle parking to promote various methods of transportation.

Page 11 of 14

14. Comprehensive Bicycle Master Plan

The City of Phoenix adopted the Comprehensive Bicycle Master Plan in 2014 to guide the development of its Bikeway System and supportive infrastructure. Bicycle lanes have been designated within Dove Valley Road and North Valley Parkway, offering connectivity within the area. Staff recommends bicycle parking be provided for both employees and guests. Bicycle parking is addressed in Stipulation No. 7.

15. Zero Waste PHX

The City of Phoenix is committed to its waste diversion efforts and has set a goal to become a zero waste city, as part of the City's overall 2050 Environmental Sustainability Goals. One of the ways Phoenix can achieve this is to improve and expand its recycling and other waste diversion programs. Section 716 of the Phoenix Zoning Ordinance establishes standards to encourage the provision of recycling containers for multifamily, commercial, and mixed use developments meeting certain criteria. The application documents submitted by the applicant did not address recycling facilities for this project.

COMMUNITY INPUT SUMMARY

16. At the time the staff report was written, staff had not received any community correspondence regarding this request.

INTERDEPARTMENTAL COMMENTS

- 17. The Street Transportation Department provided the following comments:
 - The developer shall provide a minimum 75 percent shading of sidewalks. This is addressed in Stipulation No. 6.
 - The developer shall provide bicycle infrastructure for employees. This is addressed in Stipulation No. 7.
 - North Valley Parkway is an A-Section classified roadway on the Street Classification Map and requires detached sidewalks. The right-of-way dedication of 70 feet already exists, and the roadway has been constructed, including the detached sidewalk and landscaped median island. Any median openings along North Valley Parkway are prohibited unless otherwise approved by the Street Transportation Department. This is addressed in Stipulation No. 8.
 - The developer shall provide the appropriate dedication and construction of adjacent right-of-way. This is addressed in Stipulation Nos. 9 and 10.
- 18. The Fire Department indicated that the site, buildings, and water supply will comply with the Phoenix Fire Code.

Staff Report: Z-75-21-2

February 9, 2022 Page 12 of 14

19. The Floodplain Management Division of the Public Works Department and the Public Transit Department had no comments regarding the request.

OTHER

- 20. The site is located in a larger area identified as being archaeologically sensitive. If further review by the City of Phoenix Archaeology Office determines the site and immediate area to be archaeologically sensitive, and if no previous archaeological projects have been conducted within this project area, it is recommended that archaeological Phase I data testing of this area be conducted. Phase II archaeological data recovery excavations may be necessary based upon the results of the testing. A qualified archaeologist must make this determination in consultation with the City of Phoenix Archaeologist. In the event archaeological materials are encountered during construction, all ground disturbing activities must cease within a 33-foot radius of the discovery and the City of Phoenix Archaeology Office must be notified immediately and allowed time to properly assess the materials. This is addressed in Stipulation Nos. 11, 12, and 13.
- 21. Development and use of the site are subject to all applicable codes and ordinances. Zoning approval does not negate other ordinance requirements. Other formal action such as, but not limited to, zoning adjustments and abandonments, may be required.

Findings

- 1. The development is consistent with the General Plan Land Use Map designation of Mixed Use (Commercial/Commerce/Business Park).
- 2. The C-2 NBCOD zoning district will allow development that is consistent in character with the vision of the North Gateway Village Core Plan and the North Black Canyon Corridor Plan and Overlay District.
- 3. The proposed development furthers the goals of the Tree and Shade Master Plan by providing 75 percent shading for pedestrian pathways.

Stipulations

- 1. The development shall be in general conformance with the site plan date stamped November 22, 2021, as modified by the following stipulations and approved by the Planning and Development Department.
- 2. All elevations of the building shall contain a minimum of three building materials as well as architectural embellishments and detailing such as textural changes,

Staff Report: Z-75-21-2 February 9, 2022 Page 13 of 14

pilasters, offsets, recesses, variation in window size and location, and/or overhang canopies, as approved by the Planning and Development Department.

- 3. All buildings, wall colors, and materials shall be in compliance with the North Black Canyon Overlay District with specific regard to colors being muted and blending, rather than contrasting strongly, with the surrounding desert environment, as approved by the Planning and Development Department.
- 4. Clearly defined, accessible pedestrian pathways shall be provided to connect building entrances and public sidewalks using the most direct route for pedestrians, as approved by the Planning and Development Department.
- 5. Where pedestrian pathways cross drive aisles, the pathway shall be constructed of decorative pavers, stamped or colored concrete, or another material, other than those used to pave parking surfaces and drive aisles, as approved by the Planning and Development Department.
- 6. A minimum of 75 percent of pedestrian pathways and sidewalks shall be shaded by a structure, landscaping at maturity, or a combination of the two, as approved by the Planning and Development Department.
- 7. A minimum of two inverted U-bicycle spaces for guests or employees shall be provided on site and installed per the requirements of Section 1307.H of the Zoning Ordinance, as approved by the Planning and Development Department.
- 8. Median openings along North Valley Parkway are prohibited unless otherwise approved by the Street Transportation Department.
- 9. The developer shall provide conduit and junction boxes at the northwest corner of the southern (east/west) collector street and North Valley Parkway for future traffic signal equipment, as approved by the Street Transportation Department.
- 10. The developer shall construct all streets within and adjacent to the development with paving, curb, gutter, sidewalk, curb ramps, streetlights, median islands, landscaping and other incidentals, as per plans approved by the Planning and Development Department. All improvements shall comply with all ADA accessibility standards.
- 11. If determined necessary by the Phoenix Archaeology Office, the applicant shall conduct Phase I data testing and submit an archaeology survey report of the development area for review and approval by the City Archaeologist prior to clearing and grubbing, landscape salvage, and/or grading approval.

Page 14 of 14

12. If Phase I data testing is required, and if, upon review of the results from the Phase I data testing, the City Archaeologist, in consultation with a qualified archaeologist, determine such data recovery excavations are necessary, the applicant shall conduct Phase II archaeological data recovery excavations.

13. In the event archaeological materials are encountered during construction, the developer shall immediately cease all ground-disturbing activities within a 33-foot radius of the discovery, notify the City Archaeologist, and allow time for the Archaeology Office to properly assess the materials.

Writer

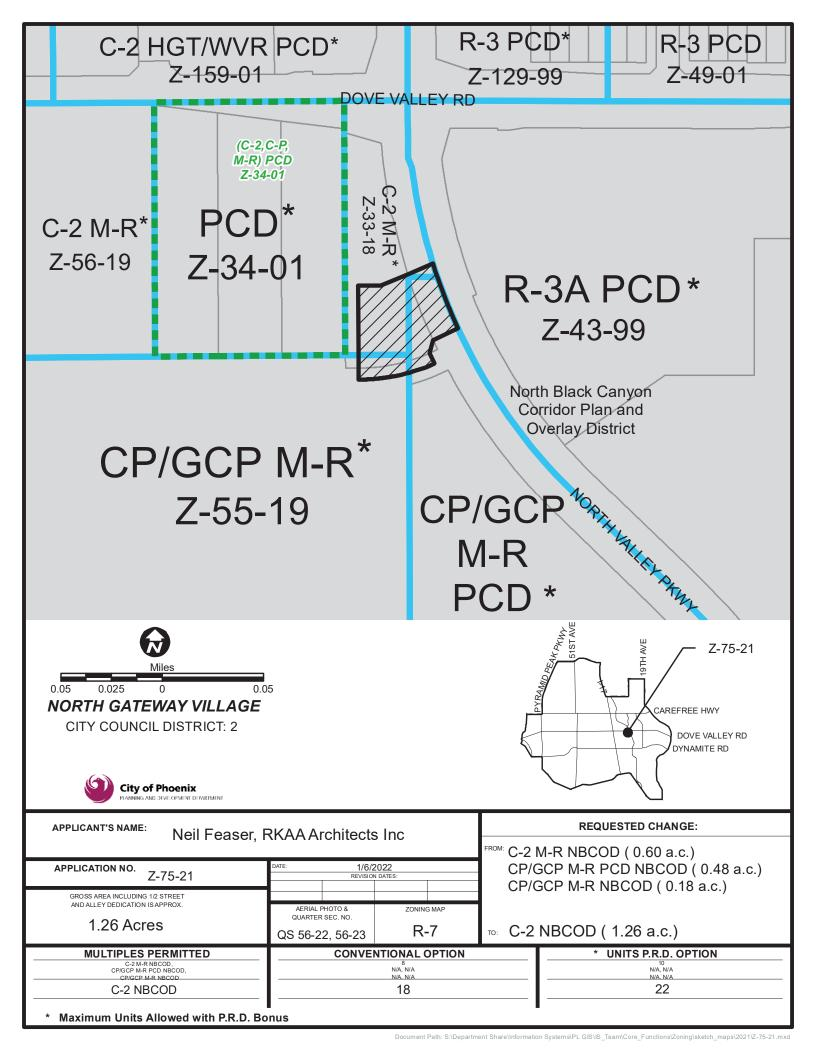
Julianna Pierre February 9, 2022

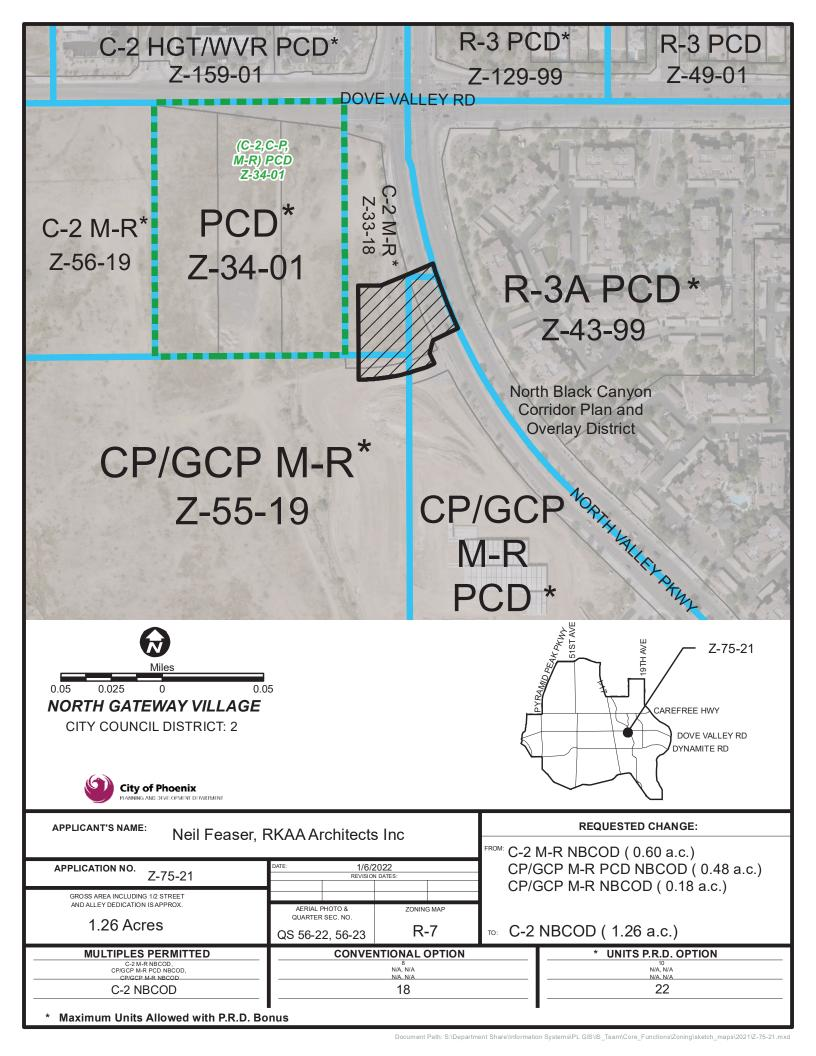
Team Leader

Samantha Keating

Exhibits

Sketch map
Aerial sketch map
Conceptual site plan date stamped November 22, 2021
Conceptual building elevations date stamped November 22, 2021
Conceptual landscape plans date stamped November 22, 2021






PROJECT DIRECTORY

ARCHITECT:
2233 EAST THOMAS ROAD
PHOENIX, ARIZONA 85016
CONTACT: NEIL FEASER
PHONE: (602) 955-3900
FAX: (602) 955-0496
E-MAIL: nfeaser@maa.com

SITE DATA



DOVE VALLEY RD.

R=1505.97' L=133.53' D=05*04'49"

N 00°21'42" W BASIS OF BEARING

BY 66] [M.-ST.ST-PT IV]

NOT A PART; 0 0000 0000 00

NOT A PART

LOT # 1 FIRE TRUCK
TURNING
RADIUS ZONING

ZONING

NOT A PART

30'X20' SVT

PER COP DETAIL 10'X20' --SVT

AUL CROSS WALKS. TYP.

NOT A PART

LOT # 2 S

10-0"
SEMENT
SEMENT
SIDEWALK

ZONING CP/CCP

ZONING C-2 LOT#1 54,055 S.F.



MORTH VALLEY PARKINAY

A

ZONING CP/GCP

D

ZONING R-3A

CITY OF PHOENIX

NORTH NORTH

SITE PLAN

Planning & Development Department NOV 2 2 2021

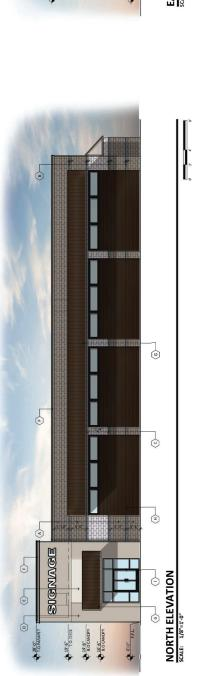
SP-1

RKAA# 20027.50


KIVA # 18-3691, PLANNING PRE-APP #2015829, DT:01/04/21 REZONING PRE-APP #21-129, DT: 10/19/21 VIILAGE: NORTH GATEWAY ZONING HISTORY : Z-43-99 & <u>2</u>-33-18

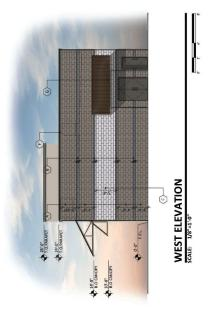
GREG CLARK AUTOMOTIVE

S OF SWC OF NORTH VALLEY PKWY & DOVE VALLEY RD PHOENIX ARIZONA, 85085 DATE: 11-08-2021 (PRELIMINARY)









MATERIALS & COLORS SIGNAGE TO BE APPROVED UNDER SEPARATE PERMIT

SOUTH ELEVATION SCALE: 1/8"=1'-0"

(8X8X16 C	3X8X16 CMU BLOCK:	SX8X16 C	MU BLOCK:
)	MFG: FINISH: COLOR:	SUPERLITE BLOCK SPLIT FACE HOP I SANDSTONE	MFG: SUPERLITE FINISH: SPLIT FACI COLOR: MISSION V	SUPERLITE BLOCK SPLIT FACE MISSION WHITE
•	8X8X16 C	BX16 CMU BLOCK: FG: SUPERLITE BLOCK	© STUCCO: MFG:	SHERWIN WILLIAMS

	SHERWIN WILLIAMS	VERSATILE GRAY	SW 6072	SMOOTH
© STUCCO:	MFG	COLOR:	SPEC#	FINISH
MU BLOCK:	SUPERLITE BLOCK	SMOOTH FACE	CHARCOAL	



1) ALUMINUM STOREFRONT: MFG: KAWNEER FINISH: BLACK





7 7 0

PARKING WALL TYPE SCALE: 1/8"=1"0"











CITY OF PHOENIX













CITY OF PHOENIX GENERAL LANDSCAPE NOTES:

THE CITYOF PHOBING GENERAL MOTES ARE THE ONLY NOTES. APPROVED ON THIS PAMI. ADDITIONAL GENERAL MOTES. GENERALIED BY THE SELALAH AND PLACED ON THE PLANS ARE NOT APPROVED AS PART OF THE PLANS ARE NOTED AS SUCH ON THE PLANS.

CONSTRUCTON WITHIN THE RIGHT-OF-WAYSHALL CONFORM TO THE LATET APPLICABLE MARCOPA ASSOCIATION OF GOVERNMENTS (MAG I UNIFORMSTAILARD REPERIENCINO) AND DEFLUAND THE LATET CITY OF THEM OF THE MAG I UNIFORMSTAILARD REPERIENCIATIONS AND DEFLUIS.

no plant substitutions, type, 82E, or quantity, or devations from the approved landscape or irrigation plans. Are allowed withoup pror approval from the city of phobix landscape section at 602-882-7811. RNALBULDING PERMIT CANNOT BE OBTAINED UNTIL BONDING AR APPROVED ASS URANCES ARE PROVIDED FOR THE LANDSCAPING WITHIN THE RIGHT-DE-WAY.

PROPERTY LINE

ZONING

LOT # 1

10'X20' SVT

PROPERTY

ROPERTY -

10'X20' SVT

ALL RICHT-OF-WAY AND CITY-REQUIRED (PRIMETER, RETENTION), AND PARKING) PLANT MATERIAL SHALL BE IN COMPUANCE WITH THE DEPARTMENT OF WATER RESOURCES LOW WATER USE PLANT UST. all Plant material and Specifications shall conform to the arzona nurseryman association standards.

CONFACT THE PARKS, AND RECREATION DEPARTMENT TOCRETIFY LIDIERY COPIL OF 2022, 24,20 YOURING WHERSHIP OF ANY PHANK AND RECREATION TO SECURITY OF THE PARKS HER SECURITY OF REMOVALS, OR SHAN WRITH PREMISCH REMOVED. THE PARKS AND RECREATION UP BRAIN HER PARKS OF THE PARKS AND RECREATION UP BRAIN CHIP THOUGH OR REMOVAL, OF ANY CITY PARK MIRRAL OF

CONDACT RESTREET MANDE CONTROLLED SEASON AND THE CONTROLLED SEASON AND SEASON

PLANT GUANTITES AND. CALIPER SZES PRE THE ZONING REQUIREMENTS FOR THE SITE PROVIDED IN THE LEGEND ON THE APPROVED PLANS. ARE REQUIRED TO BE INSTALLED IN THE HELD. ANY DEVIATIONS PROM THE PLAN WILL REGUIRE A REVISION

LANDSCAPE PLAN

LEAN APPROVALE VAN TOTO FOR IDAD. AS ROPE OR DALANDEROVAL ISSOLOGICATION, ISSOLOGICATION FOR THE PROPERMY SALL REPRESENTATION OF REFORMATION AND TOTAL REPRESENTATION OF REFORMATION AND RESIDENCY. IN REPRESENTANCE AND RESIDENCY AND REPRESENTANCE OF REPRESENTATION AND RESIDENCY. IN REPRESENTANCE OF REPRESENTANCE

10450 N. 74th Street , Suite 120 Scotts date, Arizona 85258 P. (602)265-0320 LANDSCAPE ARCHITECTURE URBAN DESIGN SITE PLANNING EMAIL. tmmcqueen@tmla



La.01 project: 20027 DATE: 11.15.21

ВЕЕВ СГАВК АПТОМОТІVE