

July 23, 2018

Paradise Valley Village Planning August 6, 2018

Committee Meeting Date:

Planning Commission Hearing Date: September 6, 2018

Request From: <u>C-2</u> (Pending <u>HGT/WVR</u>) (3.36 acres)

Request To: <u>C-2 HGT/WVR SP</u> (3.36) acres

Proposed Use: Self-service storage facility and all

underlying C-2 uses

Location: Southeast corner of Cave Creek Road and

Paradise Lane

Owners:QuickTrip CorporationApplicant:The Monolith Group

Representative: Kevin Prociw

Staff Recommendation: Approval, subject to stipulations

General Plan Conformity							
General Plan Land Use Map Designation		Commercial Residential 5 to 15 dwelling units per acre					
Street Map	Cave Creek Road	Major Arterial	55-foot east half				
Classification	Paradise Lane	Local	30-foot south half				
	25th Street	Local	30-foot west half				

CORE, CENTERS AND CORRIDORS; LAND USE PRINCIPLE: Plan cores, centers and corridors to include a variety of land uses: office, retail shopping, entertainment and cultural, housing, hotel and resort, and where appropriate, some types of industry.

The subject site is located along the Cave Creek commercial corridor where a variety of intermediate commercial uses are available. The proposal will add to the mix of services in the area to be used by residents and businesses in an area of similar intensity.

July 23, 2018 Page 2 of 9

CELEBRATE OUR DIVERSE COMMUNITIES & NEIGHBORHOODS CORE VALUE; CLEAN NEIGHBORHOODS; LAND USE PRINCIPLE: Facilitate the acquisition of vacant, underutilized and blighted parcels for appropriate redevelopment, compatible with the adjacent neighborhood character and adopted area plans.

The subject site is currently vacant and underutilized, development of the site will provide property improvements and will be an added benefit to the area.

CONNECT PEOPLE AND PLACES CORE VALUE; OPPORTUNITY SITE; LAND USE PRINCIPLE: Support reasonable level of increased intensity, respectful of local condition and surrounding neighborhood.

The development is compatible and with the surrounding land uses and proposes the increased height along cave Creek Road, a major arterial street.

Applicable Plans, Overlays and Initiatives

Comprehensive Bicycle Master Plan – see background item # 9

Reimagine Phoenix Initiative – see background item # 17

Surrounding Land Uses/Zoning					
	Land Use	Zoning			
On Site	Vacant	C-2			
North	Commercial/ Mobile Home Development	C-2 / C-2 SP and R-3			
South	Commercial	C-1 / C-2			
East	Multifamily Residential	R-3			
West	Commercial	C-2 / PUD			

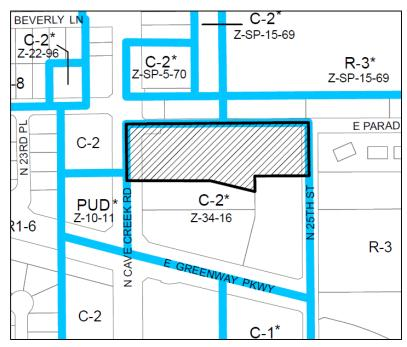
Intermediate Commercial (C-2)					
<u>Standards</u>	<u>Requirements</u>	Proposed			
Landscaped Setbacks					
Street	Average 30 feet	Exceeds – 30 feet			
Interior	0 feet adjacent to C-2	Not provided			
Building Setbacks					
Street	Average 30 feet	Exceeds – 30 feet			
Interior	0-feet minimum	Exceeds – 5 feet (south)			
Lot Coverage	50% maximum	Not provided			
Building Height	30 feet maximum	Exceeds – 36 feet			
Parking	1 space per 35 storage units = 22	Met - 22 spaces provided			

July 23, 2018 Page 3 of 9

Background/Issues/Analysis

SUBJECT SITE

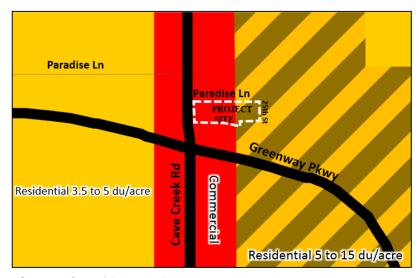
1. This is a request to rezone a 3.36-acre site located at the southeast corner of Cave Creek Road and Paradise Lane. The request is to rezone from C-2 (Intermediate Commercial) (Pending HGT/WVR) (Intermediate Commercial, Height Waiver)) to C-2 HGT/WVR SP (Intermediate Commercial, Height Waiver, Special Permit) to allow a self-service storage facility and all underlying C-2 uses. There is a companion case on the site, Rezoning Case No. Z-42-18-2 to allow a height waiver for up to 3 stories and 36 feet.



Source: City of Phoenix Planning and Development Department

2. The General Plan Land Use Map designation for the subject site is Commercial and Residential 5 to 15 dwelling units per acre. The proposal is consistent with the Commercial designation but is not consistent with the Residential 5 to 15 dwelling units per acre designation; however, an amendment is not required as the subject site is less than 10 acres.

The General Plan Land Use Map designation surrounding the site is Commercial and Residential 5 to 15 dwelling units per acre.



Source: City of Phoenix Planning and Development Department

July 23, 2018 Page 4 of 9

3. The subject site consists of one parcel that is under the ownership of the Quicktrip Corporation. The subject site was annexed into the City of Phoenix on April 20, 1965. At that time the majority of land surrounding the subject property was vacant. The nearest developed properties were a block of single-family homes located across the site at the northwest corner. By 1979 construction commenced on more properties surrounding the site while the subject site remained undeveloped.





1969

Source: Maricopa County Historical Aerials

4. The subject site, in addition to the south of the subject site extending to Greenway Parkway and Cave Creek Road to the west and 25th Street to the east was rezoned in 2016 from R-3 (Multifamily Residence District) and C-2 to C-2 per Rezoning Case No. Z-34-16. The southern properties are currently in the development review process for a QuickTrip gas station and a car wash.

1979

The subject site is required to abide by the stipulations of Rezoning Case No. Z-34-16, which established the C-2 zoning, as approved by the City Council on October 5, 2016.

SURROUNDING ZONING AND USES

5. **North**

The properties to the north of the subject site include an auto repair store, zoned C-2 SP, adopt technologies computer support and services zoned C-2, and multi-family residential, zoned R-3.

East

The properties to the east consists of Paradise on 25th Apartments and Paradise Valley Silver Trowel Masonic Lodge, zoned R-3.

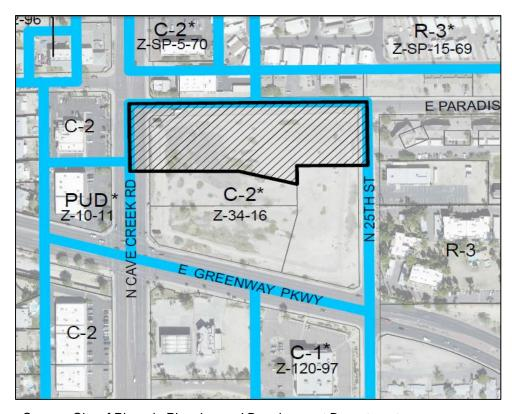
South

Directly south of the subject site are two properties currently going through the development review process to allow a QuickTrip gas station and a car wash, zoned C-2.

July 23, 2018 Page 5 of 9

West

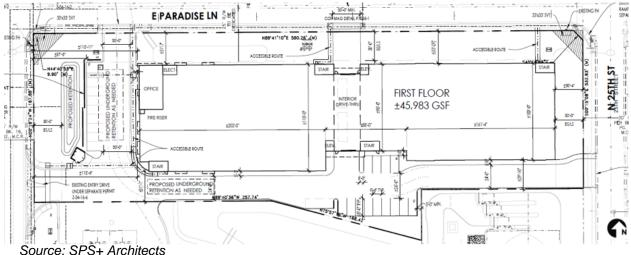
West of the subject site is a restaurant zoned C-2 and a commercial center zoned PUD.



Source: City of Phoenix Planning and Development Department

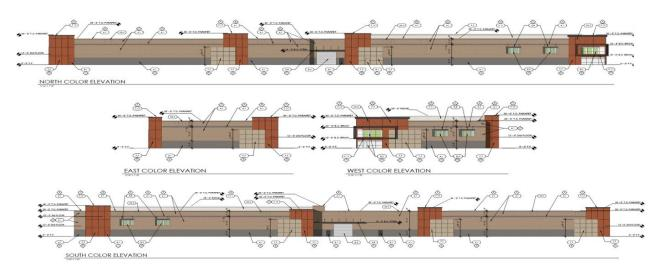
PROPOSAL

6. The conceptual site plan proposes a three-story, 36-foot self-service storage facility with an office consisting of 103,865 square feet with internal loading. The access point onto the site is located along Paradise Lane. Twenty-two parking spaces are being proposed on the site along the southern and western property. The site plan is subject to review for compliance with the requirements of the Zoning Ordinance.



July 23, 2018 Page 6 of 9

7. The conceptual building elevations provided depict a variation of colors, materials and recesses and offsets. Staff is recommending that the site be developed in general conformance to the elevations provided with the exception of modified eastern facing elevations and enhanced garage door treatment due to the close proximity of multi-family residential and cohesiveness between the development to the south. This is addressed in Stipulation No. 1.



Source: SPS+ Architects

- 8. The C-2 zoning district does not permit outdoor uses. The special permit allows for outdoor storage for 10% of the gross site area. Although no outdoor storage is being proposed, due to the site layout, size and surrounding uses, staff is requesting that if any outdoor storage was proposed that it be screened by a decorative wall. This is addressed in Stipulation No. 2.
- 9. The Comprehensive Bicycle Master Plan notes that transit works in tandem with walking, bicycling, and automobile use to provide commuters with multiple convenient transportation choices. All Valley Metro buses are equipped with bicycle racks (two-bike or three-bike) and light rail trains have on-board storage hangers for bicycles. The property is located along Cave Creek Road which services a major bus route and there is a bus transit pad south of the subject site. In order to encourage access to the site from multiple travel modes, it is recommended that bicycle parking be provided on site for the self-storage use to accommodate a minimum of two bicycles. Section 1307.H., of the Zoning Ordinance requires that the bicycle parking should be located near building entrances and the rack installation should be clear of obstacles. Bicycle racks should be an inverted-U



Inverted-U racks allow bicycles to touch the rack in two places, providing stability and allowing the wheels and frame to be secured to the rack.

Source: City of Phoenix Planning & Development Department

July 23, 2018 Page 7 of 9

design and be incorporated into the site plan. This is addressed in Stipulation No. 3.

COMMUNITY INPUT

10. At the time this staff report was written, no correspondence from the public was received by staff.

INTERDEPARTMENTAL COMMENTS

- 11. The Street Transportation Department is requesting that 25-feet of right-of-way be dedicated along Paradise Lane, a 20-foot right-of-way radius be dedicated at the southwest corner of 25th Street and Paradise Lane and that all curb, gutter and sidewalk be updated to ADA standards. These requirements are addressed in Stipulation Nos. 4, 5 and 6.
- 12. The Aviation Department has noted that the developer shall provide notice to prospective purchasers the existence and operation characteristics of the Deer Valley Airport. These requirements are addressed in Stipulation No. 7.
- 13. The Phoenix Fire Department has noted that they do not anticipate any problems with this case and that the site and/or buildings shall comply with the Phoenix Fire Code.
- 14. The City of Phoenix Floodplain Management division of the Street Transportation Department has determined that this parcel is not in a Special Flood Hazard Area (SFHA), but is located in a Shaded Zone X, on panel 1295 L of the Flood Insurance Rate Maps (FIRM) dated October 16, 2013.
- 15. The City of Phoenix Water Services Department has noted the property has existing water and sewer mains that can potentially serve the proposed development. However, there is potential need to up size existing water and sewer infrastructure mains so that any remodels or new buildings will be able to meet domestic and fire code requirements.
- 16. The site has not been identified as being archaeologically sensitive. However, in the event archaeological materials are encountered during construction, all ground disturbing activities must cease within 33-feet of the discovery and the City of Phoenix Archaeology Office must be notified immediately and allowed time to properly assess the materials. This requirement is addressed in Stipulation No. 8.

OTHER

- 17. As part of the Reimagine Phoenix initiative, the City of Phoenix is committed to increasing the waste diversion rate to 40 percent by 2020 and to better manage its solid waste resources. Section 716 of the Phoenix Zoning Ordinances establishes standards to encourage the provision of recycling containers for multifamily, commercial and mixed-use developments meeting certain criteria. The provision of recycling was not addressed in the proposal.
- 18. Development and use of the site is subject to all applicable codes and ordinances. Zoning approval does not negate other ordinance requirements. Other formal actions such as, but not limited to, zoning adjustments and abandonments, may be required.

Staff Report: Z-SP-5-18-2 July 23, 2018

Page 8 of 9

Findings

- 1. The proposal will allow for the development of a lot that has been vacant since annexation and the development will contribute to the enhancement in the area.
- 2. The proposal is compatible with the surrounding commercial uses.
- 3. The proposal will provide a storage option for businesses and residents in the area.

Stipulations

- The development shall be in general conformance with the elevations date stamped June 11, 2018 except as modified by the following stipulations, as approved by the Planning and Development Department:
 - a. The east facing elevation shall include architectural embellishments and detailing to include faux windows, offsets, and recesses.
 - b. Garage doors shall consist of the same color or material palette incorporated into the building to blend into the building façade.
 - c. The architecture shall complement and incorporate the architectural style, materials, form, color, feature or element with the property to the south.
- 2. Any outdoor storage shall be screened by a minimum 8-foot solid decorative wall, as approved by the Planning and Development Department.
- 3. The Development shall provide a minimum of two bicycle parking spaces. The rack shall be an inverted U-type design to allow parking of two bicycles per rack and installed per the requirement of Section 1307.H of the Zoning Ordinance, as approved by the Planning and Development Department.
- 4. Right-of-way totaling 25 feet shall be dedicated for the south half of Paradise Lane, as approved by the Planning and Development Department.
- 5. A 20-foot right-of-way radius shall be dedicated at the southwest corner of 25th Street and Paradise Lane, as approved by the Planning and Development Department.
- 6. The developer shall update all streets adjacent to the development with paving, curb, gutter, sidewalk, curb ramps, streetlights, median islands, landscaping and other incidentals, as per plans approved by the Planning and Development Department. All improvements shall comply with all ADA accessibility standards.
- 7. The property owner shall record documents that disclose the existence, and operational characteristics of Phoenix Deer Valley Airport (DVT) to future owners or tenants of the property.

July 23, 2018 Page 9 of 9

The form and content of such documents shall be according to the templates and instructions provided which have been reviewed and approved by the City Attorney.

8. In the event archaeological materials are encountered during construction, the developer shall immediately cease all ground disturbing activities within a 33-foot radius of the discovery, notify the City Archaeologist, and allow time for the Archaeology Office to properly assess the materials.

Writer

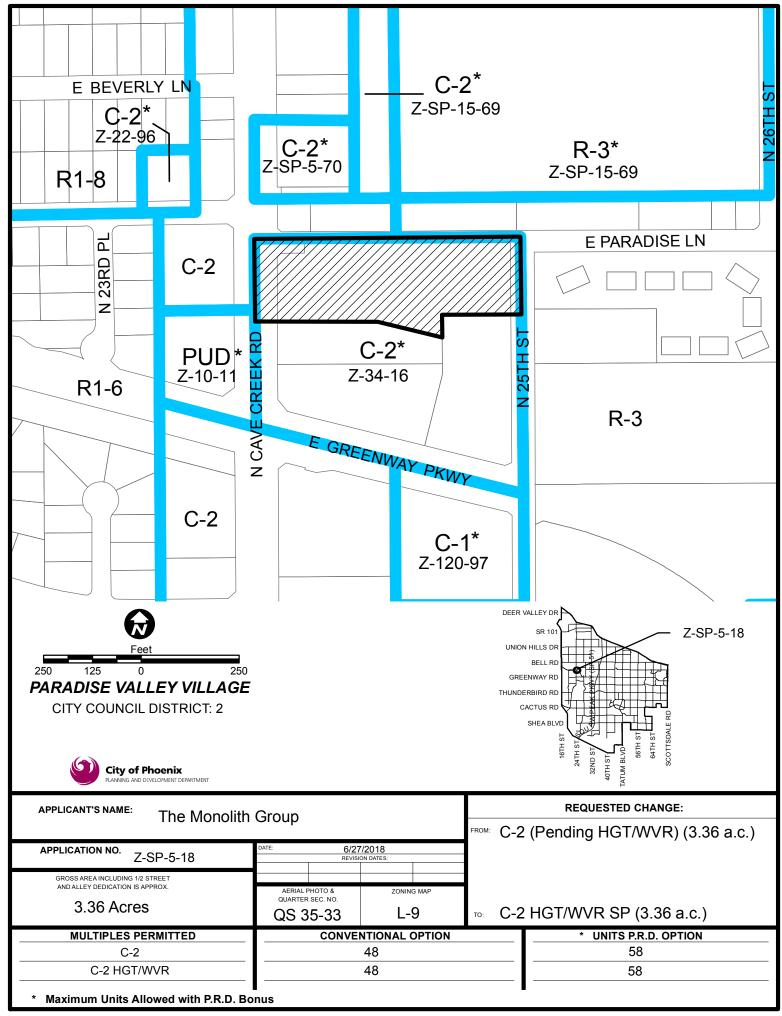
Maja Brkovic July 23, 2018

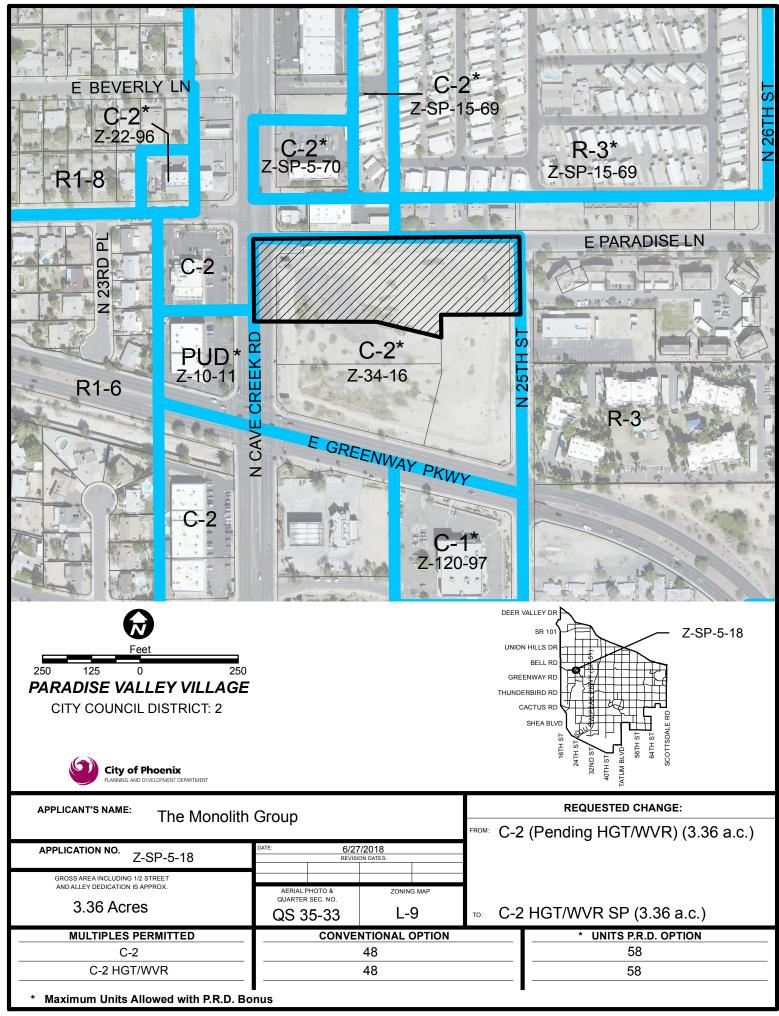
Team Leader

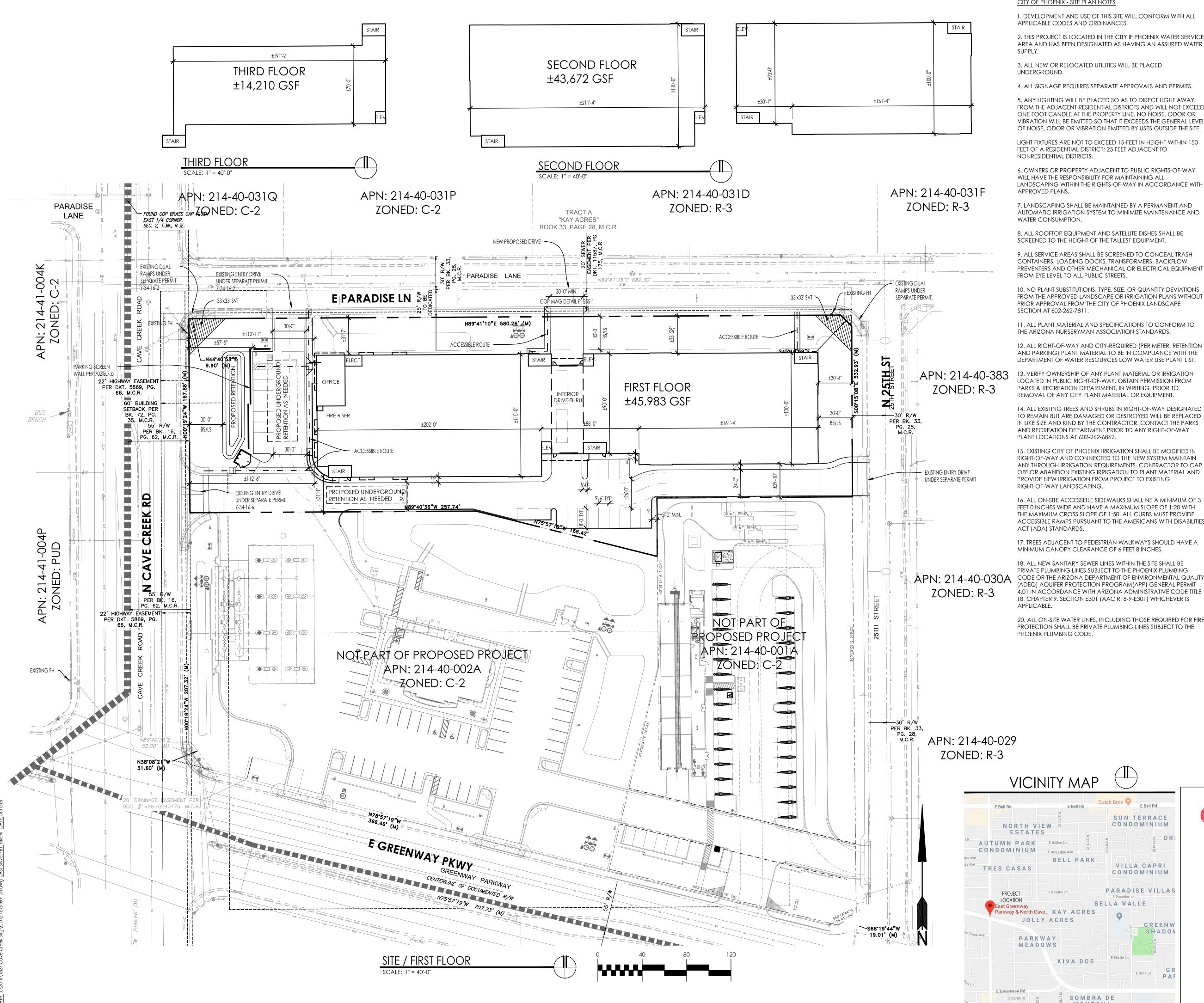
Samantha Keating

Exhibits

Sketch Map
Aerial Map
Conceptual Site Plan, date stamped 6/11/18
Conceptual Elevations, date stamped 6/11/18







CITY OF PHOENIX - SITE PLAN NOTES

1. DEVELOPMENT AND USE OF THIS SITE WILL CONFORM WITH ALL APPLICABLE CODES AND ORDINANCES.

2. THIS PROJECT IS LOCATED IN THE CITY IF PHOENIX WATER SERVICE PROJECT INFORMATION AREA AND HAS BEEN DESIGNATED AS HAVING AN ASSURED WATER

SUPPLY.

3. ALL NEW OR RELOCATED UTILITIES WILL BE PLACED UNDERGROUND.

5. ANY LIGHTING WILL BE PLACED SO AS TO DIRECT LIGHT AWAY FROM THE ADJACENT RESIDENTIAL DISTRICTS AND WILL NOT EXCEED ONE FOOT CANDLE AT THE PROPERTY LINE. NO NOISE, ODOR OR VIBRATION WILL BE EMITTED SO THAT IT EXCEEDS THE GENERAL LEVEL

OF NOISE, ODOR OR VIBRATION EMITTED BY USES OUTSIDE THE SITE. LIGHT FIXTURES ARE NOT TO EXCEED 15-FEET IN HEIGHT WITHIN 150 FEET OF A RESIDENTIAL DISTRICT; 25 FEET ADJACENT TO

6. OWNERS OR PROPERTY ADJACENT TO PUBLIC RIGHTS-OF-WAY WILL HAVE THE RESPONSIBILITY FOR MAINTAINING ALL LANDSCAPING WITHIN THE RIGHTS-OF-WAY IN ACCORDANCE WITH APPROVED PLANS.

7. LANDSCAPING SHALL BE MAINTAINED BY A PERMANENT AND AUTOMATIC IRRIGATION SYSTEM TO MINIMIZE MAINTENANCE AND WATER CONSUMPTION.

8. ALL ROOFTOP EQUIPMENT AND SATELLITE DISHES SHALL BE SCREENED TO THE HEIGHT OF THE TALLEST EQUIPMENT.

9. ALL SERVICE AREAS SHALL BE SCREENED TO CONCEAL TRASH CONTAINERS, LOADING DOCKS, TRANSFORMERS, BACKFLOW PREVENTERS AND OTHER MECHANICAL OR ELECTRICAL EQUIPMENT FROM EYE LEVEL TO ALL PUBLIC STREETS.

10. NO PLANT SUBSTITUTIONS, TYPE, SIZE, OR QUANTITY DEVIATIONS FROM THE APPROVED LANDSCAPE OR IRRIGATION PLANS WITHOUT PRIOR APPROVAL FROM THE CITY OF PHOENIX LANDSCAPE SECTION AT 602-262-7811.

11. ALL PLANT MATERIAL AND SPECIFICATIONS TO CONFORM TO THE ARIZONA NURSERYMAN ASSOCIATION STANDARDS.

12. ALL RIGHT-OF-WAY AND CITY-REQUIRED (PERIMETER, RETENTION AND PARKING) PLANT MATERIAL TO BE IN COMPLIANCE WITH THE DEPARTMENT OF WATER RESOURCES LOW WATER USE PLANT LIST.

13. VERIFY OWNERSHIP OF ANY PLANT MATERIAL OR IRRIGATION LOCATED IN PUBLIC RIGHT-OF-WAY. OBTAIN PERMISSION FROM PARKS & RECREATION DEPARTMENT, IN WRITING, PRIOR TO REMOVAL OF ANY CITY PLANT MATERIAL OR EQUIPMENT.

14. ALL EXISTING TREES AND SHRUBS IN RIGHT-OF-WAY DESIGNATED TO REMAIN BUT ARE DAMAGED OR DESTROYED WILL BE REPLACED IN LIKE SIZE AND KIND BY THE CONTRACTOR. CONTACT THE PARKS AND RECREATION DEPARTMENT PRIOR TO ANY RIGHT-OF-WAY PLANT LOCATIONS AT 602-262-6862.

15. EXISTING CITY OF PHOENIX IRRIGATION SHALL BE MODIFIED IN RIGHT-OF-WAY AND CONNECTED TO THE NEW SYSTEM MAINTAIN ANY THROUGH IRRIGATION REQUIREMENTS. CONTRACTOR TO CAP OFF OR ABANDON EXISTING IRRIGATION TO PLANT MATERIAL AND PROVIDE NEW IRRIGATION FROM PROJECT TO EXISTING RIGHT-OF-WAY LANDSCAPING.

FEET 0 INCHES WIDE AND HAVE A MAXIMUM SLOPE OF 1:20 WITH THE MAXIMUM CROSS SLOPE OF 1:50. ALL CURBS MUST PROVIDE ACCESSIBLE RAMPS PURSUANT TO THE AMERICANS WITH DISABILITIES ACT (ADA) STANDARDS.

17. TREES ADJACENT TO PEDESTRIAN WALKWAYS SHOULD HAVE A MINIMUM CANOPY CLEARANCE OF 6 FEET 8 INCHES.

18. ALL NEW SANITARY SEWER LINES WITHIN THE SITE SHALL BE PRIVATE PLUMBING LINES SUBJECT TO THE PHOENIX PLUMBING CODE OR THE ARIZONA DEPARTMENT OF ENVIRONMENTAL QUALITY (ADEQ) AQUIFER PROTECTION PROGRAM(APP) GENERAL PERMIT 4.01 IN ACCORDANCE WITH ARIZONA ADMINISTRATIVE CODE TITLE 18, CHAPTER 9, SECTION E301 (AAC R18-9-E301) WHICHEVER IS APPLICABLE.

20. ALL ON-SITE WATER LINES, INCLUDING THOSE REQUIRED FOR FIRE PROTECTION SHALL BE PRIVATE PLUMBING LINES SUBJECT TO THE PHOENIX PLUMBING CODE.

E Bell Rd

SUN TERRACE CONDOMINIUM

VILLA CAPRI

CONDOMINIUM

PARADISE VILLAS

SHADO

E Beck Ln PAF

BELLA VALLE

KIVA DOS

SOMBRA DE

PROJECT DESCRIPTION

NEW 3-STORY AIR CONDITIONED PUBLIC STORAGE BUILDING WITH ENCLOSED CONDITIONED DRIVE THRU LOADING AREA.

APPLICANT: MONOLITH GROUP

KEVIN PROCIW 6910 E CHAUNCEY LANE, STE 130 PHOENIX, AZ 85054 PHONE: 480.719.3000 KEVIN@ZZONECO.COM

APN # 214-40-001B ZONING: C-2 (INTERMEDIATE COMMERCIAL) PROPOSED USE: PUBLIC STORAGE

±3.20 AC (±139,191 SF) NET SITE: ±2.43 AC (±105,803 SF)

SECOND FLOOR ±43,672 GSF

LOT COVERAGE: 43%

GROSS BUILDING AREA: FIRST FLOOR ±45,983 GSF

> THIRD FLOOR ±14,210 GSF ±103,865 GSF (2,288 GSF IS DRIVE THRU)

ALLOWABLE BUILDING HEIGHT: 2-STORY NOT TO EXCEED 30'-0

3-STORY, ±36'-0" MAXIMUM

(HEIGHT WAIVER REQUIRED)

REQUIRED SETBACKS:

C-2 ARE 0'-0"

PROPOSED BUILDING HEIGHT:

(PER CITY OF PHOENIX ZONING ORDINANCE 623.E.4.d) ADJACENT PROPERTIES TO SOUTH ARE ZONED C-2

BUILDING AND LANDSCAPE SETBACKS ADJACENT TO

LANDSCAPE SETBACK TO AVERAGE 30'-0" ADJACENT TO STREET FOR STRUCTURES EXCEEDING TWO STORIES OR 30'-0"

		REQUIRED	PROVIDED	
		BS/LS	BS	LS
	NORTH	30'-0"	±31'-7"	±31'-7"
	EAST	30'-0"	±30'-4"	±30'-4"
	SOUTH	0'-0"	±29'-10'	0'-0''
	WFST	30'-0"	+112'-6'	+57'-5"

PARKING REQUIREMENTS:

PER CITY OF PHOENIX ZONING ORDINANCE 702.C FOR MINI-WAREHOUSE 1 SPACE PER 35 STORAGE UNITS REQUIRED.

±750 UNITS (ASSUMING AVERAGE UNIT SIZE OF ±100 GSF)

22 PARKING SPACES REQUIRED. 22 PARKING SPACES PROVIDED.

PER CITY OF PHOENIX ZONING ORDINANCE 702.B.2.b.(1).(A) STANDARD PARKING SPACE TO BE 9'-6" x 18'-0"

PER CITY OF PHOENIX ZONING ORDINANCE 702.G.1.a 1 ACCESSIBLE SPACE REQUIRED FOR REQUIRED PARKING COUNT OF 25 OR LESS SPACES. 1 SPACES PROVIDED.

PER CITY OF PHOENIX ZONING ORDINANCE 702.G.2 ACCESSIBLE SPACES TO BE 11'-0" WIDE.

PER CITY OF PHOENIX ZONING ORDINANCE 702.H.2 3 LOADING SPACES REQUIRED FOR BUILDINGS WITH 100,001 SF TO 160,000 SF. 3 LOADING SPACES PROVIDED, (2 ARE LOCATED INSIDE CONDITIONED DRIVE THRU LOADING AREA)

PER CITY OF PHOENIX ZONING ORDINANCE 702.H.2 LOADING SPACE TO BE 10'-0" x 30'-0"

> THIS DRAWING IS AN INSTRUMENT OF SERVICE & IS THE PROPERTY OF SPS+ARCHITECTS LLP & MAY NOT BE REPRODUCED OR REPRODUCTIONS HEREOF USED WITHOUT WRITTEN
> PERMISSION.

SCOTTSDALE, AZ 85258

TEL: 480.991.0800

spsplusarchitects.com

FAX: 480.991.2623

REVISIONS MARK DATE DESCRIPTION

REVIEWED BY:

DRAWN BY:

ORIGINAL ISSUE

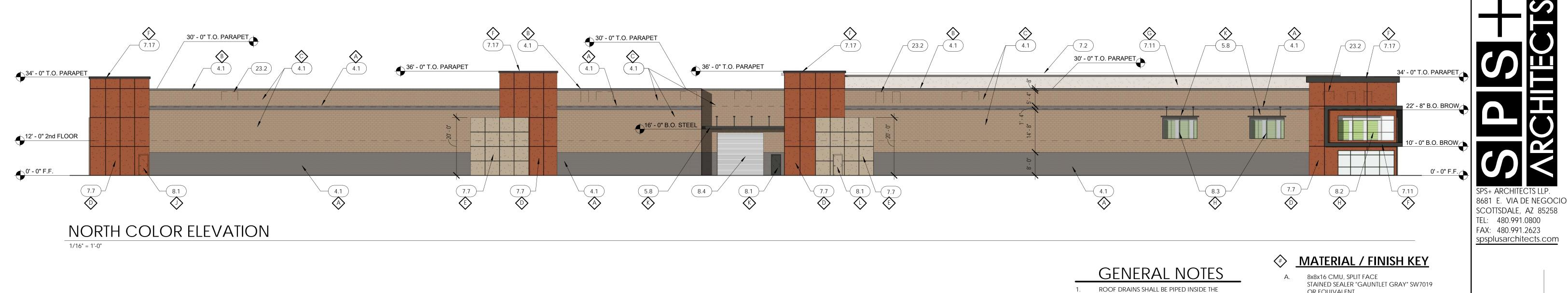
DATE: 07/08/2017 JOB No: SHEET:

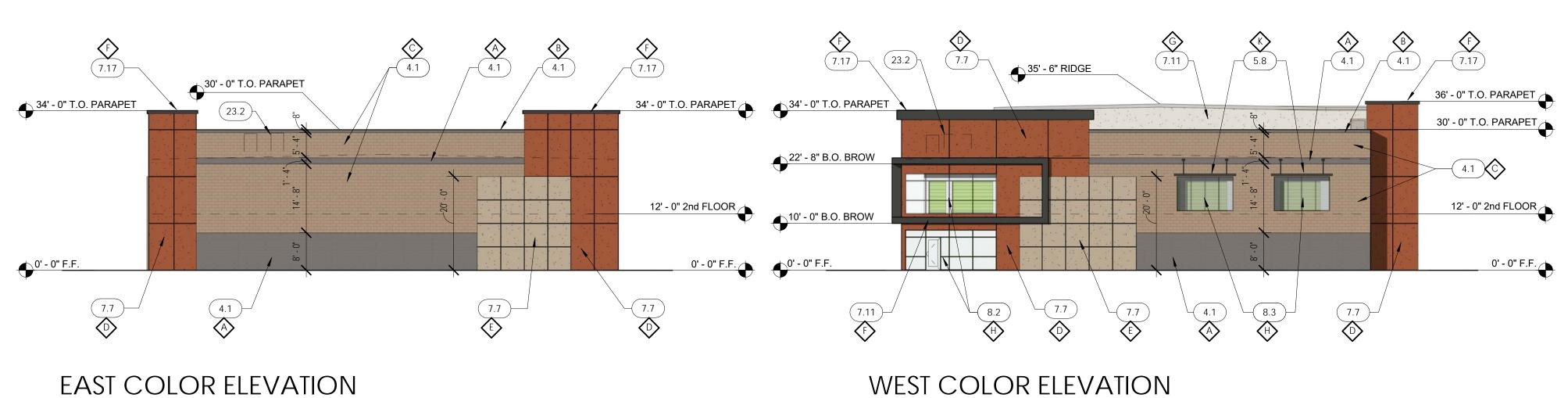
SEQUENCE #: ____

CITY OF PHOENIX

JUN 1 1 2018

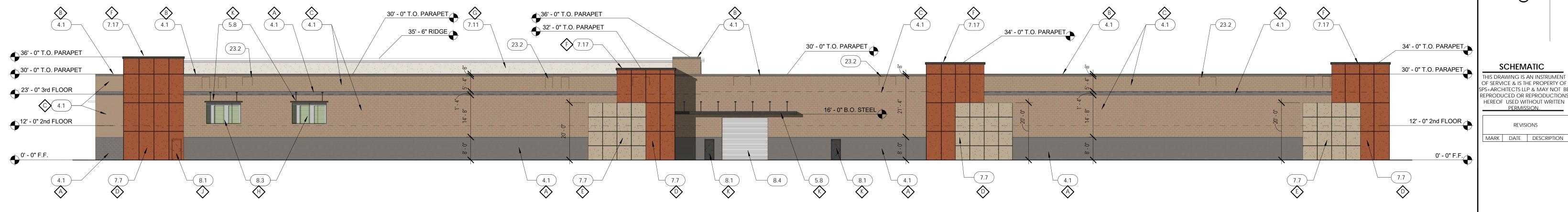
Planning & Development Department





1/16" = 1'-0"

- BUILDING AND CONNECTED TO STORMWATER SYSTEM. ROOF DRAIN OVERFLOWS TO DAYLIGHT ABOVE FINISHED GRADE.
- ALL ROOF TOP MECAHNICAL UNITS SHALL BE SCREENED BY PARAPET OR ROOFTOP SCREEN
- COLORS SHOWN ARE REPRESENTATIVE. PLEASE REFER TO COLOR BOARD.
- SIGNAGE TO BE PROVIDED BY SIGNAGE VENDER UNDER SEPARATE PERMIT.
- OR EQUIVALENT
- 8x8x16 CMU, SMOOTH FACE STAINED SEALER "GAUNTLET GRAY" SW7019 OR EQUIVALENT
- 8x8x16 CMU, SMOOTH FACE STAINED SEALER "DORMER BROWN" SW7521 OR EQUIVALENT
- EIFS FINISH SYSTEM APPROX. 2" TOTAL FINISH DEPTH. COLOR TO BE SHERWIN WILLIAMS "PENNYWISE" SW6349 OR EQUIVALENT
- EIFS FINISH SYSTEM APPROX. 6" TOTAL FINISH DEPTH. COLOR TO BE SHERWIN WILLIAMS "PORTICO" SW7548 OR EQUIVALENT
- EIFS FINISH SYSTEM COLOR TO BE SHERWIN WILLIAMS "IRE ORE" SW7069 OR EQUIVALENT
- EIFS FINISH SYSTEM COLOR TO BE SHERWIN WILLIAMS "PORTICO" SW7548 OR EQUIVALENT
- CLASSIC BRONZE ALUMINUM STORE FRONT
- PAINTED METAL TO BE SHERWIN WILLIAMS
- "PENNYWISE" SW6349 OR EQUIVALENT PAINTED METAL TO BE SHERWIN WILLIAMS
- "IRE ORE" SW7069 OR EQUIVALENT
- PAINTED METAL TO BE SHERWIN WILLIAMS "PORTICO" SW7548 OR EQUIVALENT



CITY OF PHOENIX

JUN 1 1 2018

Planning & Development Department

KEY NOTES

- CMU WALL AS SCHEDULED
- METAL AWNING. SEE STRUCTURAL
- ROOF SYSTEM PER SPECIFICATIONS EIFS SYSTEM OVER CMU
- 7.11 EIFS OVER STUD FRAMING
- 7.17 EIF CORNICE DETAIL
- DOOR AND FRAME AS SCHEDULED STOREFRONT SYSTEM AS SCHEDULED
- WINDOW AS SCHEDULED ROLL-UP DOOR AS SCHEDULED
- 23.2 MECHANICAL UNIT. SEE MECHANICAL DRAWINGS

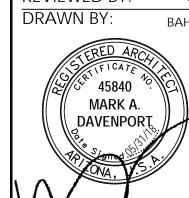
PKWY

SCHEMATIC

THIS DRAWING IS AN INSTRUMENT OF SERVICE & IS THE PROPERTY OF PS+ARCHITECTS LLP & MAY NOT BE REPRODUCED OR REPRODUCTIONS
HEREOF USED WITHOUT WRITTEN
PERMISSION.

REVISIONS

REVIEWED BY:



ORIGINAL ISSUE DATE: 05/31/18

JOB No: SHEET:

A410

1/16" = 1'-0"

1/16" = 1'-0"

SOUTH COLOR ELEVATION