

# Staff Report Zoning Ordinance Text Amendment Z-TA-10-13

<u>Application No Z-TA-10-13:</u> A request to amend Chapter 12 Downtown Code of the Zoning Ordinance to address revisions to and elimination of conflicts, clean-up clerical issues, and to add new provisions.

<u>Staff Recommendation:</u> Staff recommends approval of Z-TA-10-13 as shown in the recommended text in Attachment A.

#### **Purpose and Summary**

The intent of the text amendment is to revise Chapter 12 (Downtown Code) of the Phoenix Zoning Ordinance to address several improvements to the code, including removal of redundant text, reorganization or relocation of items into appropriate sections, clarification of terminology; to update the code to add new land use provisions as per adopted ordinances, add new frontage types to match those of the Walkable Urban (WU) Code, and to add flexibility language for public utility conflicts. The proposed language to be modified is contained in Attachment A.

#### Background

The Downtown Form-Based Code went into effect on April 3, 2010. Since the effective date and with the increase in development in downtown, staff and developers identified a number of corrections that need to be made in order to address oversights and improve clarity.

#### **Description of the Proposed Text**

#### Section 1201. Code Administration

- Incorporate reference to PlanPHX as part of the intent for downtown
- Remove and relocate shade requirement to Section 1207 (more appropriate placement)
- Clarify language regarding standards and guidelines

#### Section 1204. LAND USE MATRIX

- Remove eight land use conditions that are not applicable to any land uses in the Downtown Code
- Add Single-family Attached (SFA) development option and conditions. The SFA development option was approved by the City Council within a specific area outside of downtown (2014 adopted ordinance)
- Incorporate Farmers Markets provisions regarding Administrative Temporary Use Permit (ATUP, 2016 adopted ordinance) to match the remainder of the city
- Outdoor Dining and Buffer Alley correct land use condition for Van Buren Character Area in the Land Use Matrix
- Land Use Matrix: Revise the numbering for land use conditions
- Remove redundant land use condition for properties within the Arts, Culture, and Small Business Overlay.

#### **Section 1205. FRONTAGE STANDARDS**

- Clarify the intent of this section and relocate general standards language for building frontages to this section
- Add Flexibility language for Alternative Frontages, consistent with the adopted WU Code
- Fence Standards (Historic Preservation properties and districts) reduced redundancy by relocating provision from individual frontage types to the general standards section since this provision applies to any historic properties and districts
- Add flexibility language for Projections in the Right-of-Way when development faces conflict with Public Utility Easements
- Add Public Water/Sewer language regarding minimum height clearance (already in WU Code language, as per Public Works request)
- Incorporate additional Frontage Types and descriptions (Common Entry, Forecourt, Porch). These frontages were not originally included in the Downtown Code but have been included in the adopted WU Code
- Clarify definition for storefront frontage to include live-work

#### Section 1206. PARKING

- Clean up and relocation of language
- Parking diagram: Change the key code to a table format next to diagram for easier understanding (no new language added)
- Parking and Loading Access Table: Delete original table and create a new table with headers, provide clarification for additional options and for secondary access; and replace the term 'front' street with <u>pedestrian</u> street (the term <u>front</u> isn't used in the DTC).

#### **Section 1207. GENERAL STANDARDS**

Relocate existing shade standard to this section and renumber items.

# **Sections 1208-1222. CHARACTER AREAS**

- Remove Side Yard frontage from the table and footnotes (there is no such frontage)
- Incorporate the new Frontage Types (Common Entry, Forecourt, Porch) to the Streetscape Matrix under the "Allowed Frontage Type" column and add footnotes
- Add foot note regarding <u>Alternative Frontage</u> type provision

#### Attachment A

#### Proposed Language

#### 1201 Code Administration.

- A. **Purpose And Intent.** The purpose of the Code is to implement the vision, goals and policies of the Downtown Phoenix Plan and provide the physical environment necessary to create a pedestrian-oriented, dynamic urban center with an authentic sense of place. The intent of the Downtown Code is to address design that impacts the public realm by establishing standards and guidelines that will allow projects to develop over time in a scale and character consistent with the Downtown Phoenix Plan AND WITH THE VISION AND GOALS OF PLANPHX.
- B. **Applicability.** The Downtown Code applies to all land uses, subdivisions, and development within the boundary specifically identified in Section 1202.B and generally bounded by McDowell Road on the north, 7th Street on the east, Buckeye Road on the south, and 7th Avenue on the west. This boundary shall be hereafter known as Downtown. If a conflict occurs between requirements of the Downtown Code and the remainder of the City of Phoenix Zoning Ordinance, the requirements of the Downtown Code shall prevail.
- C. **Approval Requirements.** Each structure and land use shall be established, constructed, reconstructed, enlarged, altered, moved or replaced in compliance with the following requirements:
  - 1. The land use or function must be allowed by the Use Matrix in the Character Area where the site is located.
  - 2. Development review approval must be obtained in accordance with Section 507. of the Phoenix Zoning Ordinance demonstrating compliance with the development standards and guidelines of the Downtown Code with the exception that building additions of more than 500 square feet shall be required to meet the shading requirements in Section 1207.D. Development standards are requirements and development guidelines are equivalent to design presumptions.
  - 3. STANDARDS ARE REQUIREMENTS AND GUIDELINES ARE DESIGN PRESUMPTIONS.
  - 43. Existing structures and land uses established legally at the time of adoption of this Code shall be subject to the provisions of Chapter 9, Nonconformities, of the Phoenix Zoning Ordinance.

54. Properties with Historic Preservation (HP) zoning are subject to the provisions of Chapter 8, Historic Preservation, of the Phoenix Zoning Ordinance in addition to the provisions of Chapter 12, Downtown Code. In the event of a conflict between the provisions of Chapter 8 and Chapter 12, the provisions of Chapter 8 shall prevail.

\*\*\*

#### 1204 Land Use Matrix.

- A. **Applicability:** The land use matrix shall replace all existing allowed land uses in the Downtown.
- B. **Use Regulations.** The regulations governing the uses of land and structures shall be set forth in the Land Use Matrix, Section 1204.D, and land use conditions in Section 1204.C. Any use not specifically listed in the Use Matrix shall not be permitted. All uses listed will be permitted (p), permitted with conditions (pc), permitted with the approval of a special permit (sp), permitted with the approval of a use permit (up) or not permitted (np).
- C. The following shall apply to uses that are permitted with conditions (pc) as indicated with a number that corresponds with the Land Use Matrix in Section 1204.D:

#### **Screening:**

- 1. Outdoor uses or activities must be screened by a minimum 6-foot-high solid fence or masonry wall.
- 2. Outdoor uses or activities must be screened by a minimum 8-foot-high solid fence or masonry wall.

#### **Maximum Height:**

3. No outdoor uses shall exceed a height of 10 feet.

#### Spacing:

14. No use shall be located within 1,320 feet of the same type of use as measured from the exterior walls of the building or portion thereof in which the use is conducted.

#### Separation:

25. The use shall not be located within 50 feet of a Buffer Alley identified on the map in Section 1202.F as measured from the exterior walls of a building or portion thereof in which the use is conducted to the right-of-way line of the Buffer Alley.

36. The use shall not be located within 25 feet of a Buffer Alley identified on the map in Section 1202.F as measured from the portion of the property on which the use is conducted to the right-of-way line of the Buffer Alley.

#### **Environmental Quality:**

- 47. Noise, odor, dust, gas, heat, smoke, glare or vibration shall not be emitted at any time by the use that exceeds the general or ambient level by uses immediately off-site as compared at the parcel boundary.
- 8. No amplified music or loudspeakers may be used outside.
- 59. No amplified music or loudspeakers may be used outside after 8:00 p.m. on Sundays and after 10:00 p.m. on Fridays and Saturdays, unless a use permit is obtained.
- 610. The noise level, measured at any point on the received property, shall not exceed 55 dBa unless a use permit is obtained. An occurrence where the sound level increases up to 60 dBa for five continuous seconds or less shall not be deemed a violation of this section as long as there are no more than five occurrences within an hour-long interval.

#### Maximum Size:

- 11. The use shall not exceed 650 square feet of building area.
- 712. The use shall not exceed 2,500 square feet of building area.
- 843. The use shall not exceed 5,000 square feet of building area per tenant, unless a use permit is obtained.
- 914. The use shall not exceed 10,000 square feet of building area, unless a use permit is obtained.
- 105. The use shall not exceed 25,000 square feet of lot area.
- 116. The use shall not exceed 25% of the total under roof area, unless a use permit is obtained to enlarge to a maximum of 50% of the total under roof area.
- 127. The use shall not include more than 10 display vehicles.
- 18. The use shall not exceed 10% of the net floor area of the primary use.

#### **Maximum Persons:**

19. The use may not be conducted for more than 5 persons.

- 1320. The use may not be conducted for more than 10 persons.
- 14<del>21</del>. The use may not be conducted for more than 12 persons.
- 1522. The use may not employ more than 1 nonresident person.

#### **Hours of Operation:**

- 1623. The use is limited to Fridays, Saturdays and Sundays only.
- 1724. The use may not be conducted between the hours of 10 p.m. and 6 a.m.
- 25. The use may not be conducted between the hours of 12 a.m. and 10 a.m. from Sunday through Thursday, and between 2 a.m. and 10 a.m. from Friday through Saturday.
- 1826. The use may only be conducted between the hours of 10 a.m. and 12 midnight on Fridays and Saturdays and between 10 a.m. and 10 p.m. on Sundays, unless a use permit is obtained to extend the hours.

#### Location:

- 1927. The use may only occur on a site that is adjoining an arterial street.
- 208. Drive-through windows shall not face right-of-way and drive-through queuing must be screened from the view from the right-of-way unless approval is obtained from the Design Review Committee.
- 219. Used/second hand merchandise cannot be received or processed at a site in the Downtown Code Area for sale at another site. No outdoor sales or displays allowed.
- 22<del>30</del>. Outdoor crafting of art subject to the following:
  - a. Must be associated with an enclosed business when the subject parcel abuts an arterial or collector street.
  - Storage of materials associated with the crafting area shall not exceed eight feet in height and shall be limited to the rear or side yard.
  - c. Storage area shall be fully screened with a solid wall or landscaping.
  - d. Storage of materials associated with the crafting area exceeding eight feet in height shall be subject to obtaining a use permit in accordance

with the provisions of the Zoning Administrator section of the Zoning Ordinance.

- 234. Outdoor entertainment, subject to the following:
  - a. Outdoor event or performances are open to the public.
  - b. The outdoor event or performance must be presented by an existing business on the property.
  - c. The business' regularly stocked items may be displayed outdoors and be available for purchase during the event or performance. Payment for all items shall occur indoors. No other items may be displayed for sale outdoors during the event or performance.
- 324. The facility shall be licensed by the State as a producer, domestic microbrewery or domestic farm winery.
- 2533. Drug, alcohol, other substance abuse or mental health rehabilitation programs shall not be allowed as part of the shelter services.
- 26. FARMERS MARKETS, SUBJECT TO THE FOLLOWING:
  - A. OBTAINING AN ADMINISTRATIVE TEMPORARY USE PERMIT (ATUP) IN ACCORDANCE WITH THE PROVISIONS OF SECTION 708 IF NO FOOD OR BEVERAGE IS DISPENSED FROM A VEHICLE.
  - B. OBTAINING A USE PERMIT IN ACCORDANCE WITH THE PROVISIONS OF SECTION 307 IF FOOD OR BEVERAGE IS DISPENSED FROM A VEHICLE.
  - C. ON-SITE OPERATIONAL CONDITIONS AND IMPROVEMENTS MAY BE STIPULATED AS A CONDITION OF AN ATUP OR USE PERMIT APPROVAL
- 27. SINGLE-FAMILY ATTACHED, SUBJECT TO THE FOLLOWING:
  - A. HISTORIC PRESERVATION DESIGNATED PROPERTIES OR PROPERTIES IN HISTORIC PRESERVATION DISTRICTS CANNOT USE THE SINGLE-FAMILY ATTACHED DEVELOPMENT OPTION.
  - B. INDIVIDUAL UNIT LOT: MINIMUM 20' WIDTH, NO MINIMUM DEPTH.

- C. PERIMETER STANDARDS: MAXIMUM 10' FOR UNITS FRONTING STREET RIGHTS-OF-WAY; MINIMUM 15' FOR UNITS SIDING STREET RIGHTS-OF-WAY. THIS AREA IS TO BE IN COMMON OWNERSHIP OR MANAGEMENT. 10' ADJACENT TO PROPERTY LINE.
- D. BUILDING SETBACKS, INDIVIDUAL UNIT LOT: NONE.
- E MAXIMUM STORIES: AS PER HEIGHT MAP, SECTION 1202.C.
- F. LOT COVERAGE PER DWELLING UNIT: 100%
- G. COMMON AREAS: MINIMUM 5% OF GROSS AREA
- H. ALLOWED USES: SINGLE-FAMILY ATTACHED AND HOME OCCUPATIONS PER SECTION 608
- I. DEVELOPMENT REVIEW PER SECTION 507
- J. DESIGN: FRONT OF UNITS SHOULD FACE RIGHT OF WAY. NO GARAGES ALLOWED TO FACE PEDESTRIAN OR SIDE STREETS.
- D. Land Use Matrix.

LAND USE CATEGORI ES	CHARACTER AREAS															
	ACTIV E USE	BioMe d	ВС	Central Park	Commerci al Corridor	Dntn Gatewa y	East Evergree n	Evans Churchi II East	Evans Churchi II West	McDowe II Corridor	Rooseve	Rooseve It North	Rooseve It South	Townsen d Park	Van Buren	Warehou se
Residential U	lses															
Assisted Living Home		pc14	pc14	pc14,20	pc14,13 <del>20</del>	pc14	pc14	pc14	pc14	pc14,13 <del>2</del> 0	pc14,13 <del>2</del> 0	pc14,13 <del>2</del> 0	pc14,13 <del>2</del> 0	pc14,13 <del>2</del> 0	pc14	pc14
								***								
Group Home		pc14	pc14	pc14,132 0	pc14,13 <del>20</del>	pc14	pc14	pc14	pc14	pc14,13 <del>2</del> 0	pc14,132 0	pc14,132 0	pc14,132 0	pc14,13 <del>2</del> 0	pC,14	pc14
Live-Work	х	р	р	pc11 <del>6</del> , 15 <del>22</del>	р	р	р	р	р	р	р	np	р	р	р	р
SINGLE- FAMILY ATTACHED		NP	NP	PC27	NP	NP	PC27	PC27	PC27	PC27	PC27	PC27	PC27	PC27	PC27	PC27
Assembly Us	es			l.		l					•					
								***								
Day Care, Nursery School	Х	р	р	pc13 <del>20</del> , 15 <del>22</del>	р	р	pc13 <del>20</del> , 15 <del>22</del>	р	р	р	р	pc13 <del>20</del> , 15 <del>22</del>	pc13 <del>20</del> , 15 <del>22</del>	р	р	р
					l			***						I		
General Reta	il Sales	and Rela	ted Serv	ice Uses												
Artist Studio/Galler y	х	р	р	Pc 47, 6 <del>10</del> , 17 <del>2</del> 4	р	p*	Pc 4 <del>7</del> , 6 <del>10</del> , 17 <del>2</del> 4	p*	p*	р	Pc 4 <del>7</del> , 6 <del>10</del> , 17 <del>2</del> 4	np	Pc 4 <del>7</del> , 6 <del>10</del> , 17 <del>2</del> 4	р	р	р
				L				***								
ACCESSORY	ONLY T	O BAR/L	OUNGE	/NIGHT CL	.UB											
								***								
Brew Pub, Domestic Microbrewer	х	Up243 2	Up24 <del>3</del> 2	np	Up24 <del>32</del>	Up24 <del>32</del>	Up24 <del>32</del>	Up24 <del>32</del>	Up24 <del>32</del>	Up24 <del>32</del>	Up24 <del>32</del>	np	Up24 <del>32</del>	Up24 <del>32</del>	Up243 2	p24 <del>32</del>

\_\_\_

LAND USE CATEGORI ES								CHARAG	CTER ARI	EAS													
	ACTIV E USE	BioMe d	ВС	Central Park	Commerci al Corridor	Dntn Gatewa y	East Evergree n	Evans Churchi Il East	Evans Churchi II West	McDowe II Corridor	Rooseve	Rooseve It North	Rooseve It South	Townsen d Park	Van Buren	Warehou se							
y, <del>Domestic</del> <del>Farm</del> Winery																							
								***															
Farmers Market	х	PC26 <del>u</del>	PC26 <del>u</del>	np	PC26 <del>up</del>	PC26 <del>up</del>	PC26 <del>up</del>	PC26 <del>up</del>	PC26 <del>up</del>	PC26 <del>up</del>	PC26 <del>up</del>	np	PC26 <del>up</del>	PC26 <del>up</del>	PC26 <del>u</del> p	PC26 <del>up</del>							
								***															
Restaurant	х	р	р	np	p*	p*	pc7 <del>12</del>	p*	p*	р	p*	np	pc2 <del>5</del> *	р	р	р							
ACCESSORY	ONLY T	O REST	AURANT	BREW PI	JB	I		l .		l .	•	II.	l										
								***															
- Outdoor Cooking	х	up	Pc 47, 16 <del>23</del>	np	up	up	np	up	up	up	up	np	np	up	up	up							
- Outdoor Dining	Х	р	р	np	pc3 <del>6</del> *	p*	np	p*	p*	р	p*	np	pc2 <del>5</del> *	р	pc3 <del>5</del>	р							
								***															
Retail Sales	х	р	р	np	pc10 <del>5</del>	р	pc7 <del>12</del>	pc9 <del>14</del>	pc10 <del>5</del>	pc10 <del>5</del>	pc9 <del>14</del>	np	pc9 <del>14</del>	pc8 <del>13</del>	р	р							
Second Hand/Used Merchandise Sales	х	pC21 <del>9</del>	pC21 <del>9</del>	np	pc10 <del>5</del> , 219	pC21 <del>9</del>	pc 7 <del>12</del> , 21 <del>9</del>	pc 9 <del>14</del> , 21 <del>9</del>	pc10 <del>5</del> , 21 <del>9</del>	pc10 <del>5</del> , 21 <del>9</del>	pc 9 <del>14</del> , 21 <del>9</del>	np	pc 914, 219	pc 8 <del>13</del> , 21 <del>9</del>	pC219	pC219							
								***															
Services																							
Appliance Repair	х	pc 4 <del>7</del> , 6 <del>10</del> , 17 <del>24</del>	np	np	pc 47, 6 <del>10</del> , 17 <del>24</del>	pc 4 <del>7</del> , 6 <del>10</del> , 17 <del>2</del> 4	np	pc 4 <del>7</del> , 6 <del>10</del> , 17 <del>2</del> 4	pc 4 <del>7</del> , 6 <del>10</del> , 17 <del>2</del> 4	pc 4 <del>7</del> , 6 <del>10</del> , 17 <del>2</del> 4	pc 4 <del>7</del> , 6 <del>10</del> , 17 <del>2</del> 4	np	np	pc 47, 6 <del>10</del> , 17 <del>2</del> 4	р	р							
	1		I .		1	ı	I	***	Ī	ı	1	ı	<u>I</u>	Ī									
Transportatio	n Uses	1													1								

LAND USE CATEGORI ES	CHARACTER AREAS															
	ACTIV E USE	BioMe d	ВС	Central Park	Commerci al Corridor	Dntn Gatewa y	East Evergree n	Evans Churchi II East	Evans Churchi II West	McDowe II Corridor	Rooseve It East	Rooseve It North	Rooseve It South	Townsen d Park	Van Buren	Warehou se
- Motor Vehicle Rentals	х	up	pc12 <del>7</del>	np	up	pc12 <del>7</del>	np	sp	sp	sp	sp	np	np	sp	up	up
- Motor Vehicle Sales (new) and Leasing	х	sp	pc12 <del>7</del>	np	pc12 <del>7</del>	pc12 <del>7</del>	np	sp	sp	sp	sp	np	np	sp	pc12 <del>7</del>	pc12 <del>7</del>
- Motor Vehicle Service Station, Fuel Sales	х	np	sp	np	up19 <del>27</del>	np	np	np	np	up19 <del>27</del>	np	np	np	np	sp	np
	I		I		I		I .	***		I .	Į.	Į.	I	I		I
Accessory Us	ses and	Facilities	s													
								***								
Dependent Care Facility		up	р	up	р	р	pc <del>2</del> 14	р	р	р	р	up	pc <del>2</del> 14	р	р	р
Drive- Through		np	np	np	pc19 <del>27</del> , 20 <del>8</del>	np	np	np	np	pc19 <del>27</del> , 208	np	np	np	np	np	np
								***								
Home Occupation AS PER SECTION 608.E.3		р	р	р <del>с22</del>	p*	p*	p <del>c22</del> *	p*	p*	p*	p*	p <del>c22</del>	p*	р	р	р
Outdoor Crafting of Art		up	up	up	p* 22 <del>30</del>	up*	up	p*22 <del>30</del>	p*22 <del>30</del>	p22 <del>30</del>	p*22 <del>30</del>	up	np*	up	up	p22 <del>30</del>
	1				1			***							1	
Outdoor Entertainme nt	Х	ир	pc 47, 16, 23 <del>,</del> 31	np	up*	pc 59, 16, 23, 18 <del>26*,3</del> 1	up	pc 59, 16, 23, 18 <del>26*,3</del>	pc 5 <del>9</del> , 16, 23, 18 <del>26*,3</del> 1	up	up*	np	up*	ир	pc 47, 16, 23 <del>,</del> 31	pc 47, 16, 23 <del>, 31</del>

LAND USE CATEGORI ES		CHARACTER AREAS														
	ACTIV E USE	BioMe d	ВС	Central Park	Commerci al Corridor		East Evergree n	Evans Churchi II East	Churchi	McDowe II Corridor		Rooseve It North	Rooseve It South	Townsen d Park	Van Buren	Warehou se
Pocket Shelter (accessory to Religious Assembly only)		pc 13 <del>20</del> , 25 <del>33</del>	pc 13 <del>20</del> , 25 <del>33</del>	pc 13 <del>20</del> , 25 <del>33</del>	pc 13 <del>20</del> , 25 <del>33</del>	pc 13 <del>20</del> , 25 <del>33</del>	pc 13 <del>20</del> , 25 <del>33</del>	pc 13 <del>20</del> , 25 <del>33</del>	pc 13 <del>20</del> , 25 <del>33</del>							
								***							'	

#### 1205. Frontage STANDARDSTypes.

A. Intent: The Frontage STANDARDS AND Types IN THIS SECTION regulate the area between the property line and the front facade of a building IN ORDER TO SUPPORT AN URBAN, PEDESTRIAN AND TRANSIT-ORIENTED ENVIRONMENT Building frontages require that building entrances and seating areas face toward the street in order to meet the intent of activating the public realm.

#### B. BUILDING FAÇADE GENERAL STANDARDS.

- 1. PLANNING AND DEVELOPMENT DEPARTMENT STAFF MAY CONSIDER A FRONTAGE DESIGN ALTERNATIVE WHEN THE DESIGN MEETS THE INTENT OF PEDESTRIAN AND TRANSIT-ORIENTED FRONTAGES AND FAÇADES. APPEALS BEYOND STAFF LEVEL MAY BE FILED BY APPLICANTS TO THE DESIGN REVIEW COMMITTEE PER SECTION 1224.
- 2. BUILDING FACADES MAY INCLUDE MULTIPLE FRONTAGE TYPES ALONG THE LENGTH OF THE PROJECT.
- 3. BUILDING ENTRANCES SHALL FACE TOWARD THE STREET IN ORDER TO MEET THE INTENT OF ACTIVATING THE PUBLIC REALM.
- 4. BUILDING FACADES SHALL BE DESIGNED TO PROVIDE A SENSE OF HUMAN SCALE AT THE GROUND LEVEL BY PROVIDING A CLEAR ARCHITECTURAL DISTINCTION BETWEEN THE GROUND FLOOR AND ALL ADDITIONAL STORIES.
  - A. SIDE AND REAR BUILDING FACADES SHOULD HAVE A LEVEL OF TRIM AND FINISH COMPATIBLE WITH THE FRONT FACADE, PARTICULARLY IF THEY ARE VISIBLE FROM THE STREET.
- 5. FENCE STANDARDS FOR PROPERTIES LOCATED WITHIN AN HISTORIC PRESERVATION (HP) OVERLAY DISTRICT. FENCES OR FREESTANDING WALLS IN THE FRONT SETBACK MAY NOT EXCEED A MAXIMUM HEIGHT OF THREE FEET, AND ARE CONDITIONED UPON OBTAINING A CERTIFICATE OF APPROPRIATENESS OR NO EFFECT IN ACCORDANCE WITH SECTION 812 OF THE PHOENIX ZONING ORDINANCE. THIS HEIGHT LIMITATION EXTENDS TO A POINT THREE FEET BEYOND THE FRONT CORNER(S) OF THE PRIMARY STRUCTURE.

#### C. PROJECTIONS IN THE RIGHT-OF-WAY

March 28, 2017 Page 15 of 34

- 1. WHERE PUBLIC UTILITY EASEMENTS, WATER/SEWER LINES OR IRREGULAR LOT LINES CAUSE CONFLICTS WITH SPECIFIC FRONTAGE TYPES AND FRONTAGE SETBACK TYPES, PLANNING AND DEVELOPMENT STAFF MAY MODIFY NUMERIC SETBACK AND LANDSCAPE REQUIREMENTS UP TO 20 PERCENT AND ALLOW BUILD TO DIMENSIONS TO BE TAKEN FROM THE BACK OF THE PUBLIC UTILITY EASEMENT.
- 2. ANY PROJECTIONS INTO PUBLIC RIGHT-OF-WAY SHOULD BE PERMITTED ONLY UPON ISSUANCE OF AN ENCROACHMENT PERMIT AS ADMINISTERED BY THE CITY OF PHOENIX, AND IF APPLICABLE, APPROVAL FROM AFFECTED PUBLIC UTILITY COMPANIES.
- 3. A MINIMUM 16-FOOT HEIGHT CLEARANCE SHOULD BE PROVIDED FROM PUBLIC WATER/SEWER LINES, UNLESS SHADE IS RETRACTABLE OR AN ENCROACHMENT PERMIT IS SECURED FROM THE CITY OF PHOENIX.

# DB. FRONTAGE TYPE: Active Front Yard.

\*\*\*

2. Single-family residential units. No vehicle parking or maneuvering shall be permitted within the Active Front Yard with the exception of a driveway no greater than 16 feet in width to provide access to the rear of the property.

. \*\*\*

23. A permanent hardscaped or landscaped area shall be provided in accordance with the following standards:

\*\*\*

- 34. Fences. Maximum height 40 inches.
  - For properties located within an Historic Preservation (HP) Overlay District, fences or freestanding walls in the front yard, meaning the space between the structure and the street right-of-way line, may not exceed a maximum height of three feet, and are conditioned upon obtaining a Certificate of Appropriateness or No Effect in accordance with Section 812 of the Phoenix Zoning Ordinance. This height limitation extends to a point three feet beyond the front corner(s) of the primary structure.
- 45. A minimum of one primary entrance shall be provided along each frontage that directly connects to the street, unless a corner entrance is provided.
- 56. The area between the property line and main facade of the building which is not improved with permanent hardscape shall be landscaped in accordance with Section 1207.E, Landscaping Standards.

**EC. FRONTAGE TYPE:** Dooryard.

March 28, 2017 Page 16 of 34

Fences. Maximum height six feet.

For properties located within an Historic Preservation (HP) Overlay District, fences or freestanding walls in the front yard, meaning the space between the structure and the street right-of-way line, may not exceed a maximum height of three feet, and are conditioned upon obtaining a Certificate of Appropriateness or No Effect in accordance with Section 812 of the Phoenix Zoning Ordinance. This height limitation extends to a point three feet beyond the front corner(s) of the primary structure.

\*\*\*

# FD. FRONTAGE TYPE: Stoop/Door Well.

3. **Fences.** Maximum height 40 inches.

For properties located within an Historic Preservation (HP) Overlay District, fences or freestanding walls in the front yard, meaning the space between the structure and the street right-of-way line, may not exceed a maximum height of three feet, and are conditioned upon obtaining a Certificate of Appropriateness or No Effect in accordance with Section 812 of the Phoenix Zoning Ordinance. This height limitation extends to a point three feet beyond the front corner(s) of the primary structure.

\*\*\*

#### GE. FRONTAGE TYPE: Storefront Standards.

1. **Definition:** A Storefront means the area between the property line and main facade of the building when the building is located within 10 feet of the property line and which includes a ground floor elevation with a high percentage of transparent windows to create visual interest from the adjacent public sidewalk. THIS A Storefront FRONTAGE is traditionally used for retail, LIVE/WORK, AND OTHER NON-RESIDENTIAL ACTIVE USES frontage and MAY typically includes a cantilevered canopy or awning.

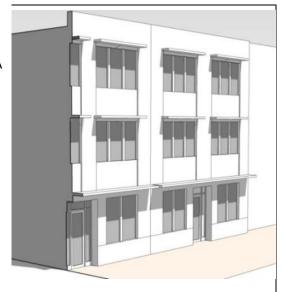
\*\*\*

H. FRONTAGE TYPE: COMMON ENTRY. THIS FRONTAGE TYPE IS
APPROPRIATE WHEN AN ENTRANCE ON THE GROUND FLOOR IS REQUIRED
AS THE MAIN ACCESS TO UPPER FLOOR RESIDENTIAL AND COMMERCIAL
UNITS. THIS TYPE SHOULD BE USED IN CONJUNCTION WITH OTHER
FRONTAGE TYPES TO ACHIEVE THE MINIMUM REQUIREMENT FOR ACTIVE
USES ON THE GROUND FLOOR.

#### **REQUIREMENTS**

March 28, 2017 Page 17 of 34

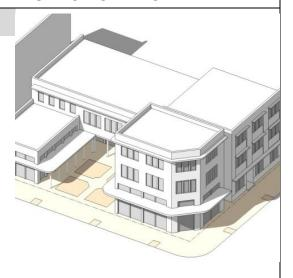
- A COLLECTIVE ENTRY TO A MULTI-TENANT LOBBY IS REQUIRED AT THE PRIMARY BUILDING ENTRANCE FACING THE STREET.
  - A. ENTRY SHOULD BE DESIGNED TO PROVIDE A CLEAR ARCHITECTURAL DISTINCTION FROM THE REST OF THE DEVELOPMENT.
- ENTRY GRADE: UP TO 60-INCH MAXIMUM FROM SIDEWALK GRADE.
- 3. IF THE FRONTAGE INCLUDES A STOOP ENTRANCE:
  - A. STOOP MINIMUM DIMENSION: 6-FEET
  - B. MINIMUM AREA: 36 SQUARE FEET
- 4. STOOPS AND RELATED STRUCTURES MAY PROJECT INTO *FRONTAGE* SETBACKS NO MORE THAN 10 FEET.



FRONTAGE TYPE: FORECOURT. THE FORECOURT FRONTAGE TYPE IS APPROPRIATE FOR EITHER RESIDENTIAL OR COMMERCIAL DEVELOPMENT. THE FORECOURT MAY BE USED AS AN ENTRY COURT AND SHARED GARDEN SPACE FOR RESIDENTIAL USES, OR AS ADDITIONAL SHOPPING OR RESTAURANT SEATING AREAS FACING THE STREET.

#### **REQUIREMENTS**

- FORECOURTS ARE ALLOWED TO SETBACK FROM MAXIMUM SETBACK STANDARDS IN ALL CHARACTER AREAS.
- FORECOURT AREAS SHOULD BE A MINIMUM OF 500 SQUARE FEET WITH A MINIMUM DIMENSION OF 20-FEET PARALLEL TO THE STREET.
- A MAXIMUM HEIGHT OF 40-INCH OPEN VIEW FENCE PERMITTED AT OUTDOOR SEATING AREAS AND AT BUILDING SETBACK LINES.
- 4. VEHICULAR PARKING, LOADING AND MANEUVERING WITHIN THE FORECOURT ARE NOT PERMITTED.
- A MINIMUM OF 50 PERCENT OF FORECOURT AREA SHALL BE SHADED, OF WHICH 50 PERCENT OF THE SHADE SHOULD BE PROVIDED BY TREES OR TRELLISED VINES.
- RIGHT-OF-WAY SHADE REQUIREMENTS AS PER SECTION 1207.E.



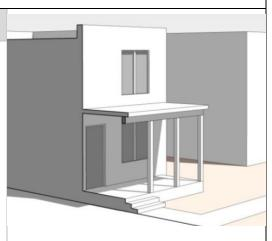
#### **ACTIVATION AND GLAZING**

March 28, 2017 Page 18 of 34

- 7. NON-RESIDENTIAL FORECOURTS: FORECOURT GROUND FLOOR SHOULD BE LINED WITH ACTIVE USES. 75 PERCENT MINIMUM GLAZING REQUIREMENT FOR FRONTAGES WITHIN THE FORECOURT.
- 8. GLAZING AT STREET FRONTAGE: MINIMUM OF 75 PERCENT OF THE STOREFRONT AREA ALONG A PRIMARY STREET GROUND FLOOR FRONTAGE AND 50 PERCENT ON SECONDARY STREET GROUND FLOOR FRONTAGE.
- J. FRONTAGE TYPE: PORCH. THIS FRONTAGE TYPE INCLUDES A COVERED STRUCTURE ENCLOSING AN OUTDOOR AREA DEEP ENOUGH TO ENSURE USABILITY. THE PORCH PROVIDES A TRANSITION BETWEEN PUBLIC AND PRIVATE SPACE, AND CREATES OPPORTUNITY FOR INTERACTION BETWEEN NEIGHBORS.

#### **REQUIREMENTS**

- 1. ENTRY GRADE: MAXIMUM OF FIVE FEET ABOVE ADJACENT GRADE
- A PORCH IS REQUIRED AT THE PRIMARY BUILDING ENTRY.
- 3. A PRIMARY BUILDING ENTRANCE PER UNIT IS REQUIRED WHEN FRONTING A STREET.
- 4. MINIMUM DEPTH: 6-FEET
- 5. MINIMUM WIDTH: 50 PERCENT OF THE FACADE.
- 6. PORCHES AND RELATED STRUCTURES MAY PROJECT INTO FRONTAGE SETBACK NO MORE THAN 10 FEET.



\*\*\*

KG. Side Street Standards.

\*\*\*

# 1206 Parking and Loading Standards and Guidelines.

- A. **Applicability.** The following standards shall apply to all property within the Downtown Area unless modified by the Character Area.
- B. **DRIVEWAY STANDARDS.** DRIVEWAY WIDTH: MAXIMUM 24 FEET.

#### CB. Parking AND LOADING Standards

1. VEHICLE PParking shall be provided in accordance with the following standards: with the exception that no parking is required for nonresidential uses in the Business Core and Warehouse Character Areas.

- 2. No parking shall be allowed between the front of the building and sidewalk.
  - A. **SINGLE-FAMILY RESIDENTIAL UNITS.** NO VEHICLE PARKING OR MANEUVERING SHALL BE PERMITTED WITHIN THE FRONT

March 28, 2017 Page 19 of 34

# YARD WITH THE EXCEPTION OF A DRIVEWAY NO GREATER THAN 16 FEET IN WIDTH.

\*\*\*

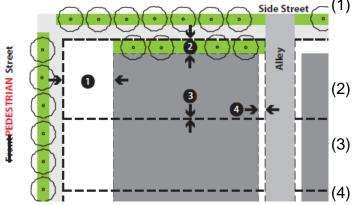
DC. **Loading Standards.** On-site loading bays shall be a minimum of ten feet in width and 30 feet in length and be used for the standing, loading and unloading of vehicles.

\*\*\*

- D. Driveway Standards. Driveway width: maximum 24 feet.
- E. Parking and Loading Guidelines.
  - 34. Parking and loading placement.

Off-street parking and loading should be provided in accordance with the following standards:

Parking and loading should only be allowed in the shaded area as shown in the diagram below, unless subterranean.



FRONT SETBACK FROM STREET RIGHT-OF-WAY: MINIMUM 30 FEET OR BEHIND BUILDING (WHICHEVER IS LESS RESTRICTIVE)

- ) SIDE LANDSCAPE SETBACK FROM STREET
  - RIGHT-OF-WAY: TEN FEET
  - INTERIOR SIDE YARD SETBACK: ZERO FEET
- REAR SETBACK: ZERO FEET

Key code for surface parking diagram: (1) front setback from street right-of-way: 30 feet or behind building (whichever is less restrictive), (2) side landscape setback from street right-of-way: ten feet, (3) interior side yard setback: zero feet, and (4) rear setback: zero feet.

#### 42. Parking and loading access.

 a. Pedestrian Streets should not have Pparking ANDer loading access if SHOULD BE PROVIDED AS FOLLOWS: an alley or Side Street access is available.

March 28, 2017 Page 20 of 34

PARKING AND LOADING ACCESS TABLE										
CONDITIONS	PRIMARY ACCESS	SECONDARY ACCESS								
COMPATIBLE ALLEY AND COMPATIBLE SIDE STREET(S)	ALLEY	SIDE								
COMPATIBLE ALLEY AND PEDESTRIAN STREET	ALLEY ONLY	PER SECTION 1224								
COMPATIBLE SIDE STREET AND PEDESTRIAN STREET	SIDE ONLY	PER SECTION 1224								
2+ COMPATIBLE SIDE STREETS AND PEDESTRIAN STREET	SIDE	SIDE OR PER SECTION 1224								
PEDESTRIAN STREET ONLY	SHARED ACCESS OR ONE PEDESTRIAN STREET.	PER SECTION 1224								

\*\*\*

b. Driveways.

\*\*

Access may be from one of the Pedestrian Streets for projects with multiple Pedestrian Streets and no Side Street.

\*\*\*

(5) Site vehicular access should be provided according to the following table:

Conditions	Primary Access	Secondary Access
Compatible Alley and Compatible Side(s)	Alley	Side
Compatible Alley and Front Street	Alley Only	None
Compatible Side and Front Street	Side Only	None
2+ Compatible Side Streets and Front Street	Side	Side
Front Street Only	Shared Access or Refer to Section 1206.E.2.b.3	

\*\*\*

53. **Subterranean parking guideline.** Subterranean parking may extend to a height of five feet above finished grade; provided, that the garage perimeter wall either aligns with the face of the building, or becomes part of a stoop or dooryard frontage.

#### 1207 General Standards and Guidelines.

\*\*\*

E. Shade Standards. All buildings over 5,000 square feet shall provide the following:

March 28, 2017 Page 21 of 34

- 1. ALL BUILDINGS OVER 5,000 SQUARE FEET SHALL PROVIDE THE FOLLOWING: A minimum of 75 percent of public sidewalks shall be shaded.
  - (A) A MINIMUM OF 75 PERCENT OF PUBLIC SIDEWALKS SHALL BE SHADED.
- 2. A minimum of 50 percent of all accessible public and private open space areas shall be shaded, of which 50 percent of the shade shall be provided by trees or trellised vines.
  - (B) A MINIMUM OF 50 PERCENT OF ALL ACCESSIBLE PUBLIC AND PRIVATE OPEN SPACE AREAS SHALL BE SHADED, OF WHICH 50 PERCENT OF THE SHADE SHALL BE PROVIDED BY TREES OR TRELLISED VINES.
- 3. Shade calculations shall be based on the summer solstice at 12:00 p.m.
  - (C) SHADE CALCULATIONS SHALL BE BASED ON THE SUMMER SOLSTICE AT 12:00 P.M.
- 4. Shade cast from a building shall count towards shade calculations.
  - (D) SHADE CAST FROM A BUILDING SHALL COUNT TOWARDS SHADE CALCULATIONS.
- 2. BUILDING ADDITIONS OF MORE THAN 500 SQUARE FEET SHALL BE REQUIRED TO MEET THE SHADING REQUIREMENTS.

\*\*\*

#### 1208 Biomed.

\*\*\*

	Streetscape Standards Matrix											
Street Section	Minimum Building Setback	Maximum Building Setback	Building Frontage	Allowed Frontage Types	Minimum Sidewalk Width	Minimum Streetscape Zone Width						
			***									
4th Street Garfield St. to Fillmore St.	5'	10'	Minimum 75%	SD, S, GA, FC	6'	8'						
5th Street Garfield St. to Fillmore St.	0'	5'	Minimum 75%	S, GA, FC	10'	10'						

March 28, 2017 Page 22 of 34

6th Street Garfield St. to Fillmore St.	<b>5</b>	10'	Minimum 75%	SD, S, GA, FC	10'	10'
--	----------	-----	----------------	------------------	-----	-----

\*\*\*

(AFY) Active Front Yard, (SD) Stoop/Door Well, (DY) Dooryard, (S) Storefront, (GA) Gallery/Arcade,  $\frac{\text{(SY)}}{\text{Side Yard}}$ , (CE) COMMON ENTRY, (FC) FORECOURT, (PO) PORCH, (ALL) All Frontage Types

#### 1209 Business Core.

	Streetscape Standards Matrix												
Street Section	Minimum Building Setback	Maximum Building Setback	Building Frontage	Allowed Frontage Types	Minimum Sidewalk Width	Minimum Streetscape Zone Width							
			***										
Taylor Street 1st St. to 3rd St.	5'	5'	Minimum 75%	S, GA, <del>SY</del>	8'	6'							
Polk Street Central Ave. to 2nd St.	0'	5'	Minimum 75%	S, GA, <del>SY</del>	8'	6'							
			***										
Adams Street 87th Ave. to 7th Ave.	0'	5'	Minimum 75%	ALL	5'	8 <del>10</del> '							
Adams Street 7th Ave. to 3rd Ave.	0'	5'	Minimum 75%	S, GA, CE	8'	6'							
Adams Street 3rd Ave. to 2nd St.	0'	5'	Minimum 75%	S, GA, CE	10'	6'							
Washington Street 8th Ave. to 2nd St.	0'	5'	Minimum 75%	S, GA, CE	10'	6							

<sup>\*</sup>ALTERNATIVE FRONTAGE TYPE MAY BE SELECTED AS PER SECTION 1205.B.

Staff Report: Z-TA-10-13 March 28, 2017 Page 23 of 34

Washington Street 2nd St. to 7th St.	0'	5	Minimum 75%	S, GA, CE	8'	6'
Jefferson Street 8th Ave. to 3rd Ave.	0'	5'	Minimum 75%	S, GA, CE	8'	6'
Jefferson Street 3rd Ave. to 5th St.	0'	5	Minimum 75%	S, GA, CE	10'	6'
Jefferson Street 5th St. to 7th St.	0'	5	Minimum 75%	S, GA, CE	8'	6'
Madison Street 8th Ave. to 7th Ave.	0'	5'	Minimum 75%	S, GA, CE	8'	6'
Madison Street 5th Ave. to 1st St.	0'	5'	Minimum 75%	S, GA, CE	8'	6'
Jackson Street 7th Ave. to 5th Ave.	0'	5'	Minimum 75%	S, GA, CE	8'	6'
Jackson Street 4th Ave. to 1st Ave.	0'	5'	Minimum 75%	S, GA, CE	8'	6'
Jackson Street 1st St. to 4th St.	0'	5'	Minimum 75%	S, GA, CE	10'	6'
			***			
3rd Avenue Fillmore St. to Van Buren St.	5'	10'	Minimum 75%	SD, DY, S, GA, FC, PO	8'	6'

March 28, 2017 Page 24 of 34

\*\*\*

8th Avenue Adams St. to Madison St.	5'	10'	Minimum 75%	S, GA, <del>SY</del>	8'	6'
			***			
3rd Avenue Fillmore St. to Van Buren St.	5'	10'	Minimum 75%	SD, DY, S, GA, FC, PO	8'	6'
			***			
5th Street Van Buren St. to Jefferson St.	5'	10'	Minimum 50%	S, GA, <del>SY</del>	8'	6'

(AFY) Active Front Yard, (SD) Stoop/Door Well, (DY) Dooryard, (S) Storefront, (GA) Gallery/Arcade, (SY) Side Yard, (CE) COMMON ENTRY, (FC) FORECOURT, (PO) PORCH, (ALL) All Frontage Types

#### 1210 Central Park.

\*\*\*

**Streetscape Standards Matrix** 

Street Section	Minimum Building Setback	Maximum Building Setback	Building Frontage	Allowed Frontage Types	Minimum Sidewalk Width	Minimum Streetscape Zone Width
Tonto Street Alley west of 1st St. to 4th St.	5'	25'	Minimum 50%	AFY, SD, DY, PO <del>SY</del>	5'	7'
Hadley Street Alley west of 1st St. to 1st St.	5'	25'	Minimum 50%	AFY, SD, DY, PO	5'	7'
Hadley Street	15'	25'	Minimum 50%	AFY, SD, DY, PO	5'	7'

<sup>(1)</sup> Per plans approved by Street Transportation Department.

<sup>\*</sup>ALTERNATIVE FRONTAGE TYPE MAY BE SELECTED AS PER SECTION 1205.B.

March 28, 2017 Page 25 of 34

1st St. to 2nd St.						
Hadley Street 2nd St. to 4th St.	5'	25'	Minimum 50%	AFY, SD, DY, S, CE, PO	5'	7'
1st Street South of Grant St. to north of Buckeye Rd.	15'	25'	Minimum 50%	AFY, SD, DY, S, PO	5'	7'
2nd Street South of Grant St. to north of Buckeye Rd.	15'	25'	Minimum 50%	AFY, SD, DY, PO	5'	7'
3rd Street South of Grant St. to north of Hadley St.	15'	25'	Minimum 50%	AFY, SD, DY, PO	5'	15'
4th Street South of Grant St. to Hadley St.	15'	25'	Minimum 50%	AFY, SD, DY, PO	5'	None Required*

AFY) Active Front Yard, (SD) Stoop/Door Well, (DY) Dooryard, (S) Storefront, (GA) Gallery/Arcade, (SY) Side Yard, (CE) COMMON ENTRY, (FC) FORECOURT, (PO) PORCH, (ALL) All Frontage Types

#### 1211 Commercial Corridors.

**Streetscape Standards Matrix** 

Street Section	Minimum Building Setback	Maximum Building Setback	Building Frontage	Allowed Frontage Types	Minimum Sidewalk Width	Minimum Streetscape Zone Width	
7th Avenue Corridor							

<sup>\*</sup>Seven-foot front yard landscape required for developments with a net area greater than 20,000 square feet

<sup>\*\*</sup>ALTERNATIVE FRONTAGE TYPE MAY BE SELECTED AS PER SECTION 1205.B.

Staff Report: Z-TA-10-13 March 28, 2017 Page 26 of 34

\*\*\*

	***							
Roosevelt Street Alley east of 7th Ave. to alley west of 7th Ave.	5	10'	Minimum 50%	AFY, SD, DY, S, <del>SY</del>	5'	6' or greater if established		
McKinley Street Alley east of 7th Ave. to alley west of 7th Ave.	5	10'	Minimum 50%	AFY, SD, DY, S, <del>SY</del>	5'	5' west of 7th Ave. 9' east of 7th Ave.		
Pierce Street 7th Ave. to alley west of 7th Ave.	5	10'	Minimum 50%	AFY, SD, DY, S, <del>SY</del>	5'	5'		
Fillmore Street Alley east of 7th Ave. to alley west of 7th Ave.	5'	10'	Minimum 50%	AFY, SD, DY, S, <del>SY</del>	5'	7' or greater if established		
		Central A	venue Sout	h Corridor		•		
L			***					

Grant Street 2nd Ave. to 2nd St.	5'	10'	Minimum 50%	SD, DY, S, SY	5'	10'
Sherman Street 2nd Ave. to 1st Ave. crossover	Ğ	10'	Minimum 50%	SD, DY, S, <del>SY</del>	5'	6'
Hadley Street 1st Ave. to alley east	5'	10'	Minimum 50%	SD, DY, S, <del>SY</del>	5'	7'

March 28, 2017 Page 27 of 34

to Buckeye

of Central Ave.								
Tonto Street 1st Ave. to alley east of Central Ave.	5'	10'	Minimum 50%	SD, DY, S, SY	5'	7'		
***								
4th Street	10'	20'	Minimum 50%	AFY, SD,	5'	5'		

Rd.

(AFY) Active Front Yard, (SD) Stoop/Door Well, (DY) Dooryard, (S) Storefront, (GA) Gallery/Arcade, (SY) Side Yard, (CE) COMMON ENTRY, (FC) FORECOURT, (PO) PORCH, (ALL) All Frontage Types

# 1212 Downtown Gateway.

Street Section	Minimum Building Setback	Maximum Building Setback	Building Frontage	Allowed Frontage Types	Minimum Sidewalk Width	Minimum Streetscape Zone Width
			***			
McDowell Road 1st Ave. to Alvarado Rd.	0'	5'	Minimum 75%	SD, GA, S	8'	8'
			***			
1st Avenue Alley north of Almeria Rd. to McDowell Rd.	5'	20'	N/A	SD, <del>SY</del>	8'	8'
1st Avenue Roosevelt St. to McKinley St.	0'	5'	Minimum 75%	SD, GA, S ALL	8'	8'

<sup>\*</sup>Seven-foot front yard landscape required for developments with a net area greater than 20,000 square feet.

<sup>\*\*</sup>ALTERNATIVE FRONTAGE TYPE MAY BE SELECTED AS PER SECTION 1205.B.

March 28, 2017 Page 28 of 34

1st Avenue	0'	5'		SD, GA, S	8'	8'
McKinley			75%	ALL		
St. to						
Fillmore St.						

\*\*\*

 $\hbox{(AFY) Active Front Yard, (SD) Stoop/Door Well, (DY) Dooryard, (S) Storefront, (GA) Gallery/Arcade, \\ \hbox{$\frac{\text{SY}}{\text{Side Yard}}$, (CE) COMMON ENTRY, (FC) FORECOURT, (PO) PORCH, (ALL) All Frontage Types }$ 

### 1213 East Evergreen.

\*\*\*

	Building Standards Matrix								
Street Section	Minimum Building Setback	Maximum Building Setback	Building Frontage	Allowed Frontage Types	Minimum Sidewalk Width	Minimum Streetscape Zone Width			
Lynwood Street West of 7th St. to 4th St.	15'	25'	Minimum 50%	AFY, PO	5'	5' North 4' South			
Willetta Street West of 7th St. to east of 3rd St.	15'	25'	Minimum 50%	AFY, PO	5'	14'			
5th Street South of McDowell Rd. to I-10 Freeway	5'	15'	Minimum 50%	AFY, PO, DY, <del>SY</del>	5'	14'			

(AFY) Active Front Yard, (SD) Stoop/Door Well, (DY) Dooryard, (S) Storefront, (GA) Gallery/Arcade, (SY) Side Yard, (CE) COMMON ENTRY, (FC) FORECOURT, (PO) PORCH, (ALL) All Frontage Types

#### 1214 Evans Churchill East.

\*\*\*

**Streetscape Standards Matrix** 

Street Section	Minimum Building Setback	Maximum Building Setback	Building Frontage	Allowed Frontage Types	Minimum Sidewalk Width	Minimum Streetscape Zone Width
-------------------	--------------------------------	--------------------------------	----------------------	------------------------------	------------------------------	--------------------------------------

<sup>\*</sup>ALTERNATIVE FRONTAGE TYPE MAY BE SELECTED AS PER SECTION 1205.B.

<sup>\*</sup>ALTERNATIVE FRONTAGE TYPE MAY BE SELECTED AS PER SECTION 1205.B.

March 28, 2017 Page 29 of 34

Moreland Street 3rd St. to 7th St.	10'	20'	Minimum 75%	AFY, SD, DY, PO, FC	5'	15'
Portland Street 3rd St. to 7th St.	10'	20'	Minimum 75%	AFY, SD, DY, PO, FC	5'	15'

\*\*\*

(AFY) Active Front Yard, (SD) Stoop/Door Well, (DY) Dooryard, (S) Storefront, (GA) Gallery/Arcade, (SY) Side Yard, (CE) COMMON ENTRY, (FC) FORECOURT, (PO) PORCH, (ALL) All Frontage Types

#### 1215 Evans Churchill West.

\*\*\*

**Streetscape Standards Matrix** 

Street Section	Minimum Building Setback	Maximum Building Setback	Building Frontage	Allowed Frontage Types	Minimum Sidewalk Width	Minimum Streetscape Zone Width
Moreland Street 1st St. to 3rd St.	5'	15'	Minimum 50%	SD, DY, S, GA, <del>SY</del>	5'	15'
Portland Street Alley east of Central Ave. to 3rd St.	5'	15'	Minimum 50%	SD, DY, S, GA, <del>SY</del>	5'	15'

Garfield Street Alley east of Central Ave. to 4th St.	5'	15'	Minimum 50%	SD, DY, S, GA, <del>SY</del>	5'	15'
McKinley Street Alley east of Central	5'	15'	Minimum 50%	SD, DY, S, GA, <del>SY</del>	5'	15'

<sup>\*</sup>ALTERNATIVE FRONTAGE TYPE MAY BE SELECTED AS PER SECTION 1205.B.

March 28, 2017 Page 30 of 34

Ave. to 4th St.						
Pierce Street Alley east of Central Ave. to 2nd St. and 3rd St. to 4th St.	Ŋ	15'	Minimum 50%	SD, DY, S, GA, <del>SY</del>	5	10'
Fillmore Street Alley east of Central Ave. to 5th St.	5'	15'	Minimum 50%	DY, S, GA, <del>SY</del>	8'	6'
Fillmore Street 1st St. to 2nd St.	5'	15'	Minimum 50%	DY, S, GA, SY	5'	10'
Fillmore Street 2nd St. to 3rd St.	5	15'	Minimum 50%	DY, S, GA, <del>SY</del>	5' North 8' South	5' North 7' South
Fillmore Street 3rd St. to 5th St.	5	15'	Minimum 50%	DY, S, GA, <del>SY</del>	8' North 5' South	7' North 10' South

\*\*\*

(AFY) Active Front Yard, (SD) Stoop/Door Well, (DY) Dooryard, (S) Storefront, (GA) Gallery/Arcade,  $\frac{(SY)}{Side\ Yard}$ , (CE) COMMON ENTRY, (FC) FORECOURT, (PO) PORCH, (ALL) All Frontage Types

#### 1216 McDowell Corridor.

\*\*\*

**Streetscape Standards Matrix** 

Street Section	Minimum Building Setback	Maximum Building Setback	Building Frontage	Allowed Frontage Types	Minimum Sidewalk Width	Minimum Streetscape Zone Width
-------------------	--------------------------------	--------------------------------	----------------------	------------------------------	------------------------------	--------------------------------------

<sup>(1)</sup> Per plans approved by Street Transportation Department.

<sup>\*</sup>ALTERNATIVE FRONTAGE TYPE MAY BE SELECTED AS PER SECTION 1205.B.

March 28, 2017 Page 31 of 34

\*\*\*

Lynwood Street   St. to west of 7th St.   St. to west of 7th S	Lynwood Street East of 7th Ave. (north side only)	15'	20'	Minimum 50%	AFY, SD, DY, PO	5'	10'
5th Avenue Alley north of McDowell Rd. to alley south of McDowell Rd.     5'     15'     Minimum 50%     SD, S, SY     5'     11'       3rd Avenue Alley north of McDowell Rd.     5'     15'     Minimum 75%     SD, S, SY     5'     As Established       Alley north of McDowell Rd. to alley south of McDowell Rd.     The Street McDowell Rd.     5'     15'     Minimum 50%     SD, S, SY     5'     15'       Sth Street McDowell Rd. to Lynwood     5'     15'     Minimum 50%     SD, S, SY     5'     15'	Street 5th St. to west of 7th	15'	20'	75%		5'	10'
Avenue Alley north of McDowell Rd. to alley south of McDowell Rd.  3rd Avenue Alley north of McDowell Rd. to alley south of McDowell Rd. to alley south of McDowell Rd. to alley south of McDowell Rd.  5'  15'  Minimum 75%  SD, S, SY  5'  As Established  ***   5th Street McDowell Rd.  ***   5th Street McDowell Rd. to Lynwood	,			***			
Avenue Alley north of McDowell Rd. to alley south of McDowell Rd.  ***  Sth Street McDowell Rd. to Lynwood  Established  Figure 175%  Minimum SD, S, SY S' 15' 15'  Minimum 50%	Avenue Alley north of McDowell Rd. to alley south of McDowell	5'	15'			5'	11'
5th Street 5' 15' Minimum SD, S, SY 5' 15' 15' Rd. to Lynwood	Avenue Alley north of McDowell Rd. to alley south of McDowell	5'	15'	75%	SD, S, <del>SY</del>	5'	
McDowell Rd. to Lynwood	***						
***	McDowell Rd. to Lynwood	5'	15'	50%	SD, S, <del>SY</del>	5'	15'

(AFY) Active Front Yard, (SD) Stoop/Door Well, (DY) Dooryard, (S) Storefront, (GA) Gallery/Arcade, (SY) Side Yard, (CE) COMMON ENTRY, (FC) FORECOURT, (PO) PORCH, (ALL) All Frontage Types

<sup>\*</sup>Five-foot street side landscape setback required for developments greater than 20,000 square feet net area.

<sup>\*</sup>ALTERNATIVE FRONTAGE TYPE MAY BE SELECTED AS PER SECTION 1205.B.

Staff Report: Z-TA-10-13 March 28, 2017

Page 32 of 34

# 1217 Roosevelt East.

Building Standards								
Street Section	Minimum Building Setback	Maximum Building Setback	Building Frontage	Allowed Frontage Types	Minimum Sidewalk Width	Minimum Streetscape Zone Width		
			***					
McKinley Street 3rd Ave. to alley west of 1st Ave.	0'	10'	Minimum 50%	SD, DY, <del>SY</del>	5'	10'		
Fillmore Street 3rd Ave. to alley west of 1st Ave.	0'	10'	Minimum 50%	SD, DY, <del>SY</del>	5'	10' North Side 6' South Side		
	***							
2nd Avenue Roosevelt St. to McKinley St.	20'	20'	Minimum 50%	AFY, SD, DY, S, PO, FC	10' <sup>(1)</sup>			
2nd Avenue McKinley St. to Fillmore St.	10'	20'	Minimum 75%	AFY, SD, S, PO, FC	10' <sup>(1)</sup>			
3rd Avenue Latham St. to Roosevelt St.	0'	10'	Minimum 50%	SD, DY, S, <del>SY</del>	6'	As Established		
3rd Avenue Roosevelt St. to McKinley St.	20'	20'	Minimum 50%	AFY, SD, S, PO, FC	6'	14'		

March 28, 2017 Page 33 of 34

3rd Avenue McKinley St. to Fillmore St.	10' 20'	Minimum 50%	AFY, SD, S, PO, FC	6'	14'
---	---------	----------------	-----------------------	----	-----

(AFY) Active Front Yard, (SD) Stoop/Door Well, (DY) Dooryard, (S) Storefront, (GA) Gallery/Arcade, (SY) Side Yard, (CE) COMMON ENTRY, (FC) FORECOURT, (PO) PORCH, (ALL) All Frontage Types

#### 1218 Roosevelt North.

\*\*\*

(AFY) Active Front Yard, (SD) Stoop/Door Well, (DY) Dooryard, (S) Storefront, (GA) Gallery/Arcade,  $\frac{\text{(SY)}}{\text{Side Yard}}$ , (CE) COMMON ENTRY, (FC) FORECOURT, (PO) PORCH, (ALL) All Frontage Types

#### 1219 Roosevelt South.

Streetscape Standards Matrix							
Street Section	Minimum Building Setback	Maximum Building Setback	Building Frontage	Allowed Frontage Types	Minimum Sidewalk Width	Minimum Streetscape Zone Width	
		<u>,                                      </u>	***			<del>,</del>	
6th Avenue Roosevelt St. to Fillmore St.	20'	25'	Minimum 50%	AFY, SD, DY, PO, FC, S	5'	6'	
5th Avenue Roosevelt St. to Fillmore St.	20'	25'	Minimum 50%	AFY, SD, DY, PO, FC, S	5'	14'	
4th Avenue Roosevelt St. to Fillmore St.	20'	25'	Minimum 50%	AFY, SD, DY, PO, FC, S	5'	15'	
3rd Avenue Roosevelt St. to Fillmore St.	20'	25'	Minimum 50%	AFY, SD, DY, PO, FC, S	5'	15'	

<sup>(1)</sup> Per plans approved by the Street Transportation Department

<sup>\*</sup>ALTERNATIVE FRONTAGE TYPE MAY BE SELECTED AS PER SECTION 1205.B.

<sup>\*</sup>ALTERNATIVE FRONTAGE TYPE MAY BE SELECTED AS PER SECTION 1205.B.

March 28, 2017 Page 34 of 34

(AFY) Active Front Yard, (SD) Stoop/Door Well, (DY) Dooryard, (S) Storefront, (GA) Gallery/Arcade, (SY) Side Yard, (CE) COMMON ENTRY, (FC) FORECOURT, (PO) PORCH, (ALL) All Frontage Types

\*ALTERNATIVE FRONTAGE TYPE MAY BE SELECTED AS PER SECTION 1205.B.

#### 1220 Townsend Park.

\*\*\*

(AFY) Active Front Yard, (SD) Stoop/Door Well, (DY) Dooryard, (S) Storefront, (GA) Gallery/Arcade, (SY) Side Yard, (CE) COMMON ENTRY, (FC) FORECOURT, (PO) PORCH, (ALL) All Frontage Types

\*Five-foot street side landscape required for developments with a net area greater than 20,000 square feet

\*\*ALTERNATIVE FRONTAGE TYPE MAY BE SELECTED AS PER SECTION 1205.B.

#### 1221 Van Buren.

\*\*\*

(AFY) Active Front Yard, (SD) Stoop/Door Well, (DY) Dooryard, (S) Storefront, (GA) Gallery/Arcade, (SY) Side Yard, (CE) COMMON ENTRY, (FC) FORECOURT, (PO) PORCH, (ALL) All Frontage Types

\*ALTERNATIVE FRONTAGE TYPE MAY BE SELECTED AS PER SECTION 1205.B.

#### 1222 Warehouse.

\*\*\*

(AFY) Active Front Yard, (SD) Stoop/Door Well, (DY) Dooryard, (S) Storefront, (GA) Gallery/Arcade, (SY) Side Yard, (CE) COMMON ENTRY, (FC) FORECOURT, (PO) PORCH, (ALL) All Frontage Types

\*ALTERNATIVE FRONTAGE TYPE MAY BE SELECTED AS PER SECTION 1205.B.

\*\*\*

For ADA accommodations, call the Planning and Development Department, Tamra Ingersoll at Voice/602-534-6648 or City TTY Relay 7-1-1.