

Staff Report Zoning Ordinance Text Amendment Z-TA-10-23-7 February 2, 2024

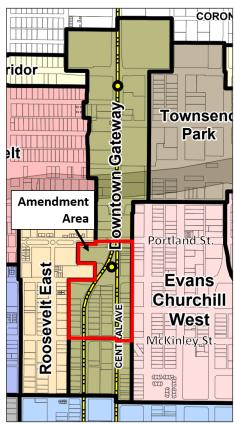
<u>Application No. Z-TA-10-23-7</u>: Amend Section 1212.B (Downtown Gateway, Development Standards) of the Phoenix Zoning Ordinance to allow for a height bonus up to 30 percent within the Downtown Gateway Character Area between McKinley Street and Portland Street.

<u>Staff Recommendation</u>: Staff recommends approval of Z-TA-10-23-7 as shown in the recommended text in Exhibit A.

Background

This request is to amend the Downtown Gateway Character Area standards in the Downtown Code to allow a height bonus up to 30 percent between McKinley Street and Portland Street. The Downtown Gateway Character Area is intended to be a high-density, vibrant corridor with a mix of residential and commercial development designed for transit riders. Restaurants with outdoor dining, and commercial and retail uses should be placed along the street to invite pedestrian exploration. Streetscape improvements throughout the area should be encouraged to make light rail accessible and vibrant.

The area affected by the proposed text amendment is generally bounded by Portland Street to the north, McKinley Street to the south, the alley between Central Avenue and 1st Street to the east, and the alley between 1st Avenue and 2nd Avenue to the west. The area generally contains a mix of land uses, including mid-rise to high-rise multifamily residential buildings, retail uses, offices, vacant land, and surface parking. The light rail runs through the area along Central



Downtown Code Character Areas Map, Source: Planning and Development Department

February 2, 2024

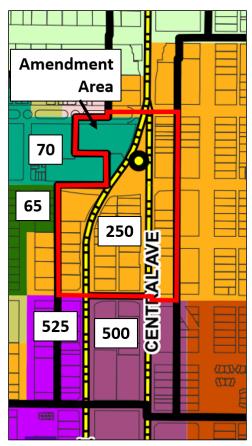
Page 2

Avenue and 1st Avenue with a station between Roosevelt Street and Portland Street.

The regulating maps of the Downtown Code permit a maximum height of 250 feet for most of the amendment area and a maximum height of 70 feet for a portion in the northwest corner of the area. The permitted density is 218 dwelling units per acre for most of the area and no maximum for a portion of the area. Density may be increased by up to 50 percent with sustainability bonus points. The character area permits 100 percent lot coverage. Currently, the character area does not permit an increase in height using sustainability bonus points. The proposed text amendment would not change the height regulating map, shown below, but would permit a 30 percent increase in height using sustainability bonus points between Portland Street and McKinley Street.



Aerial Map, Source: Planning and Development Department



Downtown Code Permitted Heights Map, Source: Planning and Development Department

February 2, 2024

Page 3

The applicant's proposed development is located at the northeast corner of Central Avenue and Garfield Street in the Downtown Gateway Character Area of the Downtown Code. The conceptual site plan, attached as an exhibit, shows a 30-story, 325-foot tall, mixed-use building with 273 multifamily residential units and approximately 8,000 square feet of ground floor commercial space. The applicant proposes to use sustainability bonus points to increase the allowed density from 218 to 297 dwelling units per acre, reduce the parking from 281 spaces to 142 spaces, and increase the allowed height from 250 feet to 325 feet. The proposed density and parking may be achieved through a sustainability



Aerial Map, Source: Planning and Development Department

bonus. This text amendment is proposed to facilitate the 30 percent increase in height through a sustainability bonus.

The sustainability bonus system is an element of the Downtown Code designed to provide projects that exhibit environmentally friendly design and performance elements with additional entitlements. The sustainability bonus system is defined in Section 1223 of the Zoning Ordinance with credits defined for each sustainability feature and a method to translate credits into modifications to the allowed height, density, lot coverage, or parking of a project. This system is only applicable to projects that are located in Character Areas that allow such bonuses.

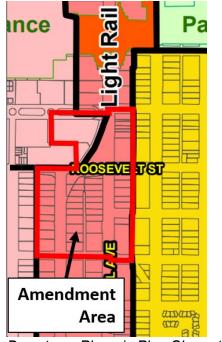
Background: Urban Form Project and the Downtown Code

The Downtown Urban Form Project was initiated in 2006. The Downtown Phoenix Plan is a product of the Downtown Phoenix Urban Form Project and was prepared to provide direction for implementation of the community vision for an active, pedestrian-oriented and sustainable Downtown. The Downtown Phoenix Plan was adopted by City Council in 2008 and served as a precursor to the Downtown Code, adopted in 2010, which is now Chapter 12 of the Phoenix Zoning Ordinance.

February 2, 2024

Page 4

The area affected by the proposed text amendment is mostly within the Light Rail Corridor Character Area in the Downtown Phoenix Plan while a portion in the northwest corner is within the Roosevelt Character Area. The Light Rail Corridor Character Area was renamed to Downtown Gateway when the Downtown Code was adopted, and the boundaries were adjusted to include the entire area affected by the proposed text amendment. The Downtown Phoenix Plan states that the Light Rail Corridor will be a high-density corridor that is a vibrant mix of residential and commercial development catering to a pedestrian and transit-oriented population (pg. 3-12).



Downtown Phoenix Plan Character Area Map, Source: Planning and Development Department

The Downtown Phoenix Plan lists two policies related to height in the Light Rail Corridor Character Area.

- Policy 3-5: Develop urban design standards that will encourage high density development that maximizes commercial and residential activity around transit stations.
- Policy 3-7: Develop height transition and design standards that encourage new development while enhancing the livability of established neighborhoods.

Staff Analysis

The request does not increase the height allowed in the Downtown Gateway Character Area by right, rather it creates the opportunity for projects to achieve more height by providing community benefits through sustainability bonus points. In the majority of the amendment area, height could be increased from the base 250 feet of height to a maximum of 325 feet of height with bonus points. In the portion of the amendment area that allows 70 feet in height, the maximum height achievable through bonus points is 91 feet. The proposal to increase the allowable height by a sustainability bonus provision is consistent with the Downtown Phoenix Plan policies, provides for a public benefit, and is sensitive to the surrounding area.

The request is consistent with Policy 3-5, as it creates a standard that encourages high density development directly adjacent to the Central Avenue / Roosevelt Avenue light

February 2, 2024

Page 5

rail station. This will create more commercial and residential opportunities around the transit station.

The request is consistent with Policy 3-7, as it creates a height transition along the Central Avenue corridor. The allowed heights immediately south of the amended area are 500 and 525 feet and north of the amended area is 250 feet. Allowing developments within the amended area to achieve 325 feet of height through sustainability bonus points provides for an appropriate transition in height along the corridor.

Conclusion

Staff recommends approval of Z-TA-10-23-7 to amend the Downtown Gateway Character Area text shown in Exhibit A of the staff report. The proposal to allow additional height through sustainability bonus points in the area defined in the text is appropriate, given the immediate proximity to transit and the transition to greater heights directly to the south, and offers community benefits through a sustainability bonus in exchange for the option for additional height.

Writer

Anthony Grande February 2, 2024

Team Leader

Racelle Escolar

Exhibits

Exhibit A: Proposed Language

Exhibit B: Applicant Narrative, Site Plan, and Elevations (5 pages)

Exhibit A

Z-TA-10-23-7: Height Bonus in Downtown Gateway Character Area

Proposed Language:

Amend Section 1212.B (Downtown Gateway, Development Standards) of the Phoenix Zoning Ordinance to allow for a height bonus up to 30 percent within the Downtown Gateway Character Area between McKinley Street and Portland Street as follows:

- B. Development Standards.
 - 1. Maximum height.
 - a. Main building: governed by the height map, Section 1202.C.
 - (1) Height bonus: None-, EXCEPT NORTH OF MCKINLEY STREET AND SOUTH OF PORTLAND STREET: 30% MAXIMUM

* * *



Rezoning Narrative

Client: Mainstreet Capital Arch Project #: 5333.00

Project: 901 N Central **Date:** August 1st, 2023

Zoning District: DTC Downtown Gateway

Arts and Culture Small Business Overlay

Height (1202.C): 250' allowed, 320' proposed – need 28% increase (no bonus allowed)

Density (1202.D): 218 units/acre allowed, 297 units acre proposed - need 36.5% increase (40%

increase bonus allowed)

Lot Coverage: 100% allowed Setbacks: Side: 0' min

Rear: 0' min

Front: Per Streetscape Standards (Below)

Parking (1206) 1 space per dwelling unit min/ 2 spaces per dwelling unit max, 273 min required (10%

of required parking can be compact), 344* Provided (204 Standard + 133 Compact + 7 ADA – Min. 245 standard stalls required). 1 space per 1,000 sf non res min/ 4 spaces per 1,000 sf non res max, 8 min req'd, 8 provided Loading: 1 bay (10' wide x 30' long)

for residential over 160,000sf

Loading: not required for commercial under 40,000 sf

*Seeking a 50% parking reduction (1212.B.5) to meet parking requirements for standard

stalls.

Streetscape Standards (1212.D)

Garfield to Alley Min Building setback: 0'

Max Building Setback: 5'

Building Frontage: Min 50%
Allowed Frontage: All
Min Sidewalk Width: 8'*
Min Streetscape Zone Width: 8'*

*Currently the existing buildings and property along Garfield do not allow for these widths, we

are proposing extending the curb line out in order to meet these requirements

Central: Min Building setback: 0'

Max Building Setback: 5'

Building Frontage: Min 75%

Allowed Frontage: Stoop/Door Well (SD), Storefront (S), Gallery/Arcade (GA)

Min Sidewalk Width: 8'**
Min Streetscape Zone Width: 8'**

**Currently the existing buildings and property along Central do not allow for these widths.

Variance will be required per development pre-application comments.

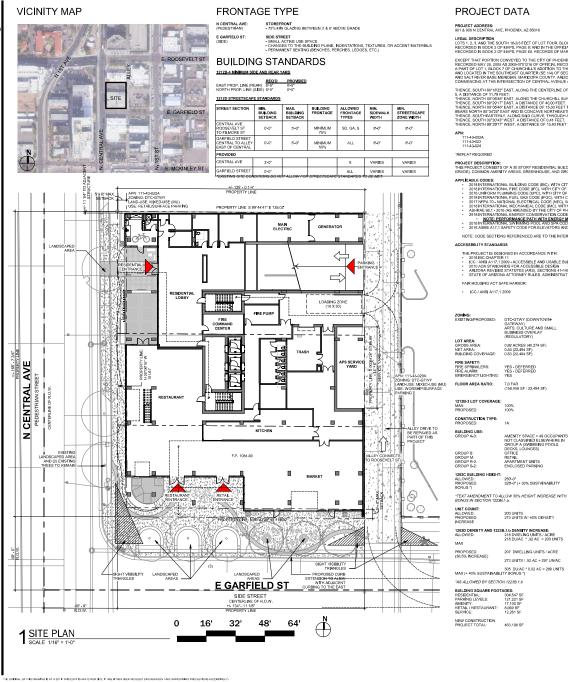


Sustainability Bonus (1223)

Height Increase: 30% Increase Max (325'-0" Max)

Pts Density Increase: 218 DU/AC Allowed, 297 DU/AC Proposed (36.5% increase) (40% Sustainability Bonus Matrix)

Bonus Points Total: 105



PROJECT DATA

PROJECT ADDRESS: 901 & 906 N CENTRAL AVE, PHOENIX, AZ 85016

LEGAL DESCRIPTION

LOTS 1.2, A MAD THE SOUTH 16-28 FEET OF LOT FOUR, BLOCK 7, CHURCHILL ADDITION TO THE CITY OF PHOENIX, RECORDED N BOOK 2 OF BAMPS, PAGE 8, MID IN THE OFFICIAL PLAT OF THE RESURVEY OF CHURCHILL'S ADDITION, RECORDED N BOOK 2 OF BAMPS, PAGE 80, RECORDED NO BOOK 2 OF BAMPS PAGE 90, RECORDED NO BAMPS PAGE

EXCEPT THAT PORTION CONVEYED TO THE CITY OF PHORINX. A MUNICIPAL CORPORATION, BY WARRANTY DEED RECORDED MAY 28, 20% AS 285-50712H OF SPIFLOK RECORDS, DESCRIBED AS POLLOWS. NO SECOND MAY SELVED AS A SECOND FOR SELVED AS A SECOND FOR SELVED AS A SECOND FOR SELVED AS FOLLOWS. AND LOCATED IN THE SOUTHEAST COLUMENTED 514 MAY SECOND S TOWNSHIP IN NORTH, RANGE 2183T OF THE GILL. AND SALT FRUER BASE MERITAM LIMBIODA COUNTY ARDONA, MORE PARTICULARLY DESCRIBED AS FOLLOWS COMMENCING AT THE INTERSECTION OF CONTRAK LYNDEL MAY ON BURRENT STREET STORME IN HANDIOLIS.

THENCE SOUTH SET 122" EAST, ALONG THE CENTERLINE OF VAN BUREN STREET AND THE SOUTH LINE OF SAID SECTION THENCE, SOUTH LINE OF SAID SECTION THENCE, LINCH TO YOU'VE EAST, ALONG THE CHAIRDLE, SUMMED YOU'VE THENCE, SOUTH SETTY FAST, A DISTANCE, OF 40,00 FEST. THENCE, SOUTH SETTY FAST, A DISTANCE, OF 40,00 FEST. THENCE, SOUTH SETTY FAST, A DISTANCE, OF 40,00 FEST. THENCE, BOWTH SHE'VE FAST, A DISTANCE, OF 40,00 FEST TO A, POINT OF CUSP OF A CURVE WHOSE 16,00 FOOT RADIUS THENCE, SOUTH-SHE'RENY, A LONG SEN QUIVE, THENCE ADDITIONATERY, A LONG SEN QUIVE, THE SEN QUIVE A CENTRAL AND LE OF \$25.55 FEST. THENCE, SOUTH-SHE'RENY, A LONG SEN QUIVE, THENCE ADDITIONATERY, A LONG SEN QUIVE, THE SEN QUIVE ADDITIONATE OF 23.55 FEST. THENCE, SOUTH SETTY WEST, A DISTANCE OF 52.55 FEST.

'REPLAT REQUIRED

PROJECT DESCRIPTION:
THIS PROJECT CONSISTS OF A 30 STORY RESIDENTIAL BUILDING WITH INTEGRATED STRUCTURED PARKING (ABOVE GRADE). COMMERCIAL SPACE.
GRADE). COMMERCIAL SPACE.

APPEARLE CORD AND ASSESS CHESTRICATE, AND RECORD FUND COMMERCIAL SPACE.

2018 INTERNATIONAL BILLIANS COSE BIG. WITH CITY OF PROBLEM AMPLIANTS PROC.

2018 UNIFORM PROBLEMS COSE BIG. WITH CITY OF PROBLEM AMPLIANTS PROC.

2018 UNIFORM PROBLEMS COSE BIG. WITH CITY OF PROBLEM AMPLIANTS PROC.

2018 UNIFORM PROBLEMS COSE BIG. WITH CITY OF PROBLEM AMPLIANTS PROBLEMS PR

NOTE: CODE SECTIONS REFERENCED ARE TO THE INTERNATIONAL BUILDING CODE (IBC) U.O.N.

DTC-GTWY (DOWNTOWN-GATEWAY) GATEWAY) ARTS, CULTURE AND SMALL BUSINESS OVERLAY (REGULATORY)

0.92 ACRES (40,274 SF) 0.53 (22,494 SF) 0.53 (22,494 SF)

7.0 FAR (156,956 SF / 22,494 SF)

RETAIL APARTMENT UNITS

250'-0" 329'-0" (+ 30% SUSTAINABILITY

200 UNITS 273 UNITS W/ 46% DENSITY

297 DWELLING UNITS / ACRE 273 LINES / 92 AC = 297 LIN/AC

463,198 SF

YES - DEFERRED YES - DEFERRED YES

THE PROJECT IS DESIGNED IN ACCORDANCE WITH2018 BILL CHAPTER 11 - ACCESSIBLE AND USARJE SULDINGS AND FACILITIES
2010 AND STANDARDES FOR ACCESSIBLE ORSISM
2010 AND STANDARDES FOR ACCESSIBLE ORSISM
ARROWA REVISED STATUTES (ARS), SECTIONS 41-4402 THROUGH 41-4402, 12
STATE OF ARROWA ATTORNEY BILLS, ADMINISTRATIVE RULES RICH—2401 THROUGH RICH-2404

FAIR HOUSING ACT SAFE HARROR:

• ICC / ANSI A117,1 2009

PARKING DATA

TOTAL PARKING REQUIRED: 281 MIN / 578 MAX (RES + NON-RES) 1206C-1 a REQUIRED RESIDENTIAL 1 PER UNIT MIN / 2 PER UNIT

TOTAL MIN. REQUIRED TOTAL MAX. REQUIRED

1206C.1.b REQUIRED NON-RESIDENTIAL 1 PER 1,000 SF MIN 4 PER 1,000 SF MAX TOTAL MIN. REQUIRED TOTAL MAX. REQUIRED

1206D LOADING SPACES (10'x30') 1206.D.1 REQUIRED COMMERCIAL <40,000 SF RESIDENTIAL >160,000 SF NOT REQUIRED

TOTAL PARKING PROVIDED 344
PERSUING 50% REQUIRED PARKING REDUCTION

PROPOSED REQ'D: PARKING W/ 50% REDUCTION 142 STALLS

RESIDENTIAL: STANDARD (8'-8" X 18") COMPACT (8'-0"X18") (10% OF REQ'D 702B.2.c COMPACT PARKING) ACCESSIBLE (2% OF TOTAL)

COMMERCIAL: 8
ON STREET (AT PROPERTY LINE) 3
ON STREET (ADJACENT PROPERTY) 1 5 1PER SECTION 702 E 9 a

PROVIDED:

* 50% REDUCTION PURSUED THROUGH SECTION 1212.8.5 PARKING BONUS REDUCTION

APPLIED CODES:
PHX ZONING ORDINANCE SECTION 702.B.2, SECTION 1208,
8 SECTION 1212.B
1207.0 BICYCLE PARKING:
REQUIRED RESIDENTIAL: 50 SPACES MAX.

50 SPACES MAX. (# UNITS X 0.25 SPACES / UNIT) 1 SPACE (1 PER 40 PARKING STALLS) 51 SPACES REQUIRED COMMERCIAL: TOTAL REQUIRED:

82 SPACES - RESIDENTIAL (ON GRADE, IN BUILDING)

PROJECT TEAM

OWNER
MAINSTREET CAPITAL
2101 WEST COMMERCIAL BOULEVARD, SUITE 1200
FORT LAUDERDALE, FLORIDA 33309
TSIR SSEOJAH
CONTACT: RYAN SADOWY
BUNIL RYAN-SADOWY
BUNIL RYAN-SADOWY GREVSERVICESCONSULTING.COM

ARCHITECT SHEPLEY BULFINCH 3443 NORTH CENTRAL AVE, S. ROTUNDA PHOENIX, AZ 85012 T: 602.507.4414 CONTACT: TOM CHINNOCK EMAIL: TCHINNOCK@SHEPLEYBULFINCH.COM

LOT SALES: Y___ N_X_

GEN. SITE PLAN NOTES

GEN. SITE PLAN NO LES

- THE PROJECT IS LOCATED IN THE CITY OF PINESW WATER
SERVICES AREA AND HAS BEEN DESIGNATED AS HAVING AN

- SERVICE AREA AND HAS BEEN DESIGNATED AS HAVING AN

- SERVICES AREA AND HAS BEEN DESIGNATED AS HAVING AN

- PROJECT OF THE PINESW BEEN DESIGNATED AS HAVING AN

- CONTINUE THE PINESW BEEN DESIGNATED AND PINEST TO

- COCCUPANCY. THE PINESW BEEN DESIGNED THE PINESW BEEN DESIGNATED AND PINESW BEEN DESIGNATION.

- REQUEST A DESIGN REVIEW BEEN DESIGNATION OF THE PINESW BEEN DESIGNATION.

- REQUEST A DESIGN REVIEW BEEN DESIGNATION OF THE PINESW BEEN DESIGNATION.

- REQUEST A DESIGN REVIEW BEEN DESIGNATION OF THE PINESW BEEN DESIGNATION.

- REQUEST A DESIGN REVIEW BEEN DESIGNATION OF THE PINESW BEEN DESIGNATION.

- REQUEST A DESIGNATION OF THE PINESW BEEN DESIGNATION OF THE PINESW BEEN DESIGNATION.

- THE PINESW BEEN DESIGNATION OF THE PINESW BEEN DESIGNATION.

- THE ANAPORE SIGNATION OF THE PINESW BEEN DESIGNATION OF THE PINESW BEEN DESIGNATION.

- THE PINESW BEEN DESIGNATION OF THE PINESW BEEN DESIGNATION.

- THE PINESW BEEN DESIGNATION OF THE PINESW BEEN DESIGNATION.

- THE BENTIANY SEWER COLLECTION SYSTEMS WITHIN THE PINESW THE PINESW BEEN DESIGNATION.

- THE PINESW BESTIAN OF THE BUILDING SHETTY BE OF THE PINESW BEEN BENTIANDED THE PINESW BENTIANDE

UTILITIES

WATER CITY OF PHOENIX
SEWER CITY OF PHOENIX
GAS SOUTHWEST GAS
ELECTRICITY AREONA PUBLIC SERVICE CO.
TELEPHONE VERIZON
CABLE COX COMMUNICATIONS
POLICE CITY OF PHOENIX

SHEPLEY

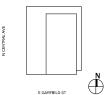
Mainstreet

3443 North Central Ave, South Rotunda Phoenix, AZ 85012 T:802.430.3223 | F:800.934.9691 shepteybulfinch.com

MAINSTREET CAPITAL 200 E. BROWARD BLVD. SUITE 1100 FORT LAUDERDALE, FLORIDA 33301

BULFINCH

KEY PLAN



Central and Garfield

E GARFIELD ST

901 N CENTAL AVE, PHOENIX, AZ 85004

SITE PLAN

RZ001

2/1/2023 REZONING/SPECIAL PERMIT

CITY OF PHOENIX

AUG 29 2023

Planning & Development Department

QS: Q11-28

LPRN:

SCMJ:

KIVA: 22-2983 FACT: 2206704

PAPP: 2301046 SDEV: 2200386

