COLTER STREET Pedestrian and Bicycle Improvements Project (15th Avenue to 20th Street)



SPANISH Language Line

To listen in Spanish Dial: 602-534-1000 Enter: Meeting Number 57271, then # **Escuchar en Español** Marque: 602-534-1000 Luego el Número de Reunión 57271, y luego apriete el #.









PROJECT Team

Joe Brown, PE

Rubben Lolly, PE

Transportation Director

Deputy Street

Street Transportation Director

Eric Froberg, PE

City Engineer

Ashley Couch, PE

Engineering Manager

Jeff Herzhaft

Project Manager

Traffic Engineering Supervisor

Rod Penniman, PE

Bruce Littleton, PE

Olsson, Inc. Project Manager



MEETING Welcome



Eric Froberg, PE City of Phoenix City Engineer



MEETING Agenda

PROJECT OVERVIEW

PROJECT GOALS

 (\mathcal{O})

PROJECT LIMITS

PROJECT IMPROVEMENTS

PROJECT SCHEDULE



PROJECT Overview

• Planning / Concept Design was started in 2020 **O Public Outreach Efforts** Public Meeting No. 1 - October 2020 Public Meeting No. 2 - April 2021 • Planning / Concept Design was completed in 2021 • Final Design process was started in Spring 2023 • Design is currently 30% complete • Project Website: www.phoenix.gov/streets/colterstreetpedbike



PROJECT Goals

- Improve Safety, Comfort, and Connectivity for Bicycles and Pedestrians
- Address Americans with Disability Act (ADA) compliance Issues by:
 - Improving existing curb ramps, and driveways
 - Constructing new sidewalk to fill in the sidewalk gaps to provide a continuous sidewalk system
- Enhance traffic function and safety for pedestrian and bicyclist by incorporating:
 - Mini-traffic circles
 - Shared Lane Markings also known as (Sharrows)
 - High-Intensity Activated Crosswalk (HAWK) signals
- Minimize the impact to the public right of way by using the city right of way to construct improvements



PROJECT LIMITS **15th Avenue to 20th Street**

Section Legend

SECTION 1 - 15th Avenue to 7th Avenue

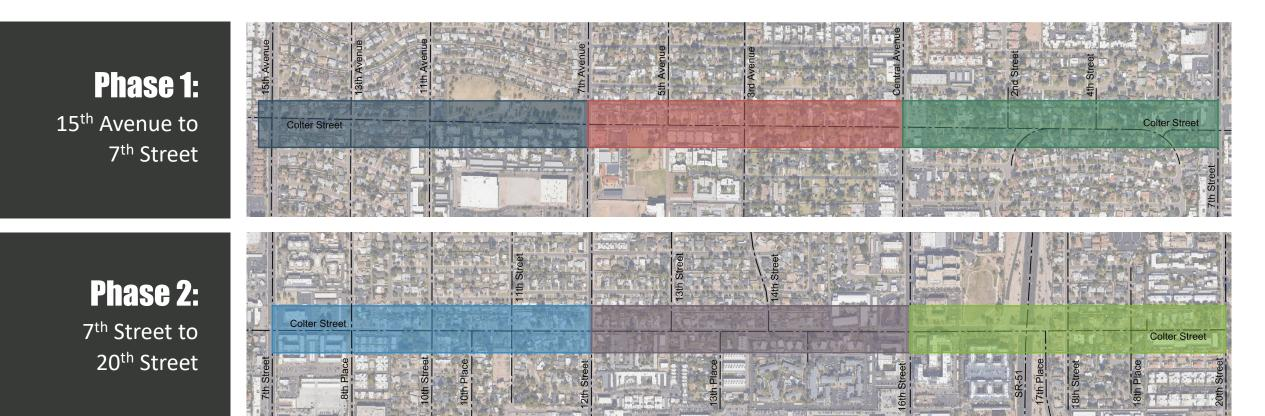
SECTION 2 - 7th Avenue to Central Avenue

SECTION 3 - Central Avenue to 7th Street

SECTION 4 - 7th Street to 12th Street

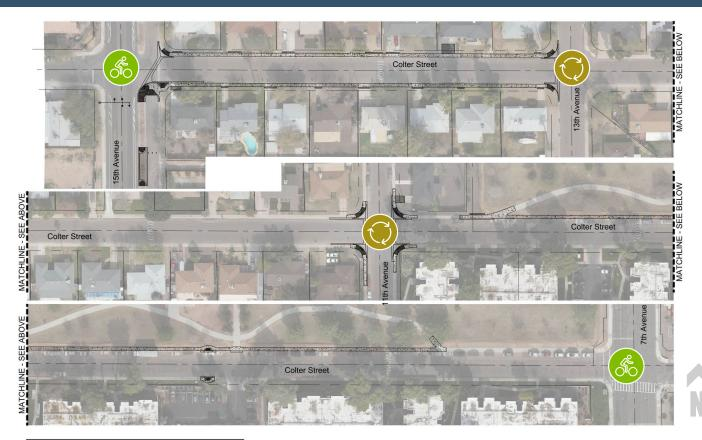
SECTION 5 - 12th Street to 16th Street

SECTION 6 - 16th Street to 20th Street





SECTION 1 **15th Avenue to 7th Avenue** OVERVIEW



Summary of Improvements

- Bike HAWK at 15th Avenue
- Close the Frontage Road at 15th Avenue
- Open the frontage road median south of Colter Street
- Concrete sidewalk on both sides of Colter St, from 15th Avenue to 13th Ave
- Improve curb ramps and driveways to meet Americans with Disability Act (ADA) requirements
- Mini Traffic Circles at the intersections of Colter Street and 13th Avenue and Colter Street and 11th Avenue
- Shared lane markings (Sharrows)
- Bike HAWK is currently under construction at 7th Avenue

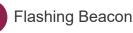




Traffic Calming Mini Circle









Traffic Signal Modifications

Typical Sharrows & HAWK Signal

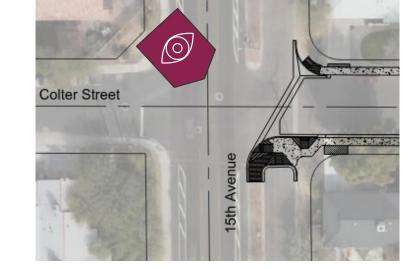




HAWK Signal at Central Avenue & Colter Street



SECTION 1 15th Avenue to 7th Avenue BEFORE & AFTER





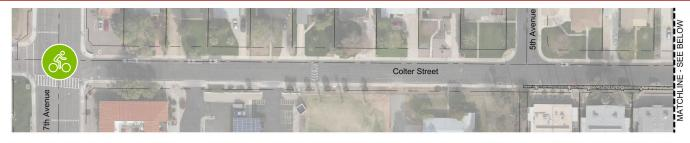
FRONTAGE ROAD MODIFICATIONS







SECTION 2 **7th Avenue to Central Avenue** OVERVIEW







Summary of Improvements

- Mini traffic circle at 3rd Avenue
- 3rd Avenue to Central Avenue
 - 20-foot asphalt roadway width
 - 2-foot concrete ribbon (flush) curb with a textural treatment on both sides of Colter Street
 - Concrete sidewalk on the south side of Colter Street
 - Improve curb ramps and driveways to meet Americans with Disability Act (ADA) requirements
- Shared lane markings (Sharrows)





Traffic Calming Mini Circle









Traffic Signal Modifications

SECTION 2 7th Avenue to Central Avenue BEFORE & AFTER



Before

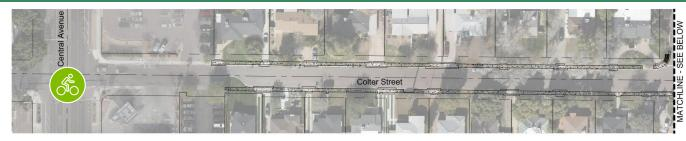
3RD AVENUE TO CENTRAL AVENUE CORRIDOR







SECTION 3 **Central Avenue to 7th Street** OVERVIEW







Summary of Improvements

- Upgrade the existing HAWK signal to a Bike HAWK at Central Avenue
 - Add bike cross walks
 - Bike signals
- Concrete sidewalk at both sides of Colter Street
- Improve curb ramps and driveways to meet Americans with Disability Act (ADA) requirements
- Shared lane markings (Sharrows)
- Toucan Signal at 7th Street





Traffic Calming Mini Circle







Traffic S

Typical Toucan Signal

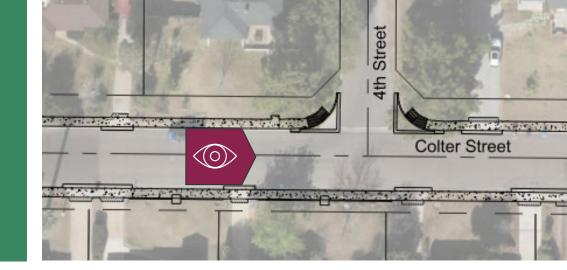
University Boulevard and Stone Avenue Looking South | Tucson, AZ







SECTION 3 Central Avenue to 7th Street BEFORE & AFTER



CENTRAL AVENUE TO 7TH STREET CORRIDOR







SECTION 4 7th Street to 12th Street **OVERVIEW**





Summary of Improvements

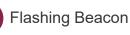
- Mini traffic circle at 8th Place and 10th Street
- Concrete sidewalk at both sides of Colter Street, from 9th Street to 12th Street
- Improve curb ramps and driveways to meet Americans with Disability Act (ADA) requirements
- Shared lane markings (Sharrows)













SECTION 4 7th Street to 12th Street BEFORE & AFTER









SECTION 5 **12th Street to 16th Street** OVERVIEW





Summary of Improvements

- Flashing Circular Beacons at 12th St
- Shared lane markings (Sharrows), from 12th Street to 14th Street
- On-street bike lanes, 14th Street to 16th Street
- Concrete sidewalk on the south side from 13th St to 16th St
- Improve curb ramps and driveways to meet ADA requirements
- Modify traffic signal at 16th Street to meet current City standards and ADA requirements
 - Add pedestrian signals with push buttons
 - Improve curb ramps for accessibility to the pedestrian signals





Traffic Calming Mini Circle



Toucan Signal



Flashing Beacon

SECTION 5 12th Street to 16th Street BEFORE & AFTER



Before


FLASHING BEACON AT 12TH STREET







SECTION 6 **16th Street to 20th Street** OVERVIEW







Traffic Calming Mini Circle



Toucan Signal



Flashing Beacon



Traffic Signal Modifications

Summary of Improvements

- 12-foot shared use path on the north side of Colter Street, from 16th Street to SR 51
- 10-foot shared use path on the north side of SR 51 Bridge
- 10-foot shared use path on the east side of 17th Place, Colter Street to Medlock Drive
- Improve curb ramps and driveways to meet ADA requirements
- Mini Traffic Circle at 18th Place
- Shared lane markings (Sharrows), 18th Place ending west of 20th Street
- Concrete sidewalk on the north side of Colter Street, 18th Place ending west of 20th Street

SECTION 6 **16th Street to 20th Street** BEFORE & AFTER





SR-51 BRIDGE CROSSING







SECTION 6 16th Street to 20th Street BEFORE & AFTER





10-FOOT PATH ON EAST SIDE OF 17TH PLACE







FINAL Schedule

ONEXT Public Meeting: Spring 2024 • Design Completion: Anticipated **Summer 2024 O 15th Avenue to 7th Street Construction Procurement: Anticipated Fall 2024 Construction: Anticipated Spring 2025 o 7th Street to 20th Street Construction** (To be determined)









STREET TRANSPORTATION DEPARTMENT